

#### City of Lemon Grove City Council Regular Meeting Agenda

Tuesday, May 1, 2018, 6:00 p.m.

Lemon Grove Community Center 3146 School Lane, Lemon Grove, CA

The City Council also sits as the Lemon Grove Housing Authority, Lemon Grove Sanitation District Board, Lemon Grove Roadway Lighting District Board, and Lemon Grove Successor Agency

Call to Order

Pledge of Allegiance

Changes to the Agenda

Presentations:

Lemon Grove History Minute #18

Lemon Grove Home Grown 40 Year Business Recognition Series Honoring Sharon Jones, The Grove Grinder

Recognition of Mount Miguel High School CIF (California Interscholastic Federation) Boys and Girls State Basketball Champions

Homeowners and Disabled Veterans Exemptions – Ernest J. Dronenburg, Jr., San Diego Assessor/Recorder/County Clerk

Mental Health Awareness - Linda Ketterer, National Alliance on Mental Illness

#### **Public Comment**

(Note: In accordance with State Law, the general public may bring forward an item not scheduled on the agenda; however, the City Council may not take any action at this meeting. If appropriate, the item will be referred to staff or placed on a future agenda.)

#### Consent Calendar

(Note: The items listed on the Consent Calendar will be enacted in one motion unless removed from the Consent Calendar by Council, staff, or the public.)

A. Waive Full Text Reading of All Ordinances on the Agenda

Reference: James P. Lough, City Attorney

Recommendation: Waive the full text reading of all ordinances included in

this agenda; ordinances shall be introduced and

adopted by title only.

B. City of Lemon Grove Payment Demands

Reference: Al Burrell, Interim Finance Director

Recommendation: Ratify Demands

C. Approval of Meeting Minutes February 6, 2018 Regular Meeting February 20, 2018 Regular Meeting April 17, 2018 Regular Meeting

Reference: Kay Vinson, Interim City Clerk Recommendation: Approve Minutes

D. City Sponsorship Policy Update

Reference: Mike James, Assistant City Manager / Public Works Director Recommendation: Adopt Resolution updating the sponsorship policy, levels and benefits for the City.

E. Approve an Agreement with Michael Baker International to Provide Consulting Engineering Services for the 2018-2019 Sewer CIP Project.

Reference: Mike James, Assistant City Manager/Public Works Director Recommendation: Adopt Resolution awarding an agreement with Michael Baker International to provide consulting engineering services for the 2018-2019 Sewer CIP Project.

F. Award Construction Contract for the CIP Concrete Repair and Replacement (Contract No. 2018-02)

Reference: Mike James, Assistant City Manager / Public Works Director Recommendation: Adopt Resolution awarding a contract for the construction of the CIP Concrete Repair and Replacement (Contract No. 2018-02).

2. Public Hearing to Consider a Request for a Time Extension of the Expiration Date of Tentative Map TM0-000-0061 located at 6800 Mallard Street.

Reference: Mike Viglione, Assistant Planner

Recommendation: Conduct the public hearing and consider adopting Resolution approving a time extension for TM0-000-0061.

3. Approval of the Downtown Specific Plan (General Plan Amendment GPA-180-0001) Authorizing a Comprehensive Amendment to the Downtown Village Specific Plan and Expansion of the Specific Plan Area (219 total acres)

Reference: David De Vries, Development Services Director

Michael Viglione, Assistant Planner

Recommendation: Conduct the second reading, by title only, and consider adopting Ordinance No. 449.

- Review of the Fiscal Year 2018-2019 Proposed Sewer Service Charge
   Reference: Mike James, Assistant City Manager / Public Works Director
   Recommendation: Provide direction to staff regarding the proposed Fiscal
   Year 2018-2019 sewer service charge.
- 5. Acceptance of the Pavement Management Program Report

Reference: Mike James, Assistant City Manager / Public Works Director Recommendation: Consider adopting a Resolution accepting the pavement management program report.

City Council Oral Comments & Reports on Meetings Attended at City Expense (GC 53232.3 (d) 53232.3 (d) States that members of a legislative body shall provide brief reports on meetings attended at the expense of the local agency at the next regular meeting of the legislative body.)

City Manager and Department Director Reports (Non-Action Items)

#### Closed Session:

Conference with Legal Counsel – Anticipated Litigation Significant exposure to litigation pursuant to paragraph (2) or (3) of subdivision (d) of Section 54956.9 (One Case)

#### Adjournment

In compliance with the Americans with Disabilities Act (ADA), the City of Lemon Grove will provide special accommodations for persons who require assistance to access, attend and/or participate in meetings of the City Council. If you require such assistance, please contact the City Clerk at (619) 825-3800 or email kvinson@lemongrove.ca.gov. A full agenda packet is available for public review at City Hall.

#### AFFIDAVIT OF NOTIFICATION AND POSTING

STATE OF CALIFORNIA )
COUNTY OF SAN DIEGO) SS
CITY OF LEMON GROVE)

A. Kay Vinson, being first duly sworn, depose and state: That I am the duly appointed and qualified Interim City Clerk of the City of Lemon Grove and that a copy of the above Notice of Special Meeting of the City Council of the City of Lemon Grove, California, was delivered and/or notice by email not less than 24 hours before the hour of 5:30 p.m. on April 26, 2018, to the members of the governing agency, and caused the above Notice to be posted on the City's www.lemongrove.ca.gov and at Lemon Grove City Hall 323 Main Street Lemon Grove, CA 91945.

A. Kay Vinson, Interim City Clerk

# LEMON GROVE CITY COUNCIL AGENDA ITEM SUMMARY

Item No.1.ADept.City Attorney				
Item Title: Waive Full Text Reading of All Ordina	nces on the Agenda.			
Staff Contact: James P. Lough, City Attorney				
Recommendation:				
Waive the full text reading of all ordinances in introduced and adopted by title only.	ncluded in this agenda. Ordinances shall be			
Fiscal Impact:				
None.				
Environmental Review:				
Not subject to review	☐ Negative Declaration			
☐ Categorical Exemption, Section ☐ Mitigated Negative Declaration				
Public Information:				
	☐ Notice to property owners within 300 ft.			
☐ Notice published in local newspaper ☐ Neighborhood meeting				
Attachments:				
None.				

#### City of Lemon Grove Demands Summary

Approved as Submitted: Al Burrell, Interim Financial Consultant For Council Meeting: 05/01/18

ACH/AP Checks 04/10/18-04/20/18

191,057.72

Payroll - 04/10/18

144,515.97

335,573.69

#### Total Demands

CHECK NO	INVOICE NO	VENDOR NAME	CHECK DATE	Description	INVOICE AMOUNT	CHECK AMOUNT
ACH	4154920380 3568860625	SDG&E	04/10/2018	Electric Usage:St Light 2/28/18-3/31/18 Electric Usage:St Light 2/28/18-3/31/18	1,876.74 1,283.77	3,160.51
ACH	Refill 4/10/18	Pitney Bowes Global Financial Services LLC	04/11/2018	Postage Usage 4/10/18	250.00	250.00
ACH	Stmt 3/28/18	Home Depot Credit Services	04/11/2018	Home Depot Charges - Mar'18	1,512.03	1,512.03
ACH	Mar18	Wells Fargo Bank		Bank Service Charge - Mar'18	669.34	669.34
		-		-		
ACH	CC-Mar18	Wells Fargo Bank	04/11/2018	Credit Card Transaction Fees - Mar'18 Credit Card Processing - Monthly Service Charge - Mar'18 New Credit Card Terminal	672.01 9.95 429.93	1,111.89
ACH	Apr10 18	Employment Development Department	04/12/2018	State Taxes 4/10/18	8,295.89	8,295.89
ACH	Mar28-Apr10 18	Calpers Supplemental Income 457 Plan	04/13/2018	457 Plan 3/28/18-4/10/18	6,521.54	6,521.54
ACH	Mar27 18	US Treasury	04/17/2018	Federal Taxes 4/10/18	26,259.92	26,259.92
ACH	057803	Aflac	04/20/2018	AFLAC Insurance 04/18/18	714.24	714.24
9338	C5658	A-Pot Rentals, Inc.	04/11/2018	Portable Restroom Rental - 3/9/18-4/8/18	132.10	132.10
9339	5892 6017 6018 6019	Aguirre & Associates	04/11/2018	7276 Mt Vernon Boundary Adjustment Review - Nov '17 8084 LGW - Northside Commons Map Review - Mar '18 1641 Plata Ct Street Dedication - Mar '18 Celsius II Map Review - Mar '18	460.00 172.50 275.00 517.50	1,425.00
9340	L1072895SD	American Messaging	04/11/2018	Pager Replacement Program- 4/1/18-4/30/18	42.98	42.98
9341	11106496	AT&T	04/11/2018	Fire Backup Phone Line- 2/22/18-3/21/18	39.08	39.08
9342	1804024	California Aquatics	04/11/2018	Fountain Monthly Svc - Civic Ctr Park - Mar '18	150.00	150.00
9343	040918	California Dept. of Social Services	04/11/2018	Small & Large Daycare Listing	500.00	500.00
9344	4/10/18	California State Disbursement Unit	04/11/2018	Wage Withholding Pay Period Ending 4/10/18	161.53	161.53
9345	694472438 694475360	Cintas Corporation #694	04/11/2018	Janitorial Supplies - 3/29/18 Janitorial Supplies - 4/5/18	574.89 213.06	787.95
9346	HFTA000071	City of El Cajon	04/11/2018	HFTA Fees - QTR 4 FY17/18	2,933.00	2,933.00
9347	3/30/2018 3/30/2018	Cox Communications	04/11/2018	Internet/Community Ctr- 3/30/18-4/29/18 Peg Circuit Svc- 3/30/18-4/29/18	75.00 2,904.39	2,979.39
9348	4167 4168	D- Max Engineering Inc.	04/11/2018	Celsius II Drainage Study thru 3/31/18 Northside Commons SWQMP Review 3 thru 3/31/18	70.00 649.40	719.40
9349	0403182305	Domestic Linen- California Inc.	04/11/2018	Shop Towels & Safety Mats 4/3/18	77.90	77.90
9350	4/2-5/18	Esgil Corporation	04/11/2018	75% Building Fees- 4/2/18-4/5/18	3,768.20	3,768.20
9351	Petty Cash-4/11			Petty Cash- Livescan Petty Cash- Tools-Saw, 2lb Flux/PW Streets Petty Cash- Supplies- PW Petty Cash- League of CA Cities/Policy Mtg- JMendoza 1/18/18 Petty Cash- Mileage- Carrasco 1/24/18, 3/7/18 Petty Cash- Mileage- Tamimi 12/19/17-3/8/18 Petty Cash- Copies @ Recorder's Ofc Petty Cash- Mileage- Boyce 1/11/18-3/20/18 Petty Cash- Easter Egg Hunt Supplies - 3/31/18 Petty Cash- Daycamp Supplies Petty Cash- Planning Commission Supplies	60.00 59.24 74.68 13.02 26.60 90.74 7.00 34.93 54.04 11.29	442.32
9352	GoldYouthArts	Gold Youth Arts	04/11/2018	Refund/Gold Youth Arts/Deposit-Rec Ctr- 3/23/18	200.00	200.00

9353	032218-03	Heartland Fire Training Facility	04/11/2018	Registration - S404 Safety Ofcr/FEMA- 3/22/18 Hayward, Duenez	215.91	215.91
9354	Jackson	Jackson, Melinda	04/11/2018	Refund/Jackson, Melinda/Deposit- Rec Ctr 3/17/18	200.00	200.00
9355	17008-PRO3	MJC Construction	04/11/2018	CUPCCA 2018-13 Berry St Park Amphitheater Improvements	37,926.00	37,926.00
9356	3/31/18	MV Cheng & Associates Inc.	04/11/2018	Prof Svcs: Interim Finance Director - Mar '18	5,605.00	5,605.00
9357	WO-46045-1	Office Advantage, Inc.	04/11/2018	Office Supplies & Printer Ink - Fire	256.37	256.37
9358	3010270598	Parkhouse Tire Inc.	04/11/2018	E210 - Tires & Installation	1,680.44	1,680.44
9359	INV021301	RapidScale Inc.	04/11/2018	Virtual Hosting 3/31/18	524.00	524.00
9360	488931	South Coast Emergency Vehicle Services	04/11/2018	E10 - Flashing Emergency LED Light	205.24	205.24
9361	320180388	Underground Service Alert of Southern CA	04/11/2018	65 New Ticket Charges - Mar'18	117.25	117.25
9362	Apr10 18	Vantage Point Transfer Agents-457	04/11/2018	ICMA Deferred Compensation Pay Period Ending 4/10/18	580.77	580.77
9363	9803865300	Verizon Wireless	04/11/2018	EOC Router/Emerg Phone Lines/Tablets- 2/21/18-3/20/18	387.41	387.41
9364	11051	AdminSure	04/18/2018	Workers' Compensation Claims Administration - Apr'18	427.50	427.50
9365	77870	Art's Lawnmower	04/18/2018	Chain Saw Blades & Oil	57.10	57.10
9366	5656196232	AutoZone, Inc.	04/18/2018	Coolant-Antifreeze	17.01	17.01
9367	851230-9	BJ's Rentals	04/18/2018	Propane	89.75	89.75
9368	Reimb 4/16/18	Boyce, Stephanie	04/18/2018	Computer Loan Program - Boyce	460.53	460.53
9369	May-18	California Dental Network Inc.	04/18/2018	California Dental Insurance - May 18	402.18	402.18
9370	18514357	Canon Financial Services Inc.	04/18/2018	Canon Copier Contract Charge 4/20/18-5/19/18	81.35	81.35
9371	694466538 694478286	Cintas Corporation #694	04/18/2018	Janitorial Supplies - Fire - 3/15/18 Janitorial Supplies - 4/12/18	225.21 1,582.71	1,807.92
9372	FRS0000088	City of El Cajon	04/18/2018	Overtime Reimbursement - Silonov 3/22/18	439.41	439.41
9373	19929 19933	City of La Mesa	04/18/2018	Heartland Fire & Rescue 911 Video Update - Lemon Grove Share Household Hazardous Waste Event- 3/17/18	115.35 806.00	921.35
9374	1684 1728	Clark Telecom & Electric Inc.	04/18/2018	Street Light Maintenance- Mar '18 Street Light Dig Alert Mark Outs- Mar '18	141.76 200.12	341.88
9375	81883032 81883212	Corelogic Solutions, LLC.	04/18/2018	RealQuest Graphics Package - Mar'18 Image Requests - Mar '18	300.00 27.50	327.50
9376	4/1/2018 4/1/2018 4/4/2018	Cox Communications	04/18/2018	Main Phone/Fire- 4/1/18-4/30/18 Phone/City Hall- 4/1/18-4/30/18 Phone/Rec Ctr/ 3131 School Ln 4/4/18-5/3/18	469.97 975.15 97.78	1,542.90
9377	EnvLand	Environmental Land Management	04/18/2018	Deposit/Fire Fuel Mitigation CLG Job Location: APN 503-4	1,200.00	1,200.00
9378	408972	EW Truck & Equipment Company, Inc.	04/18/2018	PW/Supplies	6.06	6.06
9379	00051496 00051680	Hudson Safe-T- Lite Rentals	04/18/2018	Drive Rivets for Sign Installations Hi-Intensity Chevron Signs	75.78 193.95	269.73
9380	1809017	Jobs Available Inc.	04/18/2018	Job Posting - City Clerk- 4/17/18	195.00	195.00
9381	126741	Knott's Pest Control, Inc.	04/18/2018	On Call Pest Control- Rec Ctr - Mar 18	160.00	160.00
9382	07-2384	Lemon Grove School District	04/18/2018	Fuel Services-Fire Stn- Mar '18	1,756.85	1,756.85
9383	396382	LN Curtis & Sons	04/18/2018	SCBA-Annual Service/Non-Contract Labor & Product	1,350.00	1,350.00
9384	4383926 4409621 4409622 4413908 4427017	Mallory Safety and Supply, LLC	04/18/2018	Cleated Rainboots - Irons Drivers Gloves/HiVisibility Vests/Cleated Boots Caution Tape HiVisibility Vests/Drivers Gloves/Coveralls/Cleated Boots Nitrile Gloves/Glasses	23.71 541.67 32.11 270.90 374.76	1,243.15
9385	2018190	Martin & Chapman Co.	04/18/2018	Election Forms/Nomination Papers/Notices/Calendar of Events	246.55	246.55
9386	IN1217248	Municipal Emergency Services Inc.	04/18/2018	Equipment/Mallet Connection - Fire	31.01	31.01
9387	5845 5912 5913 5973	North County EVS, Inc.	04/18/2018	E310 AM Service & Safety Inspection-Replace Pump Mechanism E10 Service- 90 Day Safety Inspection E210 Service Call/Replace Turn Signal Switch E310 Service Call/Repair Weld on Hose Bed/Adjust A/C Belt	11,102.09 613.95 477.41 192.50	13,092.37

	5978			E10 Service Call/Replace Air Dryer	706.42	
9388	108083	Omega Industrial Supply Inc.	04/18/2018	Sanitizing Wipes	521.72	521.72
9389	31394794	RCP Block & Brick, Inc.	04/18/2018	Bulk Class II Road Base - PW Yard	85.34	85.34
9390	14491	Regional Training Center	04/18/2018	Employee Relations Consortium Fees- FY18	758.00	758.00
9391	0060253 17546D(8) 17546F(1)	Rick Engineering Company	04/18/2018	Prof Svc: LGA Realignment & 20A UG Dist Projs 1/27/18-2/23/18 Prof Svc: City Engineer 1/27/18-2/23/18 Prof Svc: 2017/18 CIP Sewer Proj- 8 Locations 1/27/18-2/23/18	11,053.20 14,015.00 2,160.00	27,228.20
9392	Mar18	SDG&E	04/18/2018	Gas & Electric 2/20/18-3/21/18	20,830.01	20,830.01
9393	8124479372	Shred-It USA	04/18/2018	Shredding Services 3/13/18	64.07	64.07
9394	SierraWestElect	Sierra West Electric	04/18/2018	Refund/Sierra West Electric/Business License Overpd - 3/22/18	29.75	29.75
9395	84568564 84854345 84899961	SiteOne Landscape Supply, LLC	04/18/2018	Herbicide/Roundup Promax/Lesco Tracker Max Spray Herbicide/Roundup Promax/Speedzone Herbi-Red/Lesco Tracker Max Compost Spreader/Lesco Grass Seed/Lesco Topper Mix - Berry St Pk	119.84 236.13 905.27	1,261.24
9396	SkillPath/NST	SkillPath/NST Seminars	04/18/2018	Training/Payroll Law/Carrasco 4/30/18	199.00	199.00
9397	295278	State of California- Department of Justice	04/18/2018	Fingerprint Apps - Mar '18	64.00	64.00
9398	SuperiorFireInc	Superior Fire Inc.	04/18/2018	Refund/Superior Fire Inc/Business License Overpd - 3/22/18	25.00	25.00
9399	Treeium	Treeium Eco Home Remodeling	04/18/2018	Refund/Treeium Eco Home Remodeling/Late Fees Not Reqd - 3/6/18	21.00	21.00
9400	STMT 3/22/2018		04/18/2018	MSA ACT Registration- Bell 3/15/18 Backhoe Operator Training- Gonzalez/Ortega/Rodriguez 3/14/18 Printing/SSARP Final Report MMASC Mtg/James 4/11/18 HVAC Motor/Bathroom/Sheriff Stn Toilet Repair Kits - Rec Ctr Bathroom Stall Partition/Sheriff Stn Easter Eggstravaganza 3/31/18 Credit- Supplies - Fire Station Garden Hose Adapter/Cleaning Bleach Diesel Exhaust Fluid -E10/Supplies - E310 Shipping Fee/OOS Modem/Sierra Wireless Parking/Romero/Hicks/Meeting 2/23/18 Postage - Fire SD Cnty EMS Accred/Paramedic License Renewal/Drum Mtg/Fire/Code Enf/Bldg/Law Enf 3/7/18	75.00 450.00 221.85 15.00 44.85 115.55 50.25 300.92 -7.51 6.53 90.18 30.37 56.00 13.82 42.50 51.13	1,556.44
9401	9804685282	Verizon Wireless	04/18/2018	Modems- Cardiac Monitors - 3/4/18-4/3/18	14.20	14.20
9402	71738711 71774384 71777459 71777460 71778939	Vulcan Materials Company		Asphalt Asphalt/SS1H 4.5 Gallon Bucket Asphalt Asphalt Asphalt	302.67 182.31 144.60 238.83 304.61	1,173.02
9403	41618	Western Graphics	04/18/2018	Sponsor Banner - Friends of LG Library/Split Replacement Cost	207.03	207.03

191,057.72 191,057.72

# MINUTES OF A MEETING OF THE LEMON GROVE CITY COUNCIL

February 6, 2018

The City Council also sits as the Lemon Grove Housing Authority, Lemon Grove Sanitation District Board, Lemon Grove Roadway Lighting District Board, and Lemon Grove Successor Agency.

#### Call to Order

City Councilmembers present: Mayor Racquel Vasquez, Mayor Pro Tem Jerry Jones, Councilmember Jennifer Mendoza, Councilmember Matt Mendoza, and Councilmember David Arambula. City Councilmembers absent: None.

#### Pledge of Allegiance

The Pledge of Allegiance was led by Mike James, Assistant City Manager / Public Works Director.

#### **Presentations:**

Lemon Grove History Minute #12, 40-Year Home Grown Business Recognition, Honoring Lemon Grove Veterinary Hospital, established in 1954

Mayor Vasquez presented a Certificate of Recognition to Dr. Anil Bettegowda, DVM PhD and his staff for continuing animal services to the community.

Mayor Vasquez introduced Miss Pre-Teen Lemon Grove, Ashley Austin.

Smart Meters – Kevin Miller, Director of Operations, Helix Water District, discussed:

- Water District service area is 50 square miles with ½ million customers, is a water wholesaler, and serves Lemon Grove, El Cajon, La Mesa and unincorporated County area.
- He summarized the metering infrastructure, saying the District has a 15-year meter replacement program and meters have 98.5% accuracy.
- Mr. Miller explained the District's research and evaluation of SMART meters and related software, including pilot programs of 500 AMR meters in 2005 and cellular AMIs in 2010. Following determination of benefits of monthly billings and ability to monitor usage, along with increased costs, the District conducted a customer survey, reflecting 71% of customers opposed the SMART meters due to the increased cost of \$5-10 monthly.

Therefore the District decided to retain the AMI meters at District facilities and continue to evaluate and survey customers in conjunction with technology advances.

Councilmember J. Mendoza said she would like cellular AMI meters to be able to monitor usage, and it would be helpful with rental property.

Mr. Miller responded to questions from Councilmembers regarding accuracy tests, seasonal usage differences, requests for meter replacement, pilot program, providing customers with the option of SMART meters, pay-back of installation, and battery life.

#### **Public Comments**

- Brenda Hammond, Lemon Grove, commented that it seems more predators are picking on the homeless and more people are joining her for physical therapy, said she is not racist, and expressed thanks for functions in Lemon Grove.
- Tommy Deibler, President Lemon Grove Little League, thanked the City staff for assistance with a landslide problem, discussed a Memorandum of Understanding with the Little League, City and School District for field use, and extended an invitation to opening day festivities at 10:00 a.m. on March 3, followed by baseball games on nearly every field.
- John L. Wood, Lemon Grove, asked for something be done to slow traffic down on Central Avenue; and he pointed out Federal is posted for no oversize overnight parking from 2:00 a.m. to 6:00 a.m., but semi-trailer trucks are parking too near the intersection.
- Sergio Padilla, Lemon Grove, objected to Service Line Warranties of America being the exclusive provider of such warranties for the City.
- Lisa Kennedy, Lemon Grove, stated she has lived on Main Street for five years and she appreciates the new planters but conveyed street lights are needed. She said illegal activities, i.e. prostitution, drugs, human trafficking, occur in front of City Hall/Sheriff Station. She attended the meeting this evening due to the item on the Community Garden; and she commented on presentation by Helix Water District, saying water quality should be improved.

#### 1. Consent Calendar

- A. Approval of City Council Meeting Minutes
  January 16, 2018 Regular Meeting
- B. Ratification of Payment of Demands
- C. Waive Full Text Reading of All Ordinances on the Agenda
- D. Review and Approval of TransNet Funds Transfer Item moved to end of agenda due to speaker.
- E. Adopt Resolution No. 2018-293 of the District Board of the Lemon Grove Sanitation District Approving an Agreement with Rick Engineering Company to provide consulting engineering services for the 2017-2018 Sewer CIP Project in the amount of \$102,212.

#### Action:

Motion by Mayor Pro Tem Jones, seconded by Councilmember Arambula to approve Consent Calendar Items 1 A, B, C and E as presented; item 1 D was moved to the end of the agenda. The motion passed by the following vote:

Ayes: Vasquez, J. Mendoza, Arambula, Jones, M. Mendoza

Noes: None

#### 2. Community Garden

Mike James, Assistant City Manager/Public Works Director, summarized the staff report for a volunteer Community Garden to be located on City-owned property at 7733 Central Avenue, the Northeast corner of Central Avenue and Olive Street as proposed by Lemon Grove Community Garden Group. Mr. James provided background, proposal highlights including funding, reviewed staff analysis with points of a potential lease agreement, and options for City Council action.

Members of the Community Garden Group introduced themselves. Walt Oliwa, Chair, communicated the project description and diagram, goals, start-up and implementation,

operation and rules. Ms. Katie Nager, San Diego State graduate student, voiced her pleasure with the proposal and offered her support in the continuing success of the Community Garden. A member of Lemon Grove Heal Zone, Thrive, and the Community Garden Group expressed support and collaboration for the Community Garden.

Mayor Vasquez and Councilmembers conveyed appreciation to the Lemon Grove Community Group, Sage Project with San Diego State University, Thrive Lemon Grove and Lemon Grove CHIP/Heal Zone and staff. Councilmembers discussed fencing, composting, recyclables, education including canning and cooking, lease term, portability of structures, lighting, zero-cost lease, liability insurance, safety and avoiding power tools, year-round growing season, flowers on outside, no website yet, engaging residents in immediate area, watering and meter. Mr. Oliwa responded to questions and mentioned welcome hours, watering, tool shed, rules, membership and start-up costs. City Attorney James Lough answered questions about the lease and public benefit. Mike James, Assistant City Manager/Public Works Director summarized the direction to staff. City Manager Lydia Romero addressed grant possibilities.

Action:

By consensus, the City Council directed staff to negotiate a specific use, zerocost land lease agreement for a term of two years with Lemon Grove Community Garden Group and return to the City Council for approval as soon as possible.

#### 3. Animal Control Contract and Service Provisions Overview

Miranda Evans, Management Analyst, introduced Amanda Mills, Animal Care Administrator, and Officer James Valles. Ms. Evans gave a brief history of animal care services in the City of Lemon Grove with a current total budget of \$210,658, which equates to \$8 per taxpayer. Ms. Mills reviewed the current contract with the City of Chula Vista for animal care and animal control needs, provided statistics, discussed customer service, outreach and education. Officer Valles described the process upon receipt of calls and tracking information. Ms. Mills talked about coordination with the local Sheriff Department, and Officer Valles responded to questions regarding bites and diseases.

Councilmember J. Mendoza commented about communication breakdowns and voice mails not being saved. Councilmember Arambula verified the cost to the City for animal control services is over \$16,000 a month with percentage breakdown of costs, number of calls and priority level for feral cats. Mayor Pro Tem Jones discussed ownership differences between cats and dogs and law for tracking animals. Since there is confusion about who to call for service, Jones suggested the answering machine be revised relative to Lemon Grove residents.

#### Public Speakers:

Josh Hirschmiller, East County Animal Rescue Group, shared two experiences dealing with stray dogs and cats. He stated residents walk with a baseball bat for safety; and if a dog is hurt, it is a three-hour process to get assistance after hours.

Ralph Soto, Lemon Grove, indicated that Chula Vista has provided poor service, and he suggested changing the contract to El Cajon or another agency. Based on his experience and comments on Yelp, he said calls are not returned.

Amber Millen, Lemon Grove, said she has been a resident of East County for 35 years, and she commented she has had poor customer service, noting she has seen 30 cats roam free, and the Chula Vista shelter is inconvenient.

Councilmember J. Mendoza related an unfortunate experience with Chula Vista Animal Control when her dog was attacked. Her phone calls were not returned, and she finally received an email that Chula Vista would contact the dog owner. She did not know for eight days if the attacking dog had a rabies vaccine. Member J. Mendoza questioned how many calls are never returned. She said residents have to walk with baseball bats because there are so many dogs at large, and citations should be issued in accordance with the ascending fines. She commented on the low amount of dog license revenue, saying the City needs to be more aggressive licensing dogs and following up on fines. Although the shelter is satisfactory, the City needs to look at other options for animal control services. City Manager Lydia Romero replied that this is a two prong approach, with this report on current services followed by research on what other cities are doing.

Mayor Pro Tem Jones indicated the City switched from County services to Chula Vista, and Animal Control Officers may have some Peace Officer rights. So the problem always comes down to personnel issues. He said he understands the difficulty in issuing citations for dogs at large. He shared insight from El Cajon and La Mesa, and said animal control services must be based on Council priority due to costs of staffing.

Mayor Vasquez asked about temporary solutions and adding animal control to the future Council priority and goal-setting session.

Action: By consensus, the City Council directed staff to meet with Chula Vista Animal Control personnel to establish performance and priority standards for the immediate future and to continue to evaluate alternatives for Animal Control Services.

#### 1. D. Review and Approval of TransNet Funds Transfer

Mike James, Assistant City Manager/Public Works Director, said City Council action is required to approve a previous transfer that took place in August 2017.

Angeles Nelson, Lemon Grove, commented on transparency of the formal approval process, noting there are six projects totaling \$742,000, including the transfer on the agenda, and past sewer rates increases. Staff provided clarification.

Action:

A motion was made by Mayor Pro Tem Jones and seconded by Councilmember J. Mendoza to approve and accept the TransNet funds transfer made in August 2017 totaling \$30,099 from LG 15 – Storm Drain Maintenance (PM) Account Number 14-00-00-7290 to support LG 17 – Street Improvement (PM) Account Number 14-00-00-7151; City Council having previously approved the named projects. The motion passed by the following vote:

Ayes: Vasquez, J. Mendoza, Arambula, Jones, M. Mendoza

Noes: None

City Council Oral Comments and Reports on Meetings Attended at the Expense of the City. (GC 53232.3 (d))

Councilmember J. Mendoza prepared a two-page report on meetings attended.

 On January 18, 2018, League of California Cities meeting and Transportation, Communications & Public Works Policy Committee meeting in Sacramento.

- Discussed was the Governor's budget and monies from the recent gas tax increase will not be received by the City until April with emphasis to promote uses of funds.
- On January 19<sup>th</sup>, SANDAG (San Diego Association of Governments) Transportation Committee meeting and received an update on the mid-coast corridor, the 11-mile extension of the blue line from Old Town to University of California San Diego, with completion planned for 2022. Also reviewed was the specialized transportation grant program and Consolidated Transportation Services Agency which coordinates social services transportation, and noted George Gastil is on the FACT (Facilitating Access to Coordinated Transportation) Board.
- January 25<sup>th</sup>, SANDAG Energy Working Group with presentations by the City of Encinitas on their Climate Action Plan, and legislation to protect consumers of solar energy
- February 2<sup>nd</sup>, SANDAG Transportation Committee meeting regarding San Diego Forward 2019-2050 Regional Plan with draft performance matrix and community input. A presentation was also given on emerging technologies and connected vehicles and connected cities. Noted Councilmember Arambula also attends as a representative of Metropolitan Transportation System (MTS)
- On January 22<sup>nd</sup>, Heal Zone meeting with Kaiser and community representatives and covered plans for the following and final year of funding and discussed possibilities of sustaining some of the programs thereafter.

#### Councilmember Arambula attended:

- MTS Executive meeting, setting the agenda
- SANDAG Transportation Committee meeting; recognized David DeVries and staff for suggestions regarding accessibility and comparison measures
- 3-day Transit Center Training in Rhode Island and learned about best practices and humility as a Board member in asking staff tough and pertinent questions

#### Mayor Vasquez attended:

- PTA Founders Day at Lemon Grove Library, honoring school volunteers that coach/mentor/guide our future leaders.
- 13<sup>th</sup> Annual Young Men's Leadership Conference at Mount Miguel High School
- SANDAG Board of Directors meeting
  - Audit committee
  - Public member screening
  - Intergenerational Tribal Transportation Strategy
  - Fiscal Year 2018 Program Budget Adjustments
  - CalTrans Planning Grant
  - o Recruitment of new Executive Director and provided input on selection
- Meals on Wheels South County Volunteer Appreciation Luncheon
- Presentation to St. John's Church in recognition of National Catholic Schools Week
- Women of Color Breakfast with recognition of herself and others in the region and inspiring young women to participate in leadership roles

#### **Department Director Reports (Non-Action Items)**

David De Vries, Development Services Director, announced the Park Beautification & Clean-Up Event at 10:00 a.m. on February 24<sup>th</sup>, kicking off at Monterey Heights Park. Miranda Evans, Management Analyst, commented staff will take the next step regarding the animal control dialogue.

City Manager Lydia Romero reported on attending the City Manager conference Wednesday through Friday with topics on the pension crisis, avoiding having department heads fire you, and lessons learned about citizen initiatives on medical marijuana.

#### **Closed Session**

James Lough, City Attorney, indicated there are two attorneys in audience relative to the two closed session items.

Conference with Legal Counsel - Existing Litigation pursuant to paragraph (1) of subdivision (d) of Section 54956.9

Name of case: 17CV LAB MDD Case Bush V Jones; Romero

Conference with Legal Counsel – Anticipated Litigation Significant exposure to litigation pursuant to paragraph (2) of subdivision (d) of Section 54956.9 One case

Action: By consensus, the City Council recessed to closed session for the

items above.

Closed Session Report: There was no reportable action.

Adjournment at 11:25 p.m.

# MINUTES OF A MEETING OF THE LEMON GROVE CITY COUNCIL

February 20, 2018

The City Council also sits as the Lemon Grove Housing Authority, Lemon Grove Sanitation District Board, Lemon Grove Roadway Lighting District Board, and Lemon Grove Successor Agency.

#### Call to Order

Mayor Vasquez called the meeting to order.

City Councilmembers present: Mayor Racquel Vasquez, Mayor Pro Tem Jerry Jones, Councilmember Jennifer Mendoza, Councilmember David Arambula, and Councilmember Matt Mendoza. City Councilmembers absent: None.

#### Pledge of Allegiance

The Pledge of Allegiance was led by Boy Scout Brandon

#### **Presentations:**

**Lemon Grove History Minute #13** – George Gastil shared remembering when the City incorporated because his mother was elected to the LaMesa/Spring Valley School Board on the same day. He said he moved his family to Lemon Grove in 1994, coming for affordable housing but staying for the schools. In 1998, he was elected to the School Board and served ten years; and then he was elected to the City Council in 2008 and served two terms and dealt with budget crises. Today Mr. Gastil expressed satisfaction with the community garden.

**Introduction New Employee** – Jimmy Porfirio-Vilchis, Facilities Tech I, was introduced by Dave Huey, Community Services Superintendent. Mr. Porfirio-Vilchis said it is a pleasure to be working for the City of Lemon Grove.

#### **Public Comments:**

Brenda Hammond, Lemon Grove, talked about volunteering for medical research and complained about vehicles emitting smoke causing coughing.

- Cathy Hilton, County Health, Commission on Status of Women and Children, announced the Commission focuses on homelessness, domestic violence, and human trafficking. She invited everyone to the Third Annual Symposium on April 21 at Qualcomm stadium with keynote speaker Senator Toni Atkins.
- Mary Anne Soto, Lemon Grove, commented on an injured dog and bad customer service, so she urged the City Council end the contract with Chula Vista for animal control services.
- Paula LaBond, Lemon Grove, conveyed traffic safety needs to be addressed at 3100 and 3200 blocks of Sweetwater Road, noting after the fatal accident in May 2017 there have been eight more accidents. Mayor Pro Tem Jones confirmed California Highway patrols a portion of the area, and there are County signs.

#### 1. Consent Calendar

- A. Ratification Payment of Demands
- B. Waive Full Text Reading of All Ordinances on the Agenda
- C. Adopt <u>Resolution No. 2018-3553</u> Designating Kristen S. Steinke and Matthew C. Starr as Deputy City Attorneys

Action: A motion was made by J. Mendoza and seconded to approve Consent Calendar

items 1 A, B, and C as presented. The motion passed by the following vote:

Ayes: Vasquez, Jones, J. Mendoza, Arambula, M. Mendoza

Noes: None

# 2. Ordinance No. 2018-448 Adding Chapter 2.36 (Planning Commission) to the Lemon Grove Municipal Code

City Attorney James Lough explained two options for re-establishing the Planning Commission. Option One provides for four-year staggered terms, and Option Two is similar to the past Municipal Code with three-year rolling terms.

Councilmember J. Mendoza clarified the staggered terms of office, interview process, costs and stated preference for Option One with provision for compensation.

Councilmember Arambula favors Option One.

Mayor Pro Tem Jones explained his support to restructure the Planning Commission to the Community Advisory Commission was nothing personal but instead was done for budgetary reasons and to streamline the application process to foster economic development. So in his opinion, re-establishing the Planning Commission is a step backwards.

Mayor Vasquez thanked the members for their comments, observing the City Council is moving forward.

#### Action:

Councilmember J. Mendoza moved and Councilmember Arambula seconded to introduce Ordinance No. 2018-448 Adding Chapter 2.36 (Planning Commission) to the Lemon Grove Municipal Code as amended by adding an option for compensation to Section 2.36.070 Compensation, Travel and Training Expenses if authorized by the City Council, with title read by City Attorney James Lough. The motion passed by the following vote:

Ayes: Vasquez, J. Mendoza, Arambula

Noes: Jones, M. Mendoza

#### 3. Planning Commission Analysis

City Manager Lydia Romero outlined the timeline to initiate the Planning Commission. She reiterated Title 17 (Zoning Ordinance) will be presented for determination of the authority of the Planning Commission. Manager Romero stated staff recommends allowing all current applications to proceed under the current practice and any new applications go to the Planning Commission per the new established authority.

David De Vries, Development Services Director, described how costs were determined, utilizing 30 projects since dissolution of the Planning Commission. He itemized items going only to the Planning Commission unless appealed and items going to both governing bodies, particularly with peak times. Mr. De Vries identified staff involvement with Planning Commissioners, applicants, City Council members, extra meetings and staff costs.

- Councilmember J. Mendoza questioned the estimated costs, specifically the number of meetings, engineer and fire marshal attendance, member training costs by staff and similar reports. She emphasized positives of re-establishing the Planning Commission to free up the City Council to work on other items such as responsible beverage sales, tobacco, recreation council, homeless, and shorter Council meetings.
- Councilmember M. Mendoza asked if incurred costs would reduce other budgeted items, and City Manager Romero responded 60% of costs are recoverable. He inquired about staff attendance at Planning Commission meetings and overtime costs.
- Councilmember Arambula ascertained Directors are exempt employees and others are non-exempt.
- Mayor Pro Tem Jones confirmed the projected costs are based on actual tracked costs; however some costs are shifted from the City Council to the Planning Commission, and a percentage is passed on to the applicant (increasing housing costs). He also inquired about the costs of an appeal with a burden to the general fund on first appeals.
- Mayor Vasquez inquired if the actual cost to the City, which is not reimbursed, the 40% (\$18,000) of the estimated costs could be reduced. City Manager Romero answered there are unrecoverable costs from the General Plan, Climate Action Plan, non-applicant zoning changes, specific plans, etc. Mayor Vasquez suggested quarterly cost reports be provided to the City Council.
- Councilmember J. Mendoza commented the City Council budget only includes their compensation so perhaps if the costs are attributed to one body, they should be attributed to both. City Manager Romero replied the costs are currently in the Development Services budget, and only recoverable costs are tracked for billing purposes.
- City Attorney James Lough remarked State law requires applicant costs be tracked; and estimates are actually close since the larger amount is due to increased development.

# Action: By consensus, the City Council agreed on the timeline to initiate the Planning Commission, the role/authority of Planning Commissioners will be instituted in Title 17 (Zoning Ordinance), and to allow all existing applications to proceed under the current practice with any new applications going to the Planning Commission per the new established authority.

City Council Oral Comments and Reports on Meetings Attended at the Expense of the City (GC 53232.3 (d))

**Councilmember J. Mendoza** reported on attendance at the following meetings:

- February 7-9 SANDAG (San Diego Association of Governments) retreat
- February 12 League of California Cities with presentation from FACT (Facilitating Access to Coordinated Transportation)
- February 15 Heal Zone resident leadership team
- February 16 SANDAG Transportation Committee

**Councilmember Arambula** reported on attending a Metropolitan Transit System meeting.

**Mayor Pro Tem Jones** attended the following meetings:

- SANDAG retreat, traveling there in an autonomous vehicle
- Metro Wastewater Ad Hoc Committee

Mayor Vasquez attended the following meetings and events:

- SANDAG retreat
- Spoke at San Miguel Elementary School on Black History and leadership
- Concert at Lemon Grove Library with Martin Luther King Choir

#### **Department Director Reports (Non-Action Items)**

David De Vries, Development Services Director, reminded everyone of the Park Beautification & Clean-Up Event at 10:00 a.m. on February 24<sup>th</sup>, kicking off at Monterey Heights Park.

#### **Closed Session:**

Conference with Legal Counsel – Anticipated Litigation Significant exposure to litigation pursuant to paragraph (2) of subdivision (d) of Section 54956.9 Two cases

<u>Action</u>: By consensus at 8:05 p.m., the City Council recessed to closed session for the above items.

**Closed Session Report**: There was no reportable action from closed session.

Adjournment: The meeting was adjourned.

# MINUTES OF A MEETING OF THE LEMON GROVE CITY COUNCIL

April 17, 2018

The City Council also sits as the Lemon Grove Housing Authority, Lemon Grove Sanitation District Board, Lemon Grove Roadway Lighting District Board, and Lemon Grove Successor Agency.

#### Call to Order

Mayor Pro Tem Jones announced the meeting would be delayed for five minutes. At 6:07 p.m. Mayor Pro Tem Jones called the meeting to order.

City Councilmembers present: Mayor Racquel Vasquez joined meeting at 6:10 p.m., Mayor Pro Tem Jerry Jones, Councilmember Jennifer Mendoza, Councilmember David Arambula, and Councilmember Matt Mendoza. City Councilmembers absent: None.

#### City Staff present:

Lydia Romero, City Manager
Mike James, Assistant City Manager/Public Works Dir.
Scott Amos, Lemon Grove Substation Lieutenant
David De Vries, Development Services Director
Arturo Ortuno, Assistant Planner

James Lough, City Attorney Colin Stowell, Fire Chief Al Burrell, Interim Finance Director Mike Viglione, Assistant Planner Kay Vinson, Interim City Clerk

#### Pledge of Allegiance

The Pledge of Allegiance was led by Councilmember J. Mendoza.

#### **Presentation**

Lemon Grove History Minute #17 featured Tom Bell, Public Works Superintendent. As a 35-year employee, advancing from custodian to his current position, he has been involved in the field with projects and increases to staff and equipment. He wished the City a happy 40<sup>th</sup> birthday and for 40 more good years.

#### **Public Comments:**

Brenda Hammond, Lemon Grove, said homeless are not bad people; and she noted some homeless people have their own church.

#### 1. Consent Calendar

- A. Ratify Payment of Demands
- B. Waive Full Text Reading of All Ordinances on the Agenda
- C. Rejection of Liability Claim (G.C. § 54956.95) Barrington Steven Brown
- D. Rejection of Claim (G.C. § 54956.95) Law Office of Michael John Majdick on behalf of Carla Pastore Hall
- E. Rejection of Claim (G.C. § 54956.95) Paulette Martinez
- F. Adopt Resolution No. 2018-3568 to Approve Fifth Amendment to Option Agreement Between City of Lemon Grove and the San Diego Community Land Trust for 8084 Lemon Grove Way

- G. Adopt Resolution No. 2018-3569 for Acceptance of State Homeland Security Fiscal Year 2017 Grant (SHSG) Funds in the amount of \$19,284 and Authorize the City Manager to Execute Appropriate Agreements and/or Required Grant Documents
- H. Adopt Resolution No. 2018-3570 to Uphold Development Services Director's Determination to Deny Zoning Clearance No. ZCM-170-0002; a Request to Apply for a Conditional Use Permit to Establish a Medical Marijuana Dispensary at 3515-21 Harris Street in the General Commercial/Heavy Commercial Zone

Action: It was moved by Councilmember J. Mendoza and seconded by Mayor Pro Tem Jones to approve Consent Calendar Items 1 A, B, C, D, E, F, G and H as presented. The motion passed by the following vote:

Ayes: Vasquez, Jones, J. Mendoza, Arambula, M. Mendoza

Noes: None

#### 2. Annual Financial Report for Fiscal Year 2016-17

Al Burrell, Interim Finance Director, reported the City's Comprehensive Annual Financial Report (CAFR) received an unqualified (clean) opinion from the auditors. He indicated the staff report also includes: 1) Appropriations Limit Worksheet; 2) Auditor's Communication to City Council; and 3) Report on Internal Control. Mr. Burrell noted the City's Net Position was stable with a .2 percent decline from the previous year, the General Fund unassigned fund balance was \$5.3 million, and the City has a better than recommended ratio of reserves to expenditures of 4.9 months.

Mr. Greg Fankhanel, Van Lant & Fankhanel, LLP confirmed an unqualified (clean) opinion was received on the CAFR. He said the following issues were identified in the Internal Control Report: 1) Accounting Records/Timely Financial Reporting Procedures/Checklists/Analysis/ Reconciliations; 2) Segregation of Incompatible Duties; 3) Old Outstanding Checks; 4) Travel Expenses/City Credit Cards; and 5) Allocation of Salaries/Overhead to Restricted Funds.

- Councilmember J. Mendoza commented that taken together the five issues in the Internal Control Report were concerning. She reviewed the length of the Finance Manager vacancy, and suggested the City consider re-establishing the position of Finance Director and budget accordingly. City Manager Lydia Romero and Interim Finance Director Burrell responded due to the size of the City a "hands-on" Manager is more appropriate, and the urgency to fill the vacancy is understood.
- Councilmember M. Mendoza ascertained there are hundreds of General Ledger accounts needing review, and he agreed an intermediate level person is needed.
- Councilmember Arambula requested staff address the items in the Internal Controls Report, establish benchmarks and safeguards and report back to City Council. He also discussed assets, depreciation, discretionary funds, housing, and investments. Arambula complimented staff for the City's solid financial position, saying he is glad for the safety net; and he would like to see the City be more aggressive with discretionary fund investments.
- City Attorney James Lough answered tax-exempt bonds may be requested by developers for low-cost housing if the project serves a public purpose.
- Mayor Pro Tem Jones clarified issues regarding unfilled positions, incompatible duties, check reconciliation and noticing outdated checks, credit card information, and allocation of salaries from gas tax funds.
- Mayor Vasquez thanked the auditors for pointing out the five areas for improved internal controls, and she agreed staff should bring back a report to Council on progress made.

City Manager Lydia Romero replied the 2017/2018 fiscal year budget will be presented to Council prior to the updates from the 2016/2017 audit, so a schedule will be established with the Interim Finance Director for a report back. She emphasized she is very concerned with the vacancy in Finance.

Action: A motion was made by Councilmember Arambula and seconded by Mayor Pro Tem Jones to receive and file the Annual Financial Report for Fiscal Year 2016-

17.

The motion passed by the following vote:

Ayes: Vasquez, J. Mendoza, Arambula, Jones, M. Mendoza

Noes: None

#### 3. City Sponsorship Program

Mike James, Assistant City Manager/Public Works Director, gave the staff report, stating the table is not part of the policy but provides guidance to staff.

Councilmember J. Mendoza proposed adding "cannabis" to the policy that "Advertising or sponsorships will not be accepted from the following parties:

 Companies whose business is substantially derived from the sale or manufacture of tobacco, alcohol, firearms, or cannabis."

She also advised not to discourage the donation of any amount and perhaps include a smaller scale logo on the website for \$100+ with a thank you card but no event recognition.

Councilmember M. Mendoza compared the funding levels and agreed with scaling logos. He remarked he supports removing firearms from the list of prohibited businesses from event sponsorship.

Councilmember Arambula confirmed the prior title sponsors will not be deterred with the increased amount due to possible new events. He said he likes the simplicity of the new policy and agrees about adding cannabis to the list of prohibited companies.

Mayor Pro Tem Jones countered he is opposed to prohibiting companies from sponsoring City events whose business is substantially derived from the sale or manufacture of medical cannabis, emphasizing the difference between medical and recreational uses. He supported lower level sponsorships.

Mayor Vasquez inquired if the distance requirement for cannabis, alcohol, and tobacco applies to the banners for advertising during the City's special events or if companies outside the City would be allowed as sponsors. City Attorney James Lough answered the distance restriction would not be applicable since it is not actually the premises for distribution/sale. Mayor Vasquez determined the majority of the City Council agreed to direct staff to add "cannabis" to the list of businesses prohibited from event sponsorship and not to remove firearms.

Action: By consensus, the City Council provided direction to staff to modify the table for sponsorship levels and add cannabis to the list of businesses prohibited from event sponsorship and bring back to the City Council for approval.

4. Appointment of Five Planning Commission Members and Set Terms for Commission Members

Lydia Romero, City Manager, summarized the agenda report.

Councilmember J. Mendoza affirmed the nominated Planning Commissioners all agreed to their individual terms of office, and stipends for Planning Commissioners will be considered during the budget process. In addition, she asked about re-establishing the Community Advisory Commission. Councilmember Arambula asked staff to prepare a letter for all members to sign, thanking the applicants for their interest in serving the City. Mayor Vasquez stressed that due to the extremely qualified applicants the City Council decision was very difficult. She introduced Robert Bailey and Liana LeBaron, who were in the audience.

Action:

Mayor Pro Tem Jones moved and Councilmember Arambula seconded to adopt Resolution No. 2018-3571 to Appoint Five Members to the Planning Commission, Setting Initial Terms of Office and Appointing the Initial Chair and Vice Chair as follows:

Robert Bailey, Chair
Stephen Brown, Vice Chair
Liana LeBaron
June 30, 2022
June 30, 2022
June 30, 2021
June 30, 2020
Seth Smith
June 30, 2019

The motion passed by the following vote:

Ayes: Vasquez, J. Mendoza, Arambula, Jones, M. Mendoza

Noes: None

5. Public Hearing - Approval of the Downtown Specific Plan (General Plan Amendment GPA-180-0001) Authorizing a Comprehensive Amendment to the Downtown Village Specific Plan and Expansion of the Specific Plan Area (219 total acres)

David De Vries, Development Services Director, thanked the City Council; City Staff, specifically Mike Viglione, Assistant Planner; Brian Mooney, Rick Community Planning; and Carolina Ilic, San Diego Association of Governments (SANDAG). Mr. De Vries shared:

- The City conducted extensive community outreach on August 27, 2016, December 10, 2016, City Council Workshop on April 8, 2017 and the noticed Public Hearing this evening.
- The Smart Growth Incentive Program Planning Grant from SANDAG expires May 20, 2018; when the City will no longer be able to reimburse its contractor.
- Comments and Responses were distributed on the Initial Study and Proposed Mitigated Negative Declaration for the Downtown Lemon Grove Specific Plan Project from: 1)
   Department of Toxic Substances Control, 2) Department of Transportation, and 3) Helix Water District.

Brian Mooney, Rick Community Planning, said he worked on the 2005 Downtown Village Specific Plan, and he said the proposed plan is based on transit-oriented development. He covered the Vision, Environmental Review and Seven Planning Areas including: Transit, Village, Innovation, Broadway, Community History, Civic, Neighborhood Commercial, as well as streets, sidewalks and landscape.

David De Vries, Development Services Director, summarized the Background Report including Land Use, Visual Character, Mobility, Infrastructure, Public Safety, Environmental Issues and Market and Economic Analysis, as well as the community feedback. Mike Viglione, Assistant Planner, displayed the Zoning Map, Vehicular Circulation Map, Bicycle Circulation Map, Gateway Signs and Wayfinding Signs.

Public Hearing: Mayor Vasquez opened the public hearing at 8:00 p.m.

#### **Public Comments:**

Paul Shanahan, Lemon Grove, stated he has lived in the outer parameter of the Downtown Specific Plan for 18 years; and in his opinion, 3,000 new residents constituting a 20% bump in City population is too much density for the area.

Robert Leif, 50-year Lemon Grove property owner, feels communication was lacking, the hyperlinks on the City's website did not work, and he asked for help in finding his property on the plan. He thinks bicycle lanes are a fad, and the property-owner interest should have priority over developers.

Nancy Bane, Sorsirs Dev. Inc., commended Rick Community Planning and City staff, imparting the Vision is helpful; and she is looking at projects.

Action: At 8:11 p.m., the public hearing was closed on a motion by Mayor Pro Tem Jones

with second by Councilmember Arambula. The motion passed by the following

vote:

Ayes: Vasquez, J. Mendoza, Arambula, Jones, M. Mendoza

Noes: None

Councilmember J. Mendoza deemed it is a great plan, discussed 5-story aspect in the plan, accentuated that Lemon Grove is the only City in the County has met all Regional Needs Assessment housing requirements at all levels (and one of 13 in the State). Regarding Vehicular Circulation, she asked about Class I bikeway and extending the Class II collector from Golden Avenue to Lincoln on Kempf Street.

Councilmember Arambula indicated he had attended the community meetings and stressed community input was genuinely sought and obtained. He thanked the community, Rick Community Planning, and City staff for the transit-oriented plan.

Mayor Pro Tem Jones communicated he was involved as a Councilmember with adoption of the 2005 Downtown Specific Plan. He expressed disagreement with transit-oriented development being the driving force of the plan, emphasizing the plan is not enough about jobs and is all about housing. He opined it is too much density, too quick, causing traffic problems. He conveyed displeasure with 5-story development in existing heavy commercial zones.

#### Action:

Councilmember J. Mendoza and Councilmember Arambula moved to introduce Ordinance No. 449 with title read by the City Attorney approving General Plan Amendment GPA-180-0001, with amendments to the Circulation Map:

- 1) include Class I bikeway south of Highway 94 between Buena Vista and Lemon Grove Avenue: and
- 2) extend the Class II collector street design from Golden Avenue to Lincoln on Kempf Street;

authorizing a Comprehensive Amendment to the Downtown Village Specific Plan and Expansion of the Specific Plan Area (219 acres); and certifying Mitigated Negative Declaration ND18-01 The motion passed by the following vote:

Ayes: Vasquez, J. Mendoza, Arambula, M. Mendoza

Noes: Jones

City Manager Lydia Romero recognized David De Vries, Mike Viglione, and Art Ortuno for an outstanding job on the Downtown Village Specific Plan, along with Rick Community Planning. In addition, Mayor Vasquez thanked the many members of the community for their involvement.

City Council Oral Comments and Reports on Meetings Attended at the Expense of the City. (GC 53232.3 (d)

#### Council J. Mendoza attended the following meetings and events:

- April 6 SANDAG Transportation Committee and discussed mid-coast corridor with improvements at the Pepper Canyon Station funded by University of California San Diego; Transportation Network themes; Electric Vehicle program; Metropolitan Transit System study to raise bus fees and adjust the cost of monthly passes for students and seniors; and reconstruction of Terminal 1 at San Diego International Airport and adding a tram from the trolley to departure terminals
- April 9 League of California Cities luncheon with an update from San Diego County Water Authority and less reliance on Metropolitan Water District.
- April 10 Citizens of Courage luncheon with District Attorney recognizing citizens
- April 11 Interfaith Clergy meeting on homeless outreach by providing portable showers used clothing, and activities at the Promenade on Thursday evenings
- Announced upcoming East County Mayor's Prayer luncheon on May 4
- April 12 League of California Cities Policy Committee meeting on small cell installations
- April 13 Tribal Summit (18 Tribal Nations in San Diego County) with speaker Assembly Member Todd Gloria
- Reception for Toni Atkins, Senate President pro Tempore
- April 16 Soroptimist Award Dinner in celebration of 60 years of service to Lemon Grove

#### Councilmember Arambula attended the SANDAG meeting on April 6.

#### **Mayor Pro Tem Jones** attended:

- Meeting on wastewater
- 1<sup>st</sup> Friday East County breakfast
- East County Government Affairs meeting
- Metro Joint Powers Authority
- Spoke to San Diego City Council on Pure Water

#### Mayor Vasquez attended:

- 1<sup>st</sup> Friday East County breakfast
- League of California Cities City Selection Committee and selected aa representative to the Regional Airport Authority – Bill Wells from El Cajon and alternate Corey Schumacher from Carlsbad
- Soroptimist 60 Year Celebration, highlighting the Soroptimists have donated over \$500,000 to Lemon Grove, and four women were acknowledged with scholarships

#### **City Manager and Department Director Reports** (Non-Action Items)

David De Vries, Development Services Director, announced the Community Clean-Up event at 10:00 a.m. on April 21st, kicking off at Civic Center Park.

Mike James, Assistant City Manager / Public Works Director, attended an EPIC (Educational Partnerships for Innovation in Communities) Network meeting and received an award on behalf of the City.

Fire Chief Colin Stowell informed the City Council staff will be participating in a county-wide Wildland Drill at Pala on April 25-27.

Lydia Romero, City Manager, attended the League of California Cities Community Services Policy committee meeting, focusing on recreation. She shared a measure will be on the ballot in June for Clean Water & Safe Parks that will be advantageous to Lemon Grove. Manager Romero introduced Kay Vinson, Interim City Clerk.

City Attorney James Lough praised the technical proficiency of the current Planning staff.

#### **Closed Session:**

Conference with Legal Counsel – Existing Litigation (G.C. § 54956.9) Evan W. Walker, attorney on behalf of Rosa Vazquez San Diego Superior Court-Central Division Case number 37-2017-00037623-CU-PO-CTL

By consensus, the City Council recessed to closed session for the above item Action: at 9:53 p.m.

**Closed Session Report:** There was no reportable action from closed session.

Adjournment: The meeting was adjourned.

A. Kay Vinson, Interim City Clerk

# LEMON GROVE CITY COUNCIL AGENDA ITEM SUMMARY

Item No1.D Mtg. DateMay 1, 2018 DeptPublic Works	
Item Title: City Sponsorship Policy Update	
Staff Contact: Mike James, Assistant City Mar	nager / Public Works Director
Recommendation:	
Adopt a resolution ( <b>Attachment C</b> ) updating the City of Lemon Grove.	ne sponsorship policy, levels and benefits for the
Item Summary:	
On April 17, 2018, the City Council received a r program. Within that report, staff outlined re amounts and benefits for the City Council to d	report from staff regarding the City's sponsorship commended changes to the sponsorship titles, liscuss and provide feedback. The City Council enefits. After which it directed staff to make the
Staff recommends that the City Council add sponsorship policy, levels and benefits for the C	opt a resolution ( <b>Attachment C</b> ) updating the city of Lemon Grove.
Fiscal Impact:	
None.	
Environmental Review:	
Not subject to review	□ Negative Declaration
Categorical Exemption, Section	☐ Mitigated Negative Declaration
Public Information:	
	☐ Notice to property owners within 300 ft.
Notice published in local newspaper	□ Neighborhood meeting
Attachments:	
A. Staff Report	C. Resolution
B. Sponsorship Policy and Levels with Changes	

#### **EXHIBIT 1**

## CITY OF LEMON GROVE SPONSORSHIP POLICY

#### **PURPOSE**

The purpose of this policy is to provide guidelines to develop and maintain sponsorships that support the vision of the City of Lemon Grove with the aim of enhancing the connectivity between businesses and the greater community. This policy acknowledges that business sponsorships provide an effective means of generating new revenue and providing resources to support services and programs throughout the City.

A sponsorship represents a relationship that is agreed upon between the City and another organization, business or individual where resources are combined to complete a mutually beneficial program, event or amenity. The level of investment is equitable and agreed upon in advance and all partners receive a return on their investment.

#### **BACKGROUND**

In an effort to maintain and enhance the quality of life, the City seeks ways to offset the cost of programs, events and amenities in the community. This policy has been developed to establish and guide relationships with potential sponsors who share in the City's commitment to maintain a vibrant community. The sponsorships are intended to generate revenue to fund programs, events and/or amenities, while assuring that public spaces remain inviting to the community.

Sponsorships may include, but are not limited to, the following:

- Monetary contributions to support an event, a City program or the construction / maintenance / enhancement of a City facility or amenity.
- Material contributions to support an event, a City program or the construction / maintenance / enhancement of a City facility or amenity.
- In-kind contributions from an organization specific to benefit an event, a City program or the construction / maintenance / enhancement of a City facility or amenity.

#### **POLICIES**

The City department in charge of the event, program or facility/amenity will develop sponsorship criteria specific to that project. Criteria involving individual donations valued at \$10,000 or greater shall be approved by the City Council.

An individual, organization or business may also propose a sponsorship to the City. In such cases, sponsorships valued at less than \$100 may be handled and addressed administratively by the department for whom the sponsorship is proposed. Any sponsorship valued at \$10,000 or greater shall be presented to the City Council for review and if deemed appropriate, approval.

It is the intention of the City of Lemon Grove to exercise the right to refuse any potential sponsor if that sponsor does not meet with the goals, image or interest of the City. Advertising or sponsorships will not be accepted from the following parties:

- Companies whose business is substantially derived from the sale or manufacture of tobacco, alcohol, marijuana, or firearms,
- Political campaign speech, or speech that supports or opposes or appears to support or oppose a ballot measure, initiative or refers to any candidate in public office,

## Attachment B

- Religious speech which advocates or opposes a religion or religious belief,
- Entities that practice or promote discrimination based on race, color, nationality, sexual orientation, age
  or disability, and
- Any situation where the City Manager determines there would be a conflict of interest.

Advertising submitted to the City in the course of a sponsorship agreement cannot contain the following:

- Profanity,
- Violence, racial intolerance or advocacy against any individuals, group or organization,
- Pornography, adult or mature content,
- Sales of weapons,
- Content which promotes illegal activity or infringes on the rights of others, or
- · Political candidate's messaging.

The representative of the department in contact with the sponsor will:

- Guide the sponsor through the application and submittal process, providing interpretation as needed,
- Ensure terms and timelines in the agreement are followed by the City and the sponsor, and
- Track the results of the sponsorship for the department and sponsor records.

## **Attachment B**

## City of Lemon Grove Special Event Levels

Sponsorship Levels	Price	Sponsor Benefits
City Champion Sponsor	\$7,000	One 3' x 8' dedicated banner at all special events that includes the opportunity to host a company booth
		Logo on the event banner displayed at all special events **
		Logo on all printed and advertised promotional flyers *
		Logo on City website and social media sites (one year)
		Invitation to attend the annual City Council sponsorship recognition presentation.
Promoting Sponsor	\$5,000	Logo on the event banner displayed at all special events **
		Logo on all printed and advertised promotional flyers *
		Logo on City website and social media sites (one year)
		Invitation to attend the annual City Council sponsorship recognition presentation.
Supporting Sponsor	\$2,000	Logo on all printed and advertised promotional flyers *
		Logo on City website and social media sites (one year)
		Invitation to attend the annual City Council sponsorship recognition presentation.
Assisting Sponsor	\$1,000	Logo on City website and social media sites (one year)
		Invitation to attend the annual City Council sponsorship recognition presentation.
<u>Sponsor</u>	<del>\$100 or</del>	Logo on City website and social media sites (one year)
	<del>less</del>	Thank you card will be sent to the sponsor.
	<u>Less</u> than	
	<u>\$1,000</u>	

<sup>\*</sup> Promotional materials include at least 200 11" x 17" posters and over 10,000 flyers.

<sup>\*\*</sup> There are at least 12 special events each year: 8 Concerts in the Park, 2 Movies in the Park, Annual Bonfire, Eggstravaganza.

## **Attachment C**

#### **RESOLUTION NO. 2018 -**

## RESOLUTION OF THE CITY COUNCIL OF THE CITY OF LEMON GROVE, CALIFORNIA UPDATING THE SPONSORSHIP POLICY

WHEREAS, the City relies on sponsorship funds to offset the cost of multiple special events that are free to the Lemon Grove community; and

**WHEREAS**, an update to the formal sponsorship policy created in 2014 is now needed to update best practices that have been used to solicit funds; and

**WHEREAS**, key elements of the sponsorship policy should support the vision of the City of Lemon Grove while encouraging connectivity between businesses and the community; and

**WHEREAS,** the City Council acknowledged that business sponsorships provide an effective means of generating new revenue and providing resources to support services and programs throughout the City; and

**WHEREAS**, a sponsorship policy (**Exhibit 1**) will serve as a tool for staff to solicit funding from businesses to support community oriented special events; and

**WHEREAS**, without sponsorship funds the City would not be able to provide these events for the general benefit of all residents, businesses and guests of the City of Lemon Grove.

**NOW, THEREFORE, BE IT RESOLVED** that the City Council of the City of Lemon Grove, California hereby approves the sponsorship policy (**Exhibit 1**).

/	/	/	/	/	
/	/	/	/	/	

## **Attachment C-Exhibit 1**

#### **EXHIBIT 1**

## CITY OF LEMON GROVE SPONSORSHIP POLICY

#### **PURPOSE**

The purpose of this policy is to provide guidelines to develop and maintain sponsorships that support the vision of the City of Lemon Grove with the aim of enhancing the connectivity between businesses and the greater community. This policy acknowledges that business sponsorships provide an effective means of generating new revenue and providing resources to support services and programs throughout the City.

A sponsorship represents a relationship that is agreed upon between the City and another organization, business or individual where resources are combined to complete a mutually beneficial program, event or amenity. The level of investment is equitable and agreed upon in advance and all partners receive a return on their investment.

#### **BACKGROUND**

In an effort to maintain and enhance the quality of life the City seeks ways to offset the cost of programs, events and amenities in the community. This policy has been developed to establish and guide relationships with potential sponsors who share in the City's commitment to maintain a vibrant community. The sponsorships are intended to generate revenue to fund programs, events and/or amenities, while assuring that public spaces remain inviting to the community.

Sponsorships may include, but are not limited to, the following:

- Monetary contributions to support an event, a City program or the construction / maintenance / enhancement of a City facility or amenity.
- Material contributions to support an event, a City program or the construction / maintenance / enhancement of a City facility or amenity.
- In-kind contributions from an organization specific to benefit an event, a City program or the construction / maintenance / enhancement of a City facility or amenity.

#### **POLICIES**

The City department in charge of the event, program or facility/amenity will develop sponsorship criteria specific to that project. Criteria involving individual donations valued at \$10,000 or greater shall be approved by the City Council.

An individual, organization or business may also propose a sponsorship to the City. In such cases, sponsorships valued at less than \$100 may be handled and addressed administratively by the department for whom the sponsorship is proposed. Any sponsorship valued at \$10,000 or greater shall be presented to the City Council for review and if deemed appropriate, approval.

It is the intention of the City of Lemon Grove to exercise the right to refuse any potential sponsor if that sponsor does not meet with the goals, image or interest of the City. Advertising or sponsorships will not be accepted from the following parties:

- Companies whose business is substantially derived from the sale or manufacture of tobacco, alcohol, marijuana, or firearms,
- Political campaign speech, or speech that supports or opposes or appears to support or oppose a ballot measure, initiative or refers to any candidate in public office,

## Attachment C - Exhibit 1

- Religious speech which advocates or opposes a religion or religious belief,
- Entities that practice or promote discrimination based on race, color, nationality, sexual orientation, age
  or disability, and
- Any situation where the City Manager determines there would be a conflict of interest.

Advertising submitted to the City in the course of a sponsorship agreement cannot contain the following:

- Profanity,
- Violence, racial intolerance or advocacy against any individuals, group or organization,
- Pornography, adult or mature content,
- Sales of weapons,
- · Content which promotes illegal activity or infringes on the rights of others, or
- Political candidate's messaging.

The representative of the department in contact with the sponsor will:

- Guide the sponsor through the application and submittal process, providing interpretation as needed,
- Ensure terms and timelines in the agreement are followed by the City and the sponsor, and
- Track the results of the sponsorship for the department and sponsor records.

## City of Lemon Grove Special Event Levels

Sponsorship Levels	Price	Sponsor Benefits
City Champion Sponsor	\$7,000	One 3' x 8' dedicated banner at all special events that includes the opportunity to host a company booth
		Logo on the event banner displayed at all special events **
		Logo on all printed and advertised promotional flyers *
		Logo on City website and social media sites (one year)
		Invitation to attend the annual City Council sponsorship recognition presentation.
Promoting Sponsor	\$5,000	Logo on the event banner displayed at all special events **
		Logo on all printed and advertised promotional flyers *
		Logo on City website and social media sites (one year)
		Invitation to attend the annual City Council sponsorship recognition presentation.
Supporting Sponsor	\$2,000	Logo on all printed and advertised promotional flyers *
		Logo on City website and social media sites (one year)
		Invitation to attend the annual City Council sponsorship recognition presentation.
Assisting Sponsor	\$1,000	Logo on City website and social media sites (one year)
		Invitation to attend the annual City Council sponsorship recognition presentation.
Sponsor	Less	Logo on City website and social media sites (one year)
	than \$1,000	Thank you card will be sent to the sponsor.

<sup>\*</sup> Promotional materials include at least 200 11" x 17" posters and over 10,000 flyers.

<sup>\*\*</sup> There are at least 12 special events each year: 8 Concerts in the Park, 2 Movies in the Park, Annual Bonfire, Eggstravaganza.

# LEMON GROVE SANITATION DISTRICT AGENDA ITEM SUMMARY

Item No. 1.E					
Item Title: Approve an Agreement with Mich Engineering Services for the 2018	ael Baker International to Provide Consulting -2019 Sewer CIP Project.				
Staff Contact: Mike James, Assistant City Man	ager/Public Works Director				
Recommendation:					
Adopt a resolution ( <b>Attachment B</b> ) awarding a to provide consulting engineering services for the	· · · · · · · · · · · · · · · · · · ·				
Item Summary:					
Inc. (DWE) to create a Sanitary Sewer Master Pla Plan is to serve as a planning document to evalu determine improvement needs under future build Programs (CIP) for the short-term (5 years) and	strict) contracted with Dexter Wilson Engineering, an (Master Plan) study. The purpose of the Master ate the capacity of the existing collection system, ild-out conditions, develop Capital Improvement long-term (20 years) based on those needs and on-going inspection, maintenance, and video				
approved on October 17, 2017. The Master Pla systems maintenance and repair needs. The Mastermed "Bakersfield East", which is located w	a1, 2017, was presented to the District Board and an detailed to the District and its staff the sewer ster Plan had identified the portion of the system, ithin the creek behind the residences fronting eed of immediate repair and possible relocation. Jusion to staff's recommendations.				
Fiscal Impact:					
\$341,000 is programmed in the Sanitation Distric	t Budget (16-7760).				
Environmental Review:					
Categorical Exemption, Section Mitigated Negative Declaration					
Public Information:					
	☐ Notice to property owners within 300 ft.				
☐ Notice published in local newspaper ☐ Neighborhood meeting					
Attachments:					
A. Staff Report					
3. Resolution and Exhibit					

B.C. Agreement with Exhibit

### Attachment A

#### LEMON GROVE SANITATION DISTRICT STAFF REPORT

Item No. 1.E

Mtg. Date May 1, 2018

Item Title: Approve an Agreement with Michael Baker International to Provide

**Engineering Consulting Services for the 2018-2019 Sewer CIP Project.** 

**Staff Contact:** Mike James, Assistant City Manager/Public Works Director

#### **Discussion:**

In 2016, the Lemon Grove Sanitation District (District) contracted with Dexter Wilson Engineering, Inc. (DWE) to create a Sanitary Sewer Master Plan (Master Plan) study. The final version of the Master Plan, dated August 31, 2017, was presented to the District Board and approved on October 17, 2017. Based on recommendations within the Master Plan, specifically the Executive Summary and Chapter 9, there was a need to upgrade the sewer line within the creek between the rear of properties located on Ensenada Street and the Little League fields, termed "Bakersfield East". The replacement of the sewer pipes may result in the alignment of the pipes being redirected out of the creek. On February 22, 2018, staff advertised the design project to its on-call consulting firms. On March 15, 2018, two proposals were submitted by Dudek and Michael Baker International (MBI). The selection committee reviewed the proposals and invited both firms back to present their design projects and take part in an interview. The District's selection committee would like to move forward in making the necessary repairs by contracting with MBI to provide engineering consulting services for the 2018-2019 sewer CIP project. MBI has the knowledge and experience in matters involving the District's wastewater systems and has already demonstrated a good working relationship with District staff.

At the request of staff, MBI submitted a scope of work and fee schedule on March 15, 2018 (Attachment C) to review data provided by staff and prepare recommendations for the repair and/or replacement of those segments of pipeline determined to be in need of corrective action.

MBI has offices locally and throughout southern California. MBI has worked for many cities within San Diego County performing similar work and currently is on the City's as needed consultant list. Staff has reviewed and accepted both the scope of work and fee schedule. MBI is prepared to begin work as soon as the project is awarded by the District Board. The bullet points listed below outline key elements of the scope that staff felt important to highlight.

- 1. <u>Scope of Services:</u> The scope of services provided within the proposal will include: providing area research including determination of jurisdictional boundaries and a record of survey; environmental permitting, and mitigation measures; providing the District with construction documents such as improvement plans, studies, erosion control plans, revegetation plans and specifications; provide bid and construction support services; a reimbursable budget for as-built research, postage, deliveries, and other miscellaneous expenses.
- 2. <u>Duration:</u> As this pipe segment is within an environmentally sensitive area, the research, permitting, and design will take approximately 12 months to complete from contract acceptance.
- 3. <u>Project Cost:</u> The total cost will not exceed \$341,000, which includes the project cost estimate of \$296,488 and a contingency of 15 percent for any unforeseen issues.

### **Attachment A**

#### **Conclusion:**

That the District Board adopts a resolution (**Attachment B**) approving an agreement with Michael Baker International to provide consulting engineering services for the 2018-2019 Sewer CIP Project.

### **Attachment B**

#### **RESOLUTION NO. 2018 -**

### RESOLUTION OF THE LEMON GROVE SANITATION DISTRICT AWARDING THE DESIGN CONTRACT FOR THE FISCAL YEAR 2018-2019 SEWER CIP PROJECT

**WHEREAS,** in 2016, the District contracted with Dexter Wilson Engineering, Inc. to create a Sanitary Sewer Master Plan (Master Plan) study, and

**WHEREAS**, the final draft of the Master Plan, dated August 31, 2017 was presented to the District Board and approved on October 17, 2017; and

WHEREAS, the Master Plan identified the "Bakersfield East" segment as a segment in need of repair and/or replacement due to condition; and

WHEREAS, in order to complete this evaluation in an economically efficient process, the expertise of a consulting firm that possesses the knowledge, skills and abilities to provide consulting engineering services for the repair and replacement of sewer pipes will be needed; and

**WHEREAS**, Michael Baker International was identified by District staff as a consulting firm that has a positive work experience in performing similar consulting engineering services and has a good working relationship with District staff; and

**WHEREAS,** after evaluating the proposal, District staff determined that Michael Baker International has the professional experience and competency to successfully provide consulting engineering services for the 2018-2019 Sewer CIP Project.

**NOW, THEREFORE, BE IT RESOLVED** that the District Board of the Lemon Grove Sanitation District hereby:

- 1. Awards the design contract for Fiscal Year 2018-2019 Sewer CIP Project to Michael Baker International; and
- 2. Sets the project design budget in an amount not to exceed \$341,000; and
- 3. Authorizes the District Manager or her designee to execute and manage said contract.

///// /////

# AGREEMENT BY AND BETWEEN THE LEMON GROVE SANITATION DISTRICT AND MICHAEL BAKER INTERNATIONA;

THIS AGREEMENT is approved and effective upon the date of the last signature, by and between the LEMON GROVE SANITATION DISTRICT, a municipal corporation (the "DISTRICT"), and Michael Baker International, an engineering and consulting firm (the "CONTRACTOR").

#### RECITALS

WHEREAS, the DISTRICT desires to employ a CONTRACTOR to provide Engineering Design Services for the 2018-2019 Sewer CIP Design Project (Contract # 2018-15).

WHEREAS, the DISTRICT has determined that the CONTRACTOR is a consulting engineering firm and is qualified by experience and ability to perform the services desired by the DISTRICT, and the CONTRACTOR is willing to perform such services.

NOW, THEREFORE, THE PARTIES HERETO DO MUTUALLY AGREE AS FOLLOWS:

1. <u>ENGAGEMENT OF CONTRACTOR</u>. The DISTRICT hereby agrees to engage the CONTRACTOR and the CONTRACTOR hereby agrees to perform the services hereinafter set forth in accordance with all terms and conditions contained herein.

The CONTRACTOR represents that all services required hereunder will be performed directly by the CONTRACTOR or under direct supervision of the CONTRACTOR.

2. **SCOPE OF SERVICES.** The CONTRACTOR will perform services as set forth on pages 12-15 of Exhibit "A" (Attached).

The CONTRACTOR shall be responsible for all research and reviews related to the work and shall not rely on personnel of the DISTRICT for such services, except as authorized in advance by the DISTRICT.

The DISTRICT may unilaterally, or upon request from the CONTRACTOR, from time to time reduce or increase the Scope of Services to be performed by the CONTRACTOR under this Agreement. Upon doing so, the DISTRICT and the CONTRACTOR agree to meet in good faith and confer for the purpose of negotiating a corresponding reduction or increase in the compensation associated with said change

# AGREEMENT BY AND BETWEEN THE LEMON GROVE SANITATION DISTRICT AND MICHAEL BAKER INTERNATIONAL

THIS AGREEMENT is approved and effective upon the date of the last signature, by and between the LEMON GROVE SANITATION DISTRICT, a municipal corporation (the "DISTRICT"), and Michael Baker International, an engineering and consulting firm (the "CONTRACTOR").

#### RECITALS

WHEREAS, the DISTRICT desires to employ a CONTRACTOR to provide Engineering Design Services for the 2018-2019 Sewer CIP Design Project (Contract # 2018-15).

WHEREAS, the DISTRICT has determined that the CONTRACTOR is a consulting engineering firm and is qualified by experience and ability to perform the services desired by the DISTRICT, and the CONTRACTOR is willing to perform such services.

NOW, THEREFORE, THE PARTIES HERETO DO MUTUALLY AGREE AS FOLLOWS:

1. **ENGAGEMENT OF CONTRACTOR.** The DISTRICT hereby agrees to engage the CONTRACTOR and the CONTRACTOR hereby agrees to perform the services hereinafter set forth in accordance with all terms and conditions contained herein.

The CONTRACTOR represents that all services required hereunder will be performed directly by the CONTRACTOR or under direct supervision of the CONTRACTOR.

2. <u>SCOPE OF SERVICES</u>. The CONTRACTOR will perform services as set forth on pages 12-15 of Exhibit "A" (Attached).

The CONTRACTOR shall be responsible for all research and reviews related to the work and shall not rely on personnel of the DISTRICT for such services, except as authorized in advance by the DISTRICT.

The DISTRICT may unilaterally, or upon request from the CONTRACTOR, from time to time reduce or increase the Scope of Services to be performed by the CONTRACTOR under this Agreement. Upon doing so, the DISTRICT and the CONTRACTOR agree to meet in good faith and confer for the purpose of negotiating a corresponding reduction or increase in the compensation associated with said change

in services, not to exceed the total amount of Fifteen Thousand Dollars (\$15,000) and extend time for completion by more than a total of fifteen (15) days.

#### 3. PROJECT COORDINATION AND SUPERVISION.

4. <u>COMPENSATION AND PAYMENT</u>. The compensation for the CONTRACTOR shall be based on monthly billings covering actual work performed. Billings shall include labor classifications, respective rates, hours worked and also materials, if any. The total cost for all work described on page 16 of Exhibit "A" shall not exceed two hundred ninety-nine thousand one hundred fifty-eight dollars (\$296,488.00) (the Base amount) without prior written authorization from the DISTRICT Engineer. Monthly invoices will be processed for payment and remitted within thirty (30) days from receipt of invoice, provided that work is accomplished consistent with Exhibit "A" as determined by and in the sole discretion of the DISTRICT.

The CONTRACTOR shall maintain all books, documents, papers, employee time sheets, accounting records, and other evidence pertaining to costs incurred and shall make such materials available at its office at all reasonable times during the term of this Agreement and for three (3) years from the date of final payment under this Agreement, for inspection by the DISTRICT and for furnishing of copies to the DISTRICT, if requested.

- 5. **LENGTH OF AGREEMENT.** This agreement will last twenty (20) months from the approved and executed date or until all work has been completed by the CONTRACTOR and accept by the DISTRICT, which even occurs first.
- 6. <u>DISPOSITION AND OWNERSHIP OF DOCUMENTS</u>. The Memoranda, Reports, Maps, Drawings, Plans, Specifications and other documents prepared by the CONTRACTOR for this Project, whether paper or electronic, shall become the property of the DISTRICT for use with respect to this Project, and shall be turned over to the DISTRICT upon completion of the Project, or any phase thereof, as contemplated by this Agreement.

Contemporaneously with the transfer of documents, the CONTRACTOR hereby assigns to the DISTRICT and CONTRACTOR thereby expressly waives and disclaims, any copyright in, and the right to reproduce, all written material, drawings, plans, specifications or other work prepared under this agreement, except upon the DISTRICT's prior authorization regarding reproduction, which authorization shall not be unreasonably withheld. The CONTRACTOR shall, upon request of the DISTRICT, execute any further document(s) necessary to further effectuate this waiver and disclaimer.

The CONTRACTOR agrees that the DISTRICT may use, reuse, alter, reproduce, modify, assign, transfer, or in any other way, medium or method utilize the CONTRACTOR's written work product for the DISTRICT's purposes, and the CONTRACTOR expressly waives and disclaims any residual rights granted to it by Civil Code Sections 980 through 989 relating to intellectual property and artistic works.

Any modification or reuse by the DISTRICT of documents, drawings or specifications prepared by the CONTRACTOR shall relieve the CONTRACTOR from liability under Section 14 but only with respect to the effect of the modification or reuse by the DISTRICT, or for any liability to the DISTRICT should the documents be used by the DISTRICT for some project other than what was expressly agreed upon within the Scope of this project, unless otherwise mutually agreed.

7. <u>INDEPENDENT CONTRACTOR</u>. Both parties hereto in the performance of this Agreement will be acting in an independent capacity and not as agents, employees, partners or joint ventures with one another. Neither the CONTRACTOR nor the CONTRACTOR'S employees are employees of the DISTRICT and are not entitled to any of the rights, benefits, or privileges of the DISTRICT's employees, including but not limited to retirement, medical, unemployment, or workers' compensation insurance.

This Agreement contemplates the personal services of the CONTRACTOR and the CONTRACTOR's employees, and it is recognized by the parties that a substantial inducement to the DISTRICT for entering into this Agreement was, and is, the professional reputation and competence of the CONTRACTOR and its employees. Neither this Agreement nor any interest herein may be assigned by the CONTRACTOR without the prior written consent of the DISTRICT. Nothing herein contained is intended to prevent the CONTRACTOR from employing or hiring as many employees, or subcontractors, as the CONTRACTOR may deem necessary for the proper and efficient performance of this Agreement. All agreements by CONTRACTOR with its subcontractor(s) shall require the subcontractor to adhere to the applicable terms of this Agreement.

- 8. <u>CONTROL</u>. Neither the DISTRICT nor its officers, agents or employees shall have any control over the conduct of the CONTRACTOR or any of the CONTRACTOR's employees except as herein set forth, and the CONTRACTOR expressly agrees not to represent that the CONTRACTOR or the CONTRACTOR's agents, servants, or employees are in any manner agents, servants or employees of the DISTRICT, it being understood that the CONTRACTOR, its agents, servants, and employees are as to the DISTRICT wholly independent contractors and that the CONTRACTOR's obligations to the DISTRICT are solely such as are prescribed by this Agreement.
- 9. <u>COMPLIANCE WITH APPLICABLE LAW.</u> The CONTRACTOR, in the performance of the services to be provided herein, shall comply with all applicable State and Federal statutes and regulations, and all applicable ordinances, rules and

regulations of the LEMON GROVE SANITATION DISTRICT, whether now in force or subsequently enacted. The CONTRACTOR, and each of its subcontractors, shall obtain and maintain a current CITY OF LEMON GROVE business license prior to and during performance of any work pursuant to this Agreement.

10. <u>LICENSES, PERMITS, ETC.</u> The CONTRACTOR represents and covenants that it has all licenses, permits, qualifications, and approvals of whatever nature that are legally required to practice its profession. The CONTRACTOR represents and covenants that the CONTRACTOR shall, at its sole cost and expense, keep in effect at all times during the term of this Agreement, any license, permit, or approval which is legally required for the CONTRACTOR to practice its profession.

#### 11. STANDARD OF CARE.

- A. The CONTRACTOR, in performing any services under this Agreement, shall perform in a manner consistent with that level of care and skill ordinarily exercised by members of the CONTRACTOR'S trade or profession currently practicing under similar conditions and in similar locations. The CONTRACTOR shall take all special precautions necessary to protect the CONTRACTOR's employees and members of the public from risk of harm arising out of the nature of the work and/or the conditions of the work site.
- B. Unless disclosed in writing prior to the date of this agreement, the CONTRACTOR warrants to the DISTRICT that it is not now, nor has it for the five (5) years preceding, been debarred by a governmental agency or involved in debarment, arbitration or litigation proceedings concerning the CONTRACTOR's professional performance or the furnishing of materials or services relating thereto.
- C. The CONTRACTOR is responsible for identifying any unique products, treatments, processes or materials whose availability is critical to the success of the project the CONTRACTOR has been retained to perform, within the time requirements of the DISTRICT, or, when no time is specified, then within a commercially reasonable time. Accordingly, unless the CONTRACTOR has notified the DISTRICT otherwise, the CONTRACTOR warrants that all products, materials, processes or treatments identified in the project documents prepared for the DISTRICT are reasonably commercially available. Any failure by the CONTRACTOR to use due diligence under this sub-paragraph will render the CONTRACTOR liable to the DISTRICT for any increased costs that result from the DISTRICT's later inability to obtain the specified items or any reasonable substitute within a price range that allows for project completion in the time frame specified or, when not specified, then within a commercially reasonable time.
- 12. <u>NON-DISCRIMINATION PROVISIONS</u>. The CONTRACTOR shall not discriminate against any employee or applicant for employment because of age, race, color, ancestry, religion, sex, sexual orientation, marital status, national origin, physical handicap, or medical condition. The CONTRACTOR will take positive action to insure that applicants are employed without regard to their age, race, color, ancestry, religion, sex, sexual orientation, marital status, national origin, physical handicap, or medical condition. Such action shall include but not be limited to the following: employment, upgrading, demotion, transfer, recruitment or recruitment advertising,

layoff or termination, rates of pay or other forms of compensation, and selection for training, including apprenticeship. The CONTRACTOR agrees to post in conspicuous places available to employees and applicants for employment any notices provided by the DISTRICT setting forth the provisions of this non-discrimination clause.

13. **CONFIDENTIAL INFORMATION.** The DISTRICT may from time to time communicate to the CONTRACTOR certain confidential information to enable the CONTRACTOR to effectively perform the services to be provided herein. The CONTRACTOR shall treat all such information as confidential and shall not disclose any part thereof without the prior written consent of the DISTRICT. The CONTRACTOR shall limit the use and circulation of such information, even within its own organization, to the extent necessary to perform the services to be provided herein. The foregoing obligation of this Section 13, however, shall not apply to any part of the information that (i) has been disclosed in publicly available sources of information; (ii) is, through no fault of the CONTRACTOR, hereafter disclosed in publicly available sources of information; (iii) is already in the possession of the CONTRACTOR without any obligation of confidentiality; (iv) has been or is hereafter rightfully disclosed to the CONTRACTOR by a third party, but only to the extent that the use or disclosure thereof has been or is rightfully authorized by that third party; or (v) is disclosed according to law or court order.

The CONTRACTOR shall not disclose any reports, recommendations, conclusions or other results of the services or the existence of the subject matter of this Agreement without the prior written consent of the DISTRICT. In its performance hereunder, the CONTRACTOR shall comply with all legal obligations it may now or hereafter have respecting the information or other property of any other person, firm or corporation.

CONTRACTOR shall be liable to the DISTRICT for any damages caused by breach of this condition, pursuant to the provisions of Section 14.

shall indemnify, defend, and hold harmless the DISTRICT, and its officers, officials, agents and employees from any and all claims, demands, costs or liability that arise out of, pertain to, or relate to the negligence, recklessness, or willful misconduct of CONSULTANT, its employees, agents, and subcontractors in the performance of services under this Agreement. CONTRACTOR's duty to indemnify under this section shall not include liability for damages for death or bodily injury to persons, injury to property, or other loss, damage or expense arising from the sole negligence or willful misconduct by the DISTRICT or its elected officials, officers, agents, and employees. CONTRACTOR's indemnification obligations shall not be limited by the insurance provisions of this Agreement. The DISTRICT AND CONTRACTOR expressly agree that any payment, attorney's fees, costs or expense the DISTRICT incurs or makes to or on behalf of an injured employee under the DISTRICT 's self-administered workers' compensation is included as a loss, expense, or cost for the purposes of this section, and that this section will survive the expiration or early termination of this Agreement.

- workers' compensation. The Contractor shall comply with all of the provisions of the Workers' Compensation Insurance and Safety Acts of the State of California, the applicable provisions of Division 4 and 5 of the California Government Code and all amendments thereto; and all similar state or Federal acts or laws applicable; and shall indemnify, and hold harmless the DISTRICT and its officers, and employees from and against all claims, demands, payments, suits, actions, proceedings and judgments of every nature and description, including reasonable attorney's fees and defense costs presented, brought or recovered against the DISTRICT or its officers, employees, or volunteers, for or on account of any liability under any of said acts which may be incurred by reason of any work to be performed by the CONTRACTOR under this Agreement.
- 16. **INSURANCE.** The CONTRACTOR, at its sole cost and expense, shall purchase and maintain, and shall require its subcontractors, when applicable, to purchase and maintain throughout the term of this agreement, the following insurance policies:
- A. If checked, Professional Liability Insurance (errors and omissions) with minimum limits of \$1,000,000 per occurrence.
- B. Automobile insurance covering all bodily injury and property damage incurred during the performance of this Agreement, with a minimum coverage of \$1,000,000 combined single limit per accident. Such automobile insurance shall include non-owned vehicles.
- C. Comprehensive general liability insurance, with minimum limits of \$1,000,000 combined single limit per occurrence, covering all bodily injury and property damage arising out of its operation under this Agreement.
- D. Workers' compensation insurance covering all of CONTRACTOR's employees.
- E. The aforesaid policies shall constitute primary insurance as to the DISTRICT, its officers, employees, and volunteers, so that any other policies held by the DISTRICT shall not contribute to any loss under said insurance. Said policies shall provide for thirty (30) days prior written notice to the DISTRICT of cancellation or material change.
- F. Said policies, except for the professional liability and worker's compensation policies, shall name the DISTRICT and its officers, agents and employees as additional insured.
- G. If required insurance coverage is provided on a "claims made" rather than "occurrence" form, the CONTRACTOR shall maintain such insurance coverage for three years after expiration of the term (and any extensions) of this Agreement.
- H. Any aggregate insurance limits must apply solely to this Agreement.
- I. Insurance shall be written with only California admitted companies which hold a current policy holder's alphabetic and financial size category rating of not less than A VIII according to the current Best's Key Rating Guide, or a company equal financial stability that is approved by the DISTRICT.
- J. This Agreement shall not take effect until certificate(s) or other sufficient proof that these insurance provisions have been complied with, are filed with

and approved by the DISTRICT. If the CONTRACTOR does not keep all of such insurance policies in full force and effect at all times during the terms of this Agreement, the DISTRICT may elect to treat the failure to maintain the requisite insurance as a breach of this Agreement and terminate the Agreement as provided herein.

17. **LEGAL FEES.** If any party brings a suit or action against the other party arising from any breach of any of the covenants or agreements or any inaccuracies in any of the representations and warranties on the part of the other party arising out of this Agreement, then in that event, the prevailing party in such action or dispute, whether by final judgment or out-of-court settlement, shall be entitled to have and recover of and from the other party all reasonable costs and expenses of suit, including reasonable attorneys' fees.

For purposes of determining who is to be considered the prevailing party, it is stipulated that attorney's fees incurred in the prosecution or defense of the action or suit shall not be considered in determining the amount of the judgment or award. Attorney's fees to the prevailing party if other than the DISTRICT shall, in addition, be limited to the amount of attorney's fees incurred by the DISTRICT in its prosecution or defense of the action, irrespective of the actual amount of attorney's fees incurred by the prevailing party.

- 18. <u>MEDIATION/ARBITRATION</u>. If a dispute arises out of or relates to this Agreement, or the breach thereof, the parties agree first to try, in good faith, to settle the dispute by mutual negotiation between the principles, and failing that through nonbinding mediation in San Diego, California, in accordance with the Commercial Mediation Rules of the American Arbitration Association (the "AAA"). The costs of mediation shall be borne equally by the parties.
- 19. **TERMINATION.** A. This Agreement may be terminated with or without cause by the DISTRICT. Termination without cause shall be effective only upon 30-day's written notice to the CONTRACTOR. During said 30-day period the CONTRACTOR shall perform all services in accordance with this Agreement. The Contractor may terminate this agreement upon thirty (30) days prior notice in the event of a continuing and material breach by the DISTRICT of its obligations under this Agreement including but not limited to payment of invoices.
- B. This Agreement may also be terminated immediately by the DISTRICT for cause in the event of a material breach of this Agreement that is not cured to the DISTRICT's satisfaction within a ten (10) day prior cure period, or material misrepresentation by the CONTRACTOR in connection with the formation of this Agreement or the performance of services, or the failure to perform services as directed by the DISTRICT.
- C. Termination with or without cause shall be effected by delivery of written Notice of Termination to the CONTRACTOR as provided for herein.
- D. In the event of termination, all finished or unfinished Memoranda Reports, Maps, Drawings, Plans, Specifications and other documents prepared by the CONTRACTOR, whether paper or electronic, shall immediately become the property of and be delivered to the DISTRICT, and the CONTRACTOR shall be entitled to receive just and equitable compensation for any work satisfactorily completed on such

documents and other materials up to the effective date of the Notice of Termination, not to exceed the amounts payable hereunder, and less any damages caused the DISTRICT by the CONTRACTOR's breach, if any. Thereafter, ownership of said written material shall vest in the DISTRICT all rights set forth in Section 6.

- E. The DISTRICT further reserves the right to immediately terminate this Agreement upon: (1) the filing of a petition in bankruptcy affecting the CONTRACTOR; (2) a reorganization of the CONTRACTOR for the benefit of creditors; or (3) a business reorganization, change in business name or change in business status of the CONTRACTOR.
- All notices or other communications required or 20. NOTICES. permitted hereunder shall be in writing, and shall be personally delivered; or sent by overnight mail (Federal Express or the like); or sent by registered or certified mail, postage prepaid, return receipt requested; or sent by ordinary mail, postage prepaid; or telegraphed or cabled; or delivered or sent by telex, telecopy, facsimile or fax; and shall be deemed received upon the earlier of (i) if personally delivered, the date of delivery to the address of the person to receive such notice, (ii) if sent by overnight mail, the business day following its deposit in such overnight mail facility, (iii) if mailed by registered, certified or ordinary mail, five (5) days (ten (10) days if the address is outside the State of California) after the date of deposit in a post office, mailbox, mail chute, or other like facility regularly maintained by the United States Postal Service, (iv) if given by telegraph or cable, when delivered to the telegraph company with charges prepaid, or (v) if given by telex, telecopy, facsimile or fax, when sent. Any notice, request, demand, direction or other communication delivered or sent as specified above shall be directed to the following persons:

To the DISTRICT: Lydia Romero, District Manager

Lemon Grove Sanitation District

3232 Main Street

Lemon Grove, CA 91945-1701

To the CONTRACTOR: Carlos Mendoza

Michael Baker International 9755 Clairemont Mesa Boulevard San Diego, CA 92124-1333

Notice of change of address shall be given by written notice in the manner specified in this Section. Rejection or other refusal to accept or the inability to deliver because of changed address of which no notice was given shall be deemed to constitute receipt of the notice, demand, request or communication sent. Any notice, request, demand, direction or other communication sent by cable, telex, telecopy, facsimile or fax must be confirmed within forty-eight (48) hours by letter mailed or delivered as specified in this Section.

21. <u>CONFLICT OF INTEREST AND POLITICAL REFORM ACT</u>
<u>OBLIGATIONS.</u> During the term of this Agreement, the CONTRACTOR shall not

perform services of any kind for any person or entity whose interests conflict in any way with those of the LEMON GROVE SANITATION DISTRICT. The CONTRACTOR also agrees not to specify any product, treatment, process or material for the project in which the CONTRACTOR has a material financial interest, either direct or indirect, without first notifying the DISTRICT of that fact. The CONTRACTOR shall at all times comply with the terms of the Political Reform Act and the Lemon Grove Conflict of Interest Code. The CONTRACTOR shall immediately disqualify itself and shall not use its official position to influence in any way any matter coming before the DISTRICT in which the CONTRACTOR has a financial interest as defined in Government Code Section 87103. The CONTRACTOR represents that it has no knowledge of any financial interests that would require it to disqualify itself from any matter on which it might perform services for the DISTRICT.

☐ If checked, the CONTRACTOR shall comply with all of the reporting requirements of the Political Reform Act and the LEMON GROVE SANITATION DISTRICT Conflict of Interest Code. Specifically, the CONTRACTOR shall:

- 1. Go to www.fppc.ca.gov
- 2. Download the Form 700: Statement of Economic Interests
- 3. Completely fill out the form
- 4. Submit the form to the Public Works Department with the signed contracts.

The CONTRACTOR shall be strictly liable to the DISTRICT for all damages, costs or expenses the DISTRICT may suffer by virtue of any violation of this Paragraph 21 by the CONTRACTOR.

#### 22. MISCELLANEOUS PROVISIONS.

- A. Computation of Time Periods. If any date or time period provided for in this Agreement is or ends on a Saturday, Sunday or federal, state or legal holiday, then such date shall automatically be extended until 5:00 p.m. Pacific Time of the next day which is not a Saturday, Sunday or federal, state or legal holiday.
- B. Counterparts. This Agreement may be executed in multiple counterparts, each of which shall be deemed an original, but all of which, together, shall constitute but one and the same instrument.
- C. Captions. Any captions to, or headings of, the sections or subsections of this Agreement are solely for the convenience of the parties hereto, are not a part of this Agreement, and shall not be used for the interpretation or determination of the validity of this Agreement or any provision hereof.
- D. No Obligations to Third Parties. Except as otherwise expressly provided herein, the execution and delivery of this Agreement shall not be deemed to confer any rights upon, or obligate any of the parties hereto, to any person or entity other than the parties hereto.
- E. Exhibits and Schedules. The Exhibits and Schedules attached hereto are hereby incorporated herein by this reference for all purposes.

- F. Amendment to this Agreement. The terms of this Agreement may not be modified or amended except by an instrument in writing executed by each of the parties hereto.
- G. Waiver. The waiver or failure to enforce any provision of this Agreement shall not operate as a waiver of any future breach of any such provision or any other provision hereof.
- H. Applicable Law. This Agreement shall be governed by and construed in accordance with the laws of the State of California.
- I. Entire Agreement. This Agreement supersedes any prior agreements, negotiations and communications, oral or written, and contains the entire agreement between the parties as to the subject matter hereof. No subsequent agreement, representation, or promise made by either party hereto, or by or to an employee, officer, agent or representative of any party hereto shall be of any effect unless it is in writing and executed by the party to be bound thereby.
- J. Successors and Assigns. This Agreement shall be binding upon and shall inure to the benefit of the successors and assigns of the parties hereto.
- K. Construction. The parties acknowledge and agree that (i) each party is of equal bargaining strength, (ii) each party has actively participated in the drafting, preparation and negotiation of this Agreement, (iii) each such party has consulted with or has had the opportunity to consult with its own, independent counsel and such other professional advisors as such party has deemed appropriate, relative to any and all matters contemplated under this Agreement, (iv) each party and such party's counsel and advisors have reviewed this Agreement, (v) each party has agreed to enter into this Agreement following such review and the rendering of such advice, and (vi) any rule or construction to the effect that ambiguities are to be resolved against the drafting party shall not apply in the interpretation of this Agreement, or any portions hereof, or any amendments hereto.

IN WITNESS WHEREOF, the parties hereto have executed this Agreement on the date and year first above written.

<u>LEN</u>	ION GROVE SANITATION DISTRICT	(Cor <sub>l</sub> (Part	HAEL BAKER INTERNATIONAL poration – signatures of two corporate officers) prership – one signature) proprietorship – one signature)
Ву:	Lydia Romero	Ву:	(Name)
	<u>District Manager</u> (Title)		(Title)
	(Date)		(Date)
			(Name)
			(Title)
			(Date)
	APPRO	VED AS	TO FORM:
Ву:	James Lough	Ву:	(Name)
	District Attorney (Title)		(Title)
	(Date)		(Date)

#### Exhibit 'A'

2018/2019 Sewer Replacement and

Maintenance Project

Contract No. 2018-15

#### SCOPE OF WORK

If selected by the Lemon Grove Sanitation District (District), the Consultant shall at minimum perform the following tasks, defined further in the Detailed Scope of Work later in the text.

- Task 1.0 Project Coordination
- Task 2.0 Area Research and Field Surveying
- Task 3.0 Environmental Analysis/Documentation/Permitting and Conceptual **Engineering Design Concepts**
- Task 4.0 60%, 90%, 100% PS&E
- Task 5.0 Construction Bidding Phase
- Task 6.0 Construction Phase
- Task 7.0 Project Close-out

#### DETAILED SCOPE OF WORK

The scope of work for the 2018/2019 Sewer Replacement and Maintenance Project will be divided into seven (7) tasks outlined as follows:

#### Task 1.0 Project Coordination

- 1.1 Attend a project "kick-off" meeting with the District staff to confirm the scope of work.
- 1.2 Provide the necessary project coordination, project administration, and project accounting duties to support the project Tasks
- 1.3 Prepare a Project Schedule by way of Gantt Chart. Provide an estimated completion of the project and include milestones.
- 1.4 Provide coordination in the development of design and construction schedules, plans, specifications, cost estimates, and bid documents with the Lemon Grove Sanitation District and attend up to one (1) kick-off meeting, (1) preliminary meeting, two (2) meetings to discuss environmental aspects and engineering conceptual design of the project, two (2) meetings with District staff and sub-consultants after 60% plan submittal, and one (1) close out meetings with District staff in order to complete the project.
- 1.5 Coordinate project design with San Diego Gas & Electric Company (SDG&E), AT&T, Cox Communications, Helix Water District (HWD), and other appropriate jurisdictions and/or agencies for preliminary approval and approvals of final construction documents.
- 1.6 Preparing and deliver necessary submittals and addressing submittal review comments, attending and preparing meeting minutes for meetings attended.
- 1.7 Participate in two (2) site walk-throughs with District staff, property owners, public utilities, environmental agencies, and/or representatives.

#### Task 2.0 Area Research and Field Surveying

- 2.1 Establish survey control, locate existing benchmarks, determine the limits of the existing public right-of-way, property lines and sewer easements within the project limits for design purposes. Set benchmarks as required to establish horizontal and vertical controls within the project limits. Construction staking will not be included as part of this project.
- 2.2 Prepare existing ground topography and design field surveys to locate facilities that will be impacted by the project.
- 2.3 Prepare base map and conceptual exhibit on a 'D' size sheet showing existing topography and right-of-way impacts within the project limits.

  2.4 Establish environmental and jurisdictional boundaries and determine required permitting,
- necessary studies, and requirements to perform work within said boundaries.

1 | Page

2018/2019 Sewer Replacement and

Maintenance Project

Contract No. 2018-15

- 2.5 Work with City staff and prepare easement plats and legal description exhibits of affected properties for future maintenance and access purposes. City will provide Title Reports.
- 2.6 File Record of Survey with County Surveyor's Office where property lines have not been established on recorded maps. Effort does not include filing and recording fees.

#### Task 3.0 Environmental Analysis/Documentation/Permitting and Conceptual Engineering **Design Concepts**

- 3.1 Perform geotechnical site investigation and provide the City with a Geotechnical Report which includes the following: 3.1.1 Site geology, surface and subsurface soil classifications and conditions

  - 3.1.2 Recommendations for trenching and shoring
  - 3.1.3 Presence of groundwater or lack thereof
  - 3.1.4 Recommendations for bedding, trench backfill, and compaction efforts (lifts, relative compaction, inspection, etc.)
  - 3.1.5 Recommendations for excavating in environmentally sensitive areas
- 3.2 Provide for the District the following studies and reports detailing recommendations for the construction and design phases of this project:

  - 3.2.1 Geotechnical Report
    3.2.2 Environmental Impact Assessment
  - Hydrology Study -Calculations anticipate approximately four basins, with normal depth channel and culvert sizing calculations for road crossings, plus a qualitative fluvial geomorphology discussion.
  - 3.2.4 Determination of whether a Water Pollution Control Plan (WPCP) is sufficient or if a Storm Water Pollution Prevention Plan (SWPPP) is required.
  - 3.2.5 Revegetation plan Biological Surveys
- 3.3 Provide the District with environmental and engineering recommendations for the process of replacing the sewer pipes
- 3.4 Determine the viability and alternatives of removing the sewer pipes out of the earthen channel.
- 3.5 Conceptual Engineering Design
  - 3.5.1 Prepare 30% conceptual engineering exhibits showing sewer relocation or rehabilitation alternatives
- 3.5.2 Prepare preliminary Engineer's Cost Estimates
  3.6 Prepare a Draft Mitigated Negative Declaration (MND) for District and public review. Address all comments and issue Final MND.
  - 3.6.1 Draft for City review and revisions to the MND
  - 3.6.2 Issue MND for public review
  - 3.6.3 Address responses to comments from public review 3.6.4 Final MND preparation
- 3.7 Obtain permits from the necessary agencies if necessary which may include but are not limited to:
  - 3.7.1 401, San Diego Regional Water Quality Control Board
  - 3.7.2 402, Army Corps of Engineers
  - 3.7.3 Streambed Alteration Agreement, California Department of Fish and Wildlife
- 3.8 Any additional environmental items deemed necessary to permit and construct the project

#### Task 4.0 60%, 90%, 100% PS&E

4.1 Prepare and process with the District Engineering Plans, Specifications and Estimates for review at the 60%, 90% and 100% plan stage. The construction documents shall be based on the exhibit, walk-throughs, and discussions with District staff, private landowners, utility agencies, and jurisdictional authorities. The construction documents shall be sufficiently

2018/2019 Sewer Replacement and

Maintenance Project

Contract No. 2018-15

developed to provide enough information as to the extent and detail of the proposed improvements to be processed though the District. The construction document shall contain all elements necessary to be bid though public process using the latest applicable standards and implemented by the contractor. The construction drawings shall be at 1inch equal to 20-feet (1" = 20') on 'D' size sheets. Included will be processing and addressing comments and corrections issued by District staff.

4.2 Construction documents shall include, but not limited to:

- - Demolition/abandonment plans for the existing sewer alignment.
  - 4.2.2 Improvement Plans showing sewer pipeline removal and replacement, grading and improvements for the proposed access roads
  - 4.2.3 Erosion Control Plans and Project SWPPP
  - Project Specifications
  - 4.2.5 Prepare up to eight (8) sewer easement documents (plats and legal descriptions) for the relocated sewer line. City to provide Title Reports.
  - 4.2.6 Retaining wall plans to be designed per standard drawings for structural design.
- 4.3 Meet with District staff when necessary to discuss comments or areas of concern.
- 4.4 Submit cost estimates for each respective submittal to the District.
- 4.5 Submit construction documents to other agencies as necessary for review and approvals.
- 4.6 Address comments that may arise from the District and utility agencies or other jurisdictions.

#### Task 5.0 Construction Bidding Phase

- 5.1 Attend one (1) pre-bid and one (1) pre-construction meeting.
- 5.2 Prepare contract addenda(um) as necessary to assure the contract plans and specifications cover any issues raised during the pre-bid meeting.

#### Task 6.0 Construction Phase

- 6.1 Respond to Requests for Information (RFI's) by District Staff either by site visit or other
- means of communication deemed acceptable by the District.

  6.2 Perform up to three (3) periodic site visits to monitor the progress of construction and to
- 6.3 Attend meetings in the field to resolve design/construction inspection issues
- 6.4 Assist District staff in reviewing, processing, and approving of Change Orders.

#### Task 7.0 Project Close-Out

- 7.1 Prepare as-built drawings based upon the Contractor's red line drawings. Modify the original District mylars to represent the as-built condition.
- 7.2 Prepare final construction project completion documentation as necessary for third party agencies.

#### Task 8.0 Miscellaneous

8.1 Miscellaneous services as may be requested and authorized by City staff.

#### Assumptions and Exclusions

- Work not specifically identified is generally excluded.
- The fee for this scope of work is based upon an assumption that adequate and accessible boundary monumentation exists from the record maps in the immediate project vicinity to control this boundary survey. If it is determined that adequate and accessible boundary monumentation does not exist then a contract amendment will be required.

3 | Page

#### 2018/2019 Sewer Replacement and Maintenance Project

Contract No. 2018-15

- Owner shall provide a recent title report and all supporting documents including vesting deeds and all exception item documents for the site.
- Owner is responsible for all filing and recording fees for the Record of Survey. Estimated at \$600-700 depending on number of sheets.
- The schedule is developed based on successful negotiation with property owners based on our
  past experience. If condemnation becomes necessary, additional time will be needed in the
  schedule. Support for easements is limited to plats and legals for use by the City.
- Bid and construction support services are limited to the limit of effort included for these items, since they are controlled by the contractor, site conditions, and other factors outside of MBI control.

4 | Page

81,830	SD		Ī	Ī	Ĺ		L			Ī	ľ	İ	3	2	f	F	4.5 Comment Resolution Meeting
88,300	SO									0	37	%	10	2			4.7 Construction Documents
548,160	SD											1X1	X0 S0	ZD CK	2		41 PS&E
						000											T3854 %60% 50% 100% 1285E
SUBTOTAL THROUGH BDR excluding 2.1a, 2.5, 3.7, 3.8, and enviro studies for 3.2 S173,788	s for 3.2	ro studies	and envi	3.7, 3.8,	.1a, 2.5,	luding 2.	BDR exc	ROUGH	IL TVI	SUBTO							
\$138,161	81,017	SD	1 SO	\$10.174	8600	\$16,275	\$47,530	\$24,915	\$0	0 50	3770	56,800	30 SS-600	4D \$23,460	\$0 \$9,740		Subscatal (B)
816					30	155	2008	151	0	4 D		(0)	17 3	12	0		Sudicated Human
\$13,250	SU			Ī	65	13	10	8					ab.	1	1	1	3.7 Thad I berry I bemartaing (401, 402, 1601)
\$40,620	Sto		I			100	168	ŧ		İ		N/ Ou	10			ı	S.6 MAND
515,800	8		Ī							Ī		Ī	ĺ	100		t	4 4 Libergen Alternatures (mortuges BLIR)
\$1,640	S		ĺ							İ	ĺ		20	7	İ	İ	4.5 Enterormental and Engineering Recommendations
S8,700	S					20		40		Ī		Ī		T	F	Ī	3.2.6 Biological Streets
52,640	SO							16				T		t			3.2.5 Revegetation Plan (drafting effort includeed in drawings)
\$720	SO									45				F			3/2.4 Water Pollutions Central Plan Assessment (WPCP or SWEPP)
59,900	So											0	30 70	10			3.2.3 Findridgey Shudy
\$14,700	SO			Ī		20	8			Ī	Ī	T		F	F	T	3.22 Environmental Impact Assessment
52.539	\$231			\$2.300										T		T	3.2.1 Geoschnical Report
\$10	Si																4.7 Studies and Regards
NE 633	\$787		ľ	37,866						Ī	Ī	T	Ī	T	İ	T	5.1 (Septechnical Site Investigation
																Ħ	Task 3.0 Environmental Permitting and Conceptual Design
		I	П						-1	П			1			1	
8/22/7	3377	GS.	34-163	88	SD	\$870	(K   12	(R2.15	312 525	513	30	NO.	2962	Service Co.	CC 5 18 (HS	Ï	Sidecotal (S)
MACCIE	8		Ī	Ī		.0	kg.	×	9	144		×		2	b	1	2.3 Eastment (Jacobs Legal Descriptions (3 across / purces) National House 1
\$3.280	SS		T	Ī			00	00			T	T	t	t	t	t	2.4 Jerudictional Boundary Determination
\$2,000	SO											00	A	2			2.3 Base Mapping and Conceptual Edubit
\$6.692	\$347		\$3,465						12					H	H	H	2.2 Design Survey
\$4.490	So			Ī						27	1	1	1	12	1	1	2.1s Record of Survey (additional rask)
598.88	8								39					12		1	2.1 Survey Control and Penchanaks
																t	Tack 10 Area Research and Field Surveying
\$27,020	\$400	\$4,000	ol so	æ	\$600	85	89	\$9,240	20	00 00	\$360	90	\$240	20 \$6,000	60 \$5,720	= S460	Subsoral (%)
136					02	0	0	56	0	0	9	2	8	36	10		Subrotal Hours =
\$3.620	SO		Ī	Ī		0	0	4				T	69	69	T	t	1.7 Site Walks (2 total)
\$0	SO																16 1.1 and 1.4)
			Ī	Ī						Ī	T	ľ	ľ	†	1	†	Comment Responses (see Tasks 3 and 4) and Meeting Minutes (in Tasks
55,540	\$400	\$4,000			09			į		Ī	T	2		1	-	1	1.5 Utility Coordination (Pothsting added)
52,000	3 8		I	Ī				5		T	Ī	T	9 00	44		t	1.5 Project Schedule
\$9.240	So							8		T	Ī	T		113		T	1.2 Project Coordination, Administration, and Accounting
\$1,860	30									2			4.	2	2	Ī	1.1 Kick-off ideeing
										10			510)	30			Task 1.0 Project Coordination
														Ì			
Subtotals	10 00%	A	G	IS.	\$75	2002	\$1.9	400	\$240	\$130	\$130	\$100	\$120	\$150	5220	\$230	Tutal Subtack
	futerings												T	T	T	T	INTERNATIONAL
		Polising	Aeral Magging Neough	SVXII C#0	Admin	GIS/ Suvaullads	Staff Sounday	Biologue Natural Resource Nyernaleds	Survey Party (organis)	Mapping (wg rate)	Starrowales	Call York	St. CADD	¥	ž	R.	Michael Baker
		Sub Consultants	Sub Co.	ľ	Admin	B	Environmental	En	Survey	Su			Xesign	1	1	T	MICHAEL BAKER LABOR
				1												1	

Lemon Grove Sanitation District 018/2019 Sewer Replacement and Maintenance Project Fe

Page '

\$296,488	GRAND TOTAL	GRAN															
\$8,000	TS (ODC)	IRECT COS	REPRODUCTION AND OTHER DIRECT COSTS (ODC)	CCHON A	REPROD												
\$10,000																	8.1 Miscellaneous Services
																	Task 8.0 Wiscellamous (T&M)
S278,488	TOTAL	1.4%	1.2%	3.7%	1%	9%	15%	12%	3%	7%	6 1%	6 13%	6 10%	20%	7%	550	Percentage of Time Allocated by hours (by fee for subs) =
	\$1.764	\$4,000	\$3,465	17.013	\$1,950	\$17.115	\$38,640	\$35,475	\$12325	0 319,950	54,680	0 \$23,600	0 \$21.240	0 \$54.150	\$29,040	5920	Total (3) by Classification =
1,500					26	III	276	21.5	51	111	9	7 24	1 177	0 86	140		Total Hours by Classification
85,170	6	SO	No	90	Si	×	30	36	\$10	SO	30	\$2,500	5840	\$600	NEN	30	Subsectal (3) =
43	L				0	0	0	a	0	0		7/	-	Γ			Subcoal Hours =
N1,720	8											34					7.2 Third Party Compiletion Document
83,340	85										7	3 22	2	2			71 As-Paris
									3						2		Tank 7.0 Project Chose-Out
85,950	Xi.	SO	DX	\$43	NO.	No.	\$0	30	Sto	D NO	30	O.	0 \$0	85	DESK C	30	Subtotal (\$) =
38					0	0	0	0	0	0		0	4	4 34		0	Subtotal Hours =
\$1.640	SO												00	2			6.4 Change Orders
\$1,350	8												49				63 Fuld Meetings
\$1,350	\$6												90	9			6.2 Site Visits (3 total)
\$1.640	So												00	10			61 RETS
		2000															Task 6.0 Construction Phase (T&M)
33,500	8	30	30	50	NO.	30	ot	36	30	0	04	0	90	0 33,500	30	ot	Suecest (3) =
3				3	0	3 0	0	0		Γ		Γ		Т	Ī		Subtotal Hours =
\$2,400	S												G,	16			5.2 Contract Addends(um)
\$200	SO												6				5.1 Meetings (2 w/sl)
												É					Task 5.0 Construction Bidding Phase (T&M)
den's and	and the same of the			2000												Ī	
280 1963	DESIGN	TOT INA	OTAL THE	ST III				,	ĺ	I	ſ	Г	1	Т	г		3
286.60	8	S)	OS.	8	5750	3 0	80	8 .	55	SO O	53,600	000,512	0 59,600	0 \$17.750	000115	S460	Solvers
30700	8				5	>			,	Ī		I	Ī	T	3 8		
3/20	3 33				10					Ī		İ	Ť	Ī	Ī		45 Chity Keysews
\$3,700	8									Ī		T	0	0 10	10		4.4 Construction Cost Estimates
Subtotals	10.00%	4	ST.	13	\$75	5105	\$1.10	\$165	\$2/10	\$150	\$130	\$100	8130	\$150	\$220	\$230	Tuck-Sobium
																	- N - EX NA - CNA -
	Marlosp	Same	N. market.	400.000		The same of the same of	10.00	one manually	Cump Said	Course Zook		The second	7	100	1	1000	INTERNATION &
				8 S	f	gg.	7.5	Siologue Natural Resource					Sr. CADD		2	91	Michael Baker
		sultants	Sub Consultants		Admin		Environmental	ΕŪ	Survey	Sui			Design	-			MICHAEL BAKER LABOR
	ĺ		-	ĺ		l							A CONTRACTOR OF THE PERSON NAMED IN		ĺ	١	

018/2019 Sewer Replacement and Maintenance Project Fees

Page 2

in services, not to exceed the total amount of Fifteen Thousand Dollars (\$15,000) and extend time for completion by more than a total of fifteen (15) days.

#### 3. PROJECT COORDINATION AND SUPERVISION.

4. <u>COMPENSATION AND PAYMENT</u>. The compensation for the CONTRACTOR shall be based on monthly billings covering actual work performed. Billings shall include labor classifications, respective rates, hours worked and also materials, if any. The total cost for all work described on page 16 of Exhibit "A" shall not exceed two hundred ninety-nine thousand one hundred fifty-eight dollars (\$296,488.00) (the Base amount) without prior written authorization from the DISTRICT Engineer. Monthly invoices will be processed for payment and remitted within thirty (30) days from receipt of invoice, provided that work is accomplished consistent with Exhibit "A" as determined by and in the sole discretion of the DISTRICT.

The CONTRACTOR shall maintain all books, documents, papers, employee time sheets, accounting records, and other evidence pertaining to costs incurred and shall make such materials available at its office at all reasonable times during the term of this Agreement and for three (3) years from the date of final payment under this Agreement, for inspection by the DISTRICT and for furnishing of copies to the DISTRICT, if requested.

- 5. **LENGTH OF AGREEMENT.** This agreement will last twenty (20) months from the approved and executed date or until all work has been completed by the CONTRACTOR and accept by the DISTRICT, which even occurs first.
- 6. <u>DISPOSITION AND OWNERSHIP OF DOCUMENTS</u>. The Memoranda, Reports, Maps, Drawings, Plans, Specifications and other documents prepared by the CONTRACTOR for this Project, whether paper or electronic, shall become the property of the DISTRICT for use with respect to this Project, and shall be turned over to the DISTRICT upon completion of the Project, or any phase thereof, as contemplated by this Agreement.

Contemporaneously with the transfer of documents, the CONTRACTOR hereby assigns to the DISTRICT and CONTRACTOR thereby expressly waives and disclaims, any copyright in, and the right to reproduce, all written material, drawings, plans, specifications or other work prepared under this agreement, except upon the DISTRICT's prior authorization regarding reproduction, which authorization shall not be unreasonably withheld. The CONTRACTOR shall, upon request of the DISTRICT, execute any further document(s) necessary to further effectuate this waiver and disclaimer.

The CONTRACTOR agrees that the DISTRICT may use, reuse, alter, reproduce, modify, assign, transfer, or in any other way, medium or method utilize the CONTRACTOR's written work product for the DISTRICT's purposes, and the CONTRACTOR expressly waives and disclaims any residual rights granted to it by Civil Code Sections 980 through 989 relating to intellectual property and artistic works.

Any modification or reuse by the DISTRICT of documents, drawings or specifications prepared by the CONTRACTOR shall relieve the CONTRACTOR from liability under Section 14 but only with respect to the effect of the modification or reuse by the DISTRICT, or for any liability to the DISTRICT should the documents be used by the DISTRICT for some project other than what was expressly agreed upon within the Scope of this project, unless otherwise mutually agreed.

7. <u>INDEPENDENT CONTRACTOR</u>. Both parties hereto in the performance of this Agreement will be acting in an independent capacity and not as agents, employees, partners or joint ventures with one another. Neither the CONTRACTOR nor the CONTRACTOR'S employees are employees of the DISTRICT and are not entitled to any of the rights, benefits, or privileges of the DISTRICT's employees, including but not limited to retirement, medical, unemployment, or workers' compensation insurance.

This Agreement contemplates the personal services of the CONTRACTOR and the CONTRACTOR's employees, and it is recognized by the parties that a substantial inducement to the DISTRICT for entering into this Agreement was, and is, the professional reputation and competence of the CONTRACTOR and its employees. Neither this Agreement nor any interest herein may be assigned by the CONTRACTOR without the prior written consent of the DISTRICT. Nothing herein contained is intended to prevent the CONTRACTOR from employing or hiring as many employees, or subcontractors, as the CONTRACTOR may deem necessary for the proper and efficient performance of this Agreement. All agreements by CONTRACTOR with its subcontractor(s) shall require the subcontractor to adhere to the applicable terms of this Agreement.

- 8. <u>CONTROL</u>. Neither the DISTRICT nor its officers, agents or employees shall have any control over the conduct of the CONTRACTOR or any of the CONTRACTOR's employees except as herein set forth, and the CONTRACTOR expressly agrees not to represent that the CONTRACTOR or the CONTRACTOR's agents, servants, or employees are in any manner agents, servants or employees of the DISTRICT, it being understood that the CONTRACTOR, its agents, servants, and employees are as to the DISTRICT wholly independent contractors and that the CONTRACTOR's obligations to the DISTRICT are solely such as are prescribed by this Agreement.
- 9. COMPLIANCE WITH APPLICABLE LAW. The CONTRACTOR, in the performance of the services to be provided herein, shall comply with all applicable State and Federal statutes and regulations, and all applicable ordinances, rules and

regulations of the LEMON GROVE SANITATION DISTRICT, whether now in force or subsequently enacted. The CONTRACTOR, and each of its subcontractors, shall obtain and maintain a current CITY OF LEMON GROVE business license prior to and during performance of any work pursuant to this Agreement.

10. <u>LICENSES, PERMITS, ETC.</u> The CONTRACTOR represents and covenants that it has all licenses, permits, qualifications, and approvals of whatever nature that are legally required to practice its profession. The CONTRACTOR represents and covenants that the CONTRACTOR shall, at its sole cost and expense, keep in effect at all times during the term of this Agreement, any license, permit, or approval which is legally required for the CONTRACTOR to practice its profession.

#### 11. STANDARD OF CARE.

- A. The CONTRACTOR, in performing any services under this Agreement, shall perform in a manner consistent with that level of care and skill ordinarily exercised by members of the CONTRACTOR'S trade or profession currently practicing under similar conditions and in similar locations. The CONTRACTOR shall take all special precautions necessary to protect the CONTRACTOR's employees and members of the public from risk of harm arising out of the nature of the work and/or the conditions of the work site.
- B. Unless disclosed in writing prior to the date of this agreement, the CONTRACTOR warrants to the DISTRICT that it is not now, nor has it for the five (5) years preceding, been debarred by a governmental agency or involved in debarment, arbitration or litigation proceedings concerning the CONTRACTOR's professional performance or the furnishing of materials or services relating thereto.
- C. The CONTRACTOR is responsible for identifying any unique products, treatments, processes or materials whose availability is critical to the success of the project the CONTRACTOR has been retained to perform, within the time requirements of the DISTRICT, or, when no time is specified, then within a commercially reasonable time. Accordingly, unless the CONTRACTOR has notified the DISTRICT otherwise, the CONTRACTOR warrants that all products, materials, processes or treatments identified in the project documents prepared for the DISTRICT are reasonably commercially available. Any failure by the CONTRACTOR to use due diligence under this sub-paragraph will render the CONTRACTOR liable to the DISTRICT for any increased costs that result from the DISTRICT's later inability to obtain the specified items or any reasonable substitute within a price range that allows for project completion in the time frame specified or, when not specified, then within a commercially reasonable time.
- 12. <u>NON-DISCRIMINATION PROVISIONS</u>. The CONTRACTOR shall not discriminate against any employee or applicant for employment because of age, race, color, ancestry, religion, sex, sexual orientation, marital status, national origin, physical handicap, or medical condition. The CONTRACTOR will take positive action to insure that applicants are employed without regard to their age, race, color, ancestry, religion, sex, sexual orientation, marital status, national origin, physical handicap, or medical condition. Such action shall include but not be limited to the following: employment, upgrading, demotion, transfer, recruitment or recruitment advertising,

layoff or termination, rates of pay or other forms of compensation, and selection for training, including apprenticeship. The CONTRACTOR agrees to post in conspicuous places available to employees and applicants for employment any notices provided by the DISTRICT setting forth the provisions of this non-discrimination clause.

13. **CONFIDENTIAL INFORMATION.** The DISTRICT may from time to time communicate to the CONTRACTOR certain confidential information to enable the CONTRACTOR to effectively perform the services to be provided herein. The CONTRACTOR shall treat all such information as confidential and shall not disclose any part thereof without the prior written consent of the DISTRICT. The CONTRACTOR shall limit the use and circulation of such information, even within its own organization, to the extent necessary to perform the services to be provided herein. The foregoing obligation of this Section 13, however, shall not apply to any part of the information that (i) has been disclosed in publicly available sources of information; (ii) is, through no fault of the CONTRACTOR, hereafter disclosed in publicly available sources of information; (iii) is already in the possession of the CONTRACTOR without any obligation of confidentiality; (iv) has been or is hereafter rightfully disclosed to the CONTRACTOR by a third party, but only to the extent that the use or disclosure thereof has been or is rightfully authorized by that third party; or (v) is disclosed according to law or court order.

The CONTRACTOR shall not disclose any reports, recommendations, conclusions or other results of the services or the existence of the subject matter of this Agreement without the prior written consent of the DISTRICT. In its performance hereunder, the CONTRACTOR shall comply with all legal obligations it may now or hereafter have respecting the information or other property of any other person, firm or corporation.

CONTRACTOR shall be liable to the DISTRICT for any damages caused by breach of this condition, pursuant to the provisions of Section 14.

shall indemnify, defend, and hold harmless the DISTRICT, and its officers, officials, agents and employees from any and all claims, demands, costs or liability that arise out of, pertain to, or relate to the negligence, recklessness, or willful misconduct of CONSULTANT, its employees, agents, and subcontractors in the performance of services under this Agreement. CONTRACTOR's duty to indemnify under this section shall not include liability for damages for death or bodily injury to persons, injury to property, or other loss, damage or expense arising from the sole negligence or willful misconduct by the DISTRICT or its elected officials, officers, agents, and employees. CONTRACTOR's indemnification obligations shall not be limited by the insurance provisions of this Agreement. The DISTRICT AND CONTRACTOR expressly agree that any payment, attorney's fees, costs or expense the DISTRICT incurs or makes to or on behalf of an injured employee under the DISTRICT 's self-administered workers' compensation is included as a loss, expense, or cost for the purposes of this section, and that this section will survive the expiration or early termination of this Agreement.

- workers' compensation. The CONTRACTOR shall comply with all of the provisions of the Workers' Compensation Insurance and Safety Acts of the State of California, the applicable provisions of Division 4 and 5 of the California Government Code and all amendments thereto; and all similar state or Federal acts or laws applicable; and shall indemnify, and hold harmless the DISTRICT and its officers, and employees from and against all claims, demands, payments, suits, actions, proceedings and judgments of every nature and description, including reasonable attorney's fees and defense costs presented, brought or recovered against the DISTRICT or its officers, employees, or volunteers, for or on account of any liability under any of said acts which may be incurred by reason of any work to be performed by the CONTRACTOR under this Agreement.
- 16. **INSURANCE.** The CONTRACTOR, at its sole cost and expense, shall purchase and maintain, and shall require its subcontractors, when applicable, to purchase and maintain throughout the term of this agreement, the following insurance policies:
- A. If checked, Professional Liability Insurance (errors and omissions) with minimum limits of \$1,000,000 per occurrence.
- B. Automobile insurance covering all bodily injury and property damage incurred during the performance of this Agreement, with a minimum coverage of \$1,000,000 combined single limit per accident. Such automobile insurance shall include non-owned vehicles.
- C. Comprehensive general liability insurance, with minimum limits of \$1,000,000 combined single limit per occurrence, covering all bodily injury and property damage arising out of its operation under this Agreement.
- D. Workers' compensation insurance covering all of CONTRACTOR's employees.
- E. The aforesaid policies shall constitute primary insurance as to the DISTRICT, its officers, employees, and volunteers, so that any other policies held by the DISTRICT shall not contribute to any loss under said insurance. Said policies shall provide for thirty (30) days prior written notice to the DISTRICT of cancellation or material change.
- F. Said policies, except for the professional liability and worker's compensation policies, shall name the DISTRICT and its officers, agents and employees as additional insured.
- G. If required insurance coverage is provided on a "claims made" rather than "occurrence" form, the CONTRACTOR shall maintain such insurance coverage for three years after expiration of the term (and any extensions) of this Agreement.
- H. Any aggregate insurance limits must apply solely to this Agreement.
- I. Insurance shall be written with only California admitted companies which hold a current policy holder's alphabetic and financial size category rating of not less than A VIII according to the current Best's Key Rating Guide, or a company equal financial stability that is approved by the DISTRICT.
- J. This Agreement shall not take effect until certificate(s) or other sufficient proof that these insurance provisions have been complied with, are filed with

and approved by the DISTRICT. If the CONTRACTOR does not keep all of such insurance policies in full force and effect at all times during the terms of this Agreement, the DISTRICT may elect to treat the failure to maintain the requisite insurance as a breach of this Agreement and terminate the Agreement as provided herein.

17. **LEGAL FEES.** If any party brings a suit or action against the other party arising from any breach of any of the covenants or agreements or any inaccuracies in any of the representations and warranties on the part of the other party arising out of this Agreement, then in that event, the prevailing party in such action or dispute, whether by final judgment or out-of-court settlement, shall be entitled to have and recover of and from the other party all reasonable costs and expenses of suit, including reasonable attorneys' fees.

For purposes of determining who is to be considered the prevailing party, it is stipulated that attorney's fees incurred in the prosecution or defense of the action or suit shall not be considered in determining the amount of the judgment or award. Attorney's fees to the prevailing party if other than the DISTRICT shall, in addition, be limited to the amount of attorney's fees incurred by the DISTRICT in its prosecution or defense of the action, irrespective of the actual amount of attorney's fees incurred by the prevailing party.

- 18. <u>MEDIATION/ARBITRATION</u>. If a dispute arises out of or relates to this Agreement, or the breach thereof, the parties agree first to try, in good faith, to settle the dispute by mutual negotiation between the principles, and failing that through nonbinding mediation in San Diego, California, in accordance with the Commercial Mediation Rules of the American Arbitration Association (the "AAA"). The costs of mediation shall be borne equally by the parties.
- 19. **TERMINATION.** A. This Agreement may be terminated with or without cause by the DISTRICT. Termination without cause shall be effective only upon 30-day's written notice to the CONTRACTOR. During said 30-day period the CONTRACTOR shall perform all services in accordance with this Agreement. The Contractor may terminate this agreement upon thirty (30) days prior notice in the event of a continuing and material breach by the DISTRICT of its obligations under this Agreement including but not limited to payment of invoices.
- B. This Agreement may also be terminated immediately by the DISTRICT for cause in the event of a material breach of this Agreement that is not cured to the DISTRICT's satisfaction within a ten (10) day prior cure period, or material misrepresentation by the CONTRACTOR in connection with the formation of this Agreement or the performance of services, or the failure to perform services as directed by the DISTRICT.
- C. Termination with or without cause shall be effected by delivery of written Notice of Termination to the CONTRACTOR as provided for herein.
- D. In the event of termination, all finished or unfinished Memoranda Reports, Maps, Drawings, Plans, Specifications and other documents prepared by the CONTRACTOR, whether paper or electronic, shall immediately become the property of and be delivered to the DISTRICT, and the CONTRACTOR shall be entitled to receive just and equitable compensation for any work satisfactorily completed on such

documents and other materials up to the effective date of the Notice of Termination, not to exceed the amounts payable hereunder, and less any damages caused the DISTRICT by the CONTRACTOR's breach, if any. Thereafter, ownership of said written material shall vest in the DISTRICT all rights set forth in Section 6.

- E. The DISTRICT further reserves the right to immediately terminate this Agreement upon: (1) the filing of a petition in bankruptcy affecting the CONTRACTOR; (2) a reorganization of the CONTRACTOR for the benefit of creditors; or (3) a business reorganization, change in business name or change in business status of the CONTRACTOR.
- 20. NOTICES. All notices or other communications required or permitted hereunder shall be in writing, and shall be personally delivered; or sent by overnight mail (Federal Express or the like); or sent by registered or certified mail, postage prepaid, return receipt requested; or sent by ordinary mail, postage prepaid; or telegraphed or cabled; or delivered or sent by telex, telecopy, facsimile or fax; and shall be deemed received upon the earlier of (i) if personally delivered, the date of delivery to the address of the person to receive such notice, (ii) if sent by overnight mail, the business day following its deposit in such overnight mail facility, (iii) if mailed by registered, certified or ordinary mail, five (5) days (ten (10) days if the address is outside the State of California) after the date of deposit in a post office, mailbox, mail chute, or other like facility regularly maintained by the United States Postal Service, (iv) if given by telegraph or cable, when delivered to the telegraph company with charges prepaid, or (v) if given by telex, telecopy, facsimile or fax, when sent. Any notice, request, demand, direction or other communication delivered or sent as specified above shall be directed to the following persons:

To the DISTRICT:

Lydia Romero, Executive Director Lemon Grove Sanitation District

3232 Main Street

Lemon Grove, CA 91945-1701

To the CONTRACTOR:

Carlos Mendoza

Michael Baker International 9755 Clairemont Mesa Boulevard San Diego, CA 92124-1333

Notice of change of address shall be given by written notice in the manner specified in this Section. Rejection or other refusal to accept or the inability to deliver because of changed address of which no notice was given shall be deemed to constitute receipt of the notice, demand, request or communication sent. Any notice, request, demand, direction or other communication sent by cable, telex, telecopy, facsimile or fax must be confirmed within forty-eight (48) hours by letter mailed or delivered as specified in this Section.

21. CONFLICT OF INTEREST AND POLITICAL REFORM ACT OBLIGATIONS. During the term of this Agreement, the CONTRACTOR shall not

perform services of any kind for any person or entity whose interests conflict in any way with those of the LEMON GROVE SANITATION DISTRICT. The CONTRACTOR also agrees not to specify any product, treatment, process or material for the project in which the CONTRACTOR has a material financial interest, either direct or indirect, without first notifying the DISTRICT of that fact. The CONTRACTOR shall at all times comply with the terms of the Political Reform Act and the Lemon Grove Conflict of Interest Code. The CONTRACTOR shall immediately disqualify itself and shall not use its official position to influence in any way any matter coming before the DISTRICT in which the CONTRACTOR has a financial interest as defined in Government Code Section 87103. The CONTRACTOR represents that it has no knowledge of any financial interests that would require it to disqualify itself from any matter on which it might perform services for the DISTRICT.

☐ If checked, the CONTRACTOR shall comply with all of the reporting requirements of the Political Reform Act and the LEMON GROVE SANITATION DISTRICT Conflict of Interest Code. Specifically, the CONTRACTOR shall:

- 1. Go to www.fppc.ca.gov
- 2. Download the Form 700: Statement of Economic Interests
- 3. Completely fill out the form
- 4. Submit the form to the Public Works Department with the signed contracts.

The CONTRACTOR shall be strictly liable to the DISTRICT for all damages, costs or expenses the DISTRICT may suffer by virtue of any violation of this Paragraph 21 by the CONTRACTOR.

#### 22. MISCELLANEOUS PROVISIONS.

- A. Computation of Time Periods. If any date or time period provided for in this Agreement is or ends on a Saturday, Sunday or federal, state or legal holiday, then such date shall automatically be extended until 5:00 p.m. Pacific Time of the next day which is not a Saturday, Sunday or federal, state or legal holiday.
- B. Counterparts. This Agreement may be executed in multiple counterparts, each of which shall be deemed an original, but all of which, together, shall constitute but one and the same instrument.
- C. Captions. Any captions to, or headings of, the sections or subsections of this Agreement are solely for the convenience of the parties hereto, are not a part of this Agreement, and shall not be used for the interpretation or determination of the validity of this Agreement or any provision hereof.
- D. No Obligations to Third Parties. Except as otherwise expressly provided herein, the execution and delivery of this Agreement shall not be deemed to confer any rights upon, or obligate any of the parties hereto, to any person or entity other than the parties hereto.
- E. Exhibits and Schedules. The Exhibits and Schedules attached hereto are hereby incorporated herein by this reference for all purposes.

- F. Amendment to this Agreement. The terms of this Agreement may not be modified or amended except by an instrument in writing executed by each of the parties hereto.
- G. Waiver. The waiver or failure to enforce any provision of this Agreement shall not operate as a waiver of any future breach of any such provision or any other provision hereof.
- H. Applicable Law. This Agreement shall be governed by and construed in accordance with the laws of the State of California.
- I. Entire Agreement. This Agreement supersedes any prior agreements, negotiations and communications, oral or written, and contains the entire agreement between the parties as to the subject matter hereof. No subsequent agreement, representation, or promise made by either party hereto, or by or to an employee, officer, agent or representative of any party hereto shall be of any effect unless it is in writing and executed by the party to be bound thereby.
- J. Successors and Assigns. This Agreement shall be binding upon and shall inure to the benefit of the successors and assigns of the parties hereto.
- K. Construction. The parties acknowledge and agree that (i) each party is of equal bargaining strength, (ii) each party has actively participated in the drafting, preparation and negotiation of this Agreement, (iii) each such party has consulted with or has had the opportunity to consult with its own, independent counsel and such other professional advisors as such party has deemed appropriate, relative to any and all matters contemplated under this Agreement, (iv) each party and such party's counsel and advisors have reviewed this Agreement, (v) each party has agreed to enter into this Agreement following such review and the rendering of such advice, and (vi) any rule or construction to the effect that ambiguities are to be resolved against the drafting party shall not apply in the interpretation of this Agreement, or any portions hereof, or any amendments hereto.

IN WITNESS WHEREOF, the parties hereto have executed this Agreement on the date and year first above written.

LEMON GROVE SANITATION DISTRICT	MICHAEL BAKER INTERNATIONAL (Corporation – signatures of two corporate officers) (Partnership – one signature) (Sole proprietorship – one signature)
By: Lydia Romero	By:
<u>District Manager</u> (Title)	(Title)
(Date)	(Date)
	(Name)
	(Title)
	(Date)
APPRO	VED AS TO FORM:
By: James Lough	By:
<u>District Attorney</u> (Title)	(Title)
(Date)	(Date)

#### Exhibit 'A'

2018/2019 Sewer Replacement and

Maintenance Project

Contract No. 2018-15

#### SCOPE OF WORK

If selected by the Lemon Grove Sanitation District (District), the Consultant shall at minimum perform the following tasks, defined further in the Detailed Scope of Work later in the text.

- Task 1.0 Project Coordination
- · Task 2.0 Area Research and Field Surveying
- Task 3.0 Environmental Analysis/Documentation/Permitting and Conceptual Engineering Design Concepts
- Task 4.0 60%, 90%, 100% PS&E
- . Task 5.0 Construction Bidding Phase
- Task 6.0 Construction Phase
- Task 7.0 Project Close-out

#### DETAILED SCOPE OF WORK

The scope of work for the 2018/2019 Sewer Replacement and Maintenance Project will be divided into seven (7) tasks outlined as follows:

#### Task 1.0 Project Coordination

- 1.1 Attend a project "kick-off" meeting with the District staff to confirm the scope of work.
- 1.2 Provide the necessary project coordination, project administration, and project accounting
- 1.3 Prepare a Project Schedule by way of Gantt Chart. Provide an estimated completion of the project and include milestones.
- 1.4 Provide coordination in the development of design and construction schedules, plans, specifications, cost estimates, and bid documents with the Lemon Grove Sanitation District and attend up to one (1) kick-off meeting, (1) preliminary meeting, two (2) meetings to discuss environmental aspects and engineering conceptual design of the project, two (2) meetings with District staff and sub-consultants after 60% plan submittal, and one (1) close out meetings with District staff in order to complete the project.
- 1.5 Coordinate project design with San Diego Gas & Electric Company (SDG&E), AT&T, Cox Communications, Helix Water District (HWD), and other appropriate jurisdictions and/or agencies for preliminary approval and approvals of final construction documents.
- 1.6 Preparing and deliver necessary submittals and addressing submittal review comments, attending and preparing meeting minutes for meetings attended.
- 1.7 Participate in two (2) site walk-throughs with District staff, property owners, public utilities, environmental agencies, and/or representatives.

#### Task 2.0 Area Research and Field Surveying

- 2.1 Establish survey control, locate existing benchmarks, determine the limits of the existing public right-of-way, property lines and sewer easements within the project limits for design purposes. Set benchmarks as required to establish horizontal and vertical controls within the project limits. Construction staking will not be included as part of this project.
- 2.2 Prepare existing ground topography and design field surveys to locate facilities that will be impacted by the project.
- 2.3 Prepare base map and conceptual exhibit on a 'D' size sheet showing existing topography and right-of-way impacts within the project limits.
   2.4 Establish environmental and jurisdictional boundaries and determine required permitting,
- 2.4 Establish environmental and jurisdictional boundaries and determine required permitting, necessary studies, and requirements to perform work within said boundaries.

1 | Page

2018/2019 Sewer Replacement and

Maintenance Project

Contract No. 2018-15

- 2.5 Work with City staff and prepare easement plats and legal description exhibits of affected properties for future maintenance and access purposes. City will provide Title Reports.
- 2.6 File Record of Survey with County Surveyor's Office where property lines have not been established on recorded maps. Effort does not include filing and recording fees.

#### Task 3.0 Environmental Analysis/Documentation/Permitting and Conceptual Engineering **Design Concepts**

- 3.1 Perform geotechnical site investigation and provide the City with a Geotechnical Report which includes the following: 3.1.1 Site geology, surface and subsurface soil classifications and conditions

  - 3.1.2 Recommendations for trenching and shoring
  - 3.1.3 Presence of groundwater or lack thereof
  - 3.1.4 Recommendations for bedding, trench backfill, and compaction efforts (lifts, relative compaction, inspection, etc.)
  - 3.1.5 Recommendations for excavating in environmentally sensitive areas
- 3.2 Provide for the District the following studies and reports detailing recommendations for the construction and design phases of this project:

  - 3.2.1 Geotechnical Report
    3.2.2 Environmental Impact Assessment
  - Hydrology Study -Calculations anticipate approximately four basins, with normal depth channel and culvert sizing calculations for road crossings, plus a qualitative fluvial geomorphology discussion.
  - 3.2.4 Determination of whether a Water Pollution Control Plan (WPCP) is sufficient or if a Storm Water Pollution Prevention Plan (SWPPP) is required.
  - 3.2.5 Revegetation plan Biological Surveys
- 3.3 Provide the District with environmental and engineering recommendations for the process of replacing the sewer pipes
- 3.4 Determine the viability and alternatives of removing the sewer pipes out of the earthen channel.
- 3.5 Conceptual Engineering Design
  - 3.5.1 Prepare 30% conceptual engineering exhibits showing sewer relocation or rehabilitation alternatives
- 3.5.2 Prepare preliminary Engineer's Cost Estimates
  3.6 Prepare a Draft Mitigated Negative Declaration (MND) for District and public review. Address all comments and issue Final MND.
  - 3.6.1 Draft for City review and revisions to the MND
  - 3.6.2 Issue MND for public review
  - 3.6.3 Address responses to comments from public review 3.6.4 Final MND preparation
- 3.7 Obtain permits from the necessary agencies if necessary which may include but are not limited to:
  - 3.7.1 401, San Diego Regional Water Quality Control Board
  - 3.7.2 402, Army Corps of Engineers
- 3.7.3 Streambed Alteration Agreement, California Department of Fish and Wildlife
- 3.8 Any additional environmental items deemed necessary to permit and construct the project

#### Task 4.0 60%, 90%, 100% PS&E

4.1 Prepare and process with the District Engineering Plans, Specifications and Estimates for review at the 60%, 90% and 100% plan stage. The construction documents shall be based on the exhibit, walk-throughs, and discussions with District staff, private landowners, utility agencies, and jurisdictional authorities. The construction documents shall be sufficiently

2018/2019 Sewer Replacement and

Maintenance Project

Contract No. 2018-15

developed to provide enough information as to the extent and detail of the proposed improvements to be processed though the District. The construction document shall contain all elements necessary to be bid though public process using the latest applicable standards and implemented by the contractor. The construction drawings shall be at 1inch equal to 20-feet (1" = 20') on 'D' size sheets. Included will be processing and addressing comments and corrections issued by District staff.

4.2 Construction documents shall include, but not limited to:

- - Demolition/abandonment plans for the existing sewer alignment.
  - 4.2.2 Improvement Plans showing sewer pipeline removal and replacement, grading and improvements for the proposed access roads
  - 4.2.3 Erosion Control Plans and Project SWPPP
  - Project Specifications
  - 4.2.5 Prepare up to eight (8) sewer easement documents (plats and legal descriptions) for the relocated sewer line. City to provide Title Reports.
  - 4.2.6 Retaining wall plans to be designed per standard drawings for structural design.
- 4.3 Meet with District staff when necessary to discuss comments or areas of concern.
- 4.4 Submit cost estimates for each respective submittal to the District.
- 4.5 Submit construction documents to other agencies as necessary for review and approvals.
- 4.6 Address comments that may arise from the District and utility agencies or other jurisdictions.

#### Task 5.0 Construction Bidding Phase

- 5.1 Attend one (1) pre-bid and one (1) pre-construction meeting.
- 5.2 Prepare contract addenda(um) as necessary to assure the contract plans and specifications cover any issues raised during the pre-bid meeting.

#### Task 6.0 Construction Phase

- 6.1 Respond to Requests for Information (RFI's) by District Staff either by site visit or other
- 6.2 Perform up to three (3) periodic site visits to monitor the progress of construction and to
- 6.3 Attend meetings in the field to resolve design/construction inspection issues
- 6.4 Assist District staff in reviewing, processing, and approving of Change Orders.

#### Task 7.0 Project Close-Out

- 7.1 Prepare as-built drawings based upon the Contractor's red line drawings. Modify the original District mylars to represent the as-built condition.
- 7.2 Prepare final construction project completion documentation as necessary for third party agencies.

#### Task 8.0 Miscellaneous

8.1 Miscellaneous services as may be requested and authorized by City staff.

#### Assumptions and Exclusions

- Work not specifically identified is generally excluded.
- The fee for this scope of work is based upon an assumption that adequate and accessible boundary monumentation exists from the record maps in the immediate project vicinity to control this boundary survey. If it is determined that adequate and accessible boundary monumentation does not exist then a contract amendment will be required.

3 | Page

# Attachment CB - Exhibit 1

#### 2018/2019 Sewer Replacement and Maintenance Project

Contract No. 2018-15

- Owner shall provide a recent title report and all supporting documents including vesting deeds and all exception item documents for the site.
- Owner is responsible for all filing and recording fees for the Record of Survey. Estimated at \$600-700 depending on number of sheets.
- The schedule is developed based on successful negotiation with property owners based on our
  past experience. If condemnation becomes necessary, additional time will be needed in the
  schedule. Support for easements is limited to plats and legals for use by the City.
- Bid and construction support services are limited to the limit of effort included for these items, since they are controlled by the contractor, site conditions, and other factors outside of MBI control.

4 | Page

# Attachment <u>CB – Exhibit 1</u>

Lemo	Grove Sanitation District	
0040/0040 0	Jacoment and Maintenance Project Face	

MICHAEL BAKER LABOR			E	lesign			Sur	vev	Er	vironmen	ntal	Admin		Sub Cor	nsultants		
Michael Baker	PD	Pot	PE.	Sr CADD	Cadd Tech	Stocomater	Mapping (avg rate)	Surrey Party (orginate)	Biologia Natural Resoccia Specialists	Staff Scientist	GIS EmireTech	Admin	Geo SCST	Aerial Mapping Aerotech	Porticing	Mekup	
Task Subsak	\$230	\$230	\$150	\$130	5100	\$180	5150	5240	\$163	3140	5103	\$72	LS	LS	AL	10.00%	Subtotals
					3.0					~ .					22		
ask 1.0 Project Coordination																1.11	
1.1 Kick-off Mosting	- 2	- 2				- 32										50	51.
1.2 Project Coordination, Administration, and Accounting		12							- 40							50	59.
1.3 Project Schedule	_	19	-		_											50	\$2,
1.4 Project Meetings (6 additional)			- 11			8			12				2			50	
1.5 Utility Coordination (Petholing added)		_	_	- 2	_						_				\$4,000	\$400	\$5.
Comment Responses (see Tasks 3 and 4) and lifeering Minutes (in Tasks 1.6 3.1 and 1.4)																50	
1.7 Site Walks (2 total)		- 1	- 1						- 4	- 0	- 0					\$0	\$3,
Subtotal Hours = Subtotal (5) =	3460	\$5,720	\$6,000		50	\$360	\$0	50	56 \$9,240	50	\$0	3600	50	50	\$4,000	\$400	\$27.
ack 2.0 Area Research and Field Surveying																	
2.1 Survey Control and Boochearins		2					_	39								50	59
2 In Record of Survey (addragon) task)	-	- 2	-	-		_	727		_	-	-				-	50	54
2.2 Design Survey					2 2		1 12	12		1 3	2 2			\$3,465	1	\$347	56
2.3 Base Mapping and Conceptual Exhibit		2		- 1												50	52.
2.4 Arisdictional Boundary Determination					2 5				- 1							50	. 53.
2.5 Easement Plat and Legal Descriptions (5 across 7 parcels)							106									50	\$15.
Subtotal Hours =		- 6		3	. 0		133	. 51							1.0	$\overline{}$	
Sultional (5) =	- 31	\$1,330	\$600	\$960	80	\$0	\$19,950	\$12,325	\$1,320	\$1,120	\$34)	50	50	\$3,465	50	5347	842
ask 3.0 Environmental Permitting and Conceptual Design				_													
3.1 Geotechnocal Site Investigation							. 3			3 Y	1		\$7,366			\$787	53,
3.2 Studies and Reports																50	
2.1 Gestechnical Report													\$2,300			\$231	52
2.2 Environmental Impact Assessment	-	-			_	_	_			90	. 20					50	\$14
	_					_				90	- 20						
9.2.5 Hydrology Study		30	- 30	20	. 8											50	\$9,
8.2.4 Water Pollution Control Plan Assessment (WPCP or SWPPP)																50	
3.2.5 Ravogetation Plan (drafting offert includeed in drawings)									16							\$0	52,
2.6 Biological Surveys									-40		- 26					50	51
3.3 Environmental and Engineering Recommendations		- 2							_							50	\$1.
3.4 Design Alternatives (includes BDR)		20	- 60	20												50	2515
3.5 MA Design		30	- 40	-90	60		. 8									50	\$19
3.6 JAND									-40	168	100					50	\$40
3.7 Third Party Permatting (401, 402, 1601)					8				. 55	10	15	8			3	50	\$13.
Subtotal Hours =		42			- 68		. 0	- 30	151	268	155					20000	
Subsetal (5) =		\$9,240	\$21,300	\$9,600	\$6,800	\$720	\$0	\$0	\$24,915	\$37,520	\$16,275	5600		\$0	50	\$1,017	\$150.
	_						SUBTO	TAL TE	ROUGE	BDR ex	cluding 2	.1a, 2.5,	3.7, 3.8, a	nd envi	o studie	s for 3.2	\$173,7
nd 4.0 60% 90% 100% PS&E																	
		1 %	-	1 10	100											- 60	850
ask 40 69% 99% 100% PS&E 4   PS&E 42 Communication Documents	- 3	20	80	- 80	120						. 1					\$0	\$30. \$3

#### Lemon Grove Sanitation District 2018/2019 Sewer Replacement and Maintenance Project Fees

Page 2

MICHAEL BAKER LABOR			D	esign			Sur	vey	Er	vironmen	ntal	Admin		Sub Cor	nsultants		
Michael Baker	PD	P).f	PE.	Sr CADD	Cadd Tech	Stormwister	Mapping (sig rate)	Surrey Party (seg rate)	Biologist Natural Resource Specialists	Staff Scientist	GES - EnroisTech	Almin	Geo SCST	Artial Mapping Accorach	Petholing	Makup	
Task Subtask	\$230	\$230	\$150	\$120	\$100	\$190	\$150	\$240	\$165	\$140	\$103	\$75	LS	LS	AL.	10.00%	Subtotale
4.4 Construction Cost Estimates		201	10						6							50	\$3.
4.5 Dilite Records		-	_				-	-		-	-	10		_		50	5
4.6 Address Stakeholder Comments	_	10	10			7	-	-	-		_					50	53
Saboul House		50	113	- 50	140	20	- 0	- 0		- 0	0	100					
Subsetal (S) =	\$460	511,000	\$17,250	\$9,600	\$14,000	\$1,600	30	50	10	10	10	\$750	50	- 50	50	60	\$56
January)	atto	311,000	\$1,1,6,00	97,000	315000	33,000	399	- 57	- 22	- 10		37.20			OUGH FIN		5264
ask 5.0 Construction Bidding Phase (T&M)																	
5.1 Mortage (2 total)		$\neg$	. 6						. 0							50	- 5
5.7 Contract Addendations)			1.6													50	\$2,
Sebtoral Hours +	- 0	- 0	- 22	- 0	- 3	0	- 0	0	- 0	- 0	- 6	- 0					
Subscraf (\$) =	30	50	\$3,300	50	- 50	50	\$0	90	50	\$0	50	30	50	- 50	\$0	50	\$3.
ask 6.9 Countraction Phase (T&M)					-											277	
6.1 RFDs		- 2	- 1													50	- 31
6.2 See Visits (3 total)			- 9													50	31.
6.3 Full Meetings			- 9						-	-		_			-	50	\$1.
6.4 Chases Orders	_	7.0	-				_		_		-	_				50	\$1
Saboral House	-	- 4	34	-		-	-		-	-	_			_		- 50	- 41.
Subsoul (5) =	50	5380	\$5,100	50	50	50	- 0	50	- 0	50	10	50	- 60	40	50	50	35.5
SUSPECIAL (\$) =	30	5547	20,000	- 99		39	30	57	- 99	100	- 50	31/2	- 97	- 50	30	100	93,
ask 7.0 Project Close-Out		$\overline{}$										_					
71 As-Bulb			_	_		_	_	_	_	_	_	_		_	_		
	$\overline{}$	- 12	- 2	- 3	- 20		_	_		_	_	-		_	_	100	\$3.3 \$1.3
7.2 Third Party Completion Document		- 3	- 2	- 2			- 3				-			_		50	\$1.
Sebtotal Hours =		- 4			28			- 0			0	0					
Subsetal (5) =	- 30	\$330	\$600	\$840	\$2,800	\$0	\$0	50	50	50	\$0	50	30	\$0	\$0	50	\$5.
No. No. of Contract C				100	100		- 00	- 01									
Total Hours by Classification =		132	361	122			133	51	215	276		26					1,1
Total (\$) by Classification =	5920	\$29,040	\$54,150	\$21,240		\$4,600	\$19,950	\$12,325	\$35,475	\$33,640		\$1,950	\$10,174	\$3,463	\$4,000	\$1,764	
Percentage of Time Afforsted by hours (by fee for solts) =	10%	2%	20%	10%	13%	1%	7%	3%	12%	15%	9%	1%	3.7%	1.2%	1,4%	TOTAL	\$278,4
ask 8.0 Miscellaneous (T&M)																	
8.1 Macellaneou Services												$\overline{}$					\$10,0

# LEMON GROVE CITY COUNCIL AGENDA ITEM SUMMARY

Item No.        1.F           Mtg. Date        May 1, 2018           Dept.        Public Works	
Item Title: Award Construction Contract for (Contract No. 2018-02)	the CIP Concrete Repair and Replacement
Staff Contact: Mike James, Assistant City Manag	ger / Public Works Director
Recommendation:	
Adopt a resolution (Attachment B) awarding Concrete Repair and Replacement (Contract I	
Item Summary:	
Responding to citizen's concerns and staff inspection settlement, and the need for additional pedestrial annual sidewalk and curb ramp repair and mainten	n ramps, the Engineering Division created an
Staff recommends that the City Council adopt a res contract (Contract No. 2018-02) for the constructio to MJC Construction, Inc. and establish a project be	n of the CIP Concrete Repair and Replacement
Fiscal Impact: \$44,719.40 is programmed in the TransNet Budge	t (Account No. 14-00-00-7300)
Environmental Review:	
Not subject to review	☐ Negative Declaration
☐ Categorical Exemption, Sections 15301 and 15304	☐ Mitigated Negative Declaration
Public Information:	
	☐ Notice to property owners within 300 ft.
☐ Notice published in local newspaper	☐ Neighborhood meeting
Attachments:	
A. Staff Report	B. Resolution
C. Contract	D. Location Spreadsheet

#### LEMON GROVE CITY COUNCIL STAFF REPORT

tem No. \_\_1.F\_\_\_

Mtg. Date <u>May 1, 2018</u>

Item Title: Award Construction Contract for the CIP Concrete Repair and Replacement

(Contract No. 2018-02)

Staff Contact: Mike James, Assistant City Manager / Public Works Director

#### **Discussion:**

As part of the City's annual mitigation of potential sidewalk hazards and pedestrian with disabilities access improvements, staff recommends that 16 various sidewalk locations and two pedestrian ramps are in need of repair or improvement. Recommendations were driven by staff inspections, citizen concerns, and previous documented repair sites. These included potential trip hazards from root intrusion, differential settling, natural damage and additional ADA access needs.

The project includes:

- 1. Remove and replace 3,286 square feet of sidewalk,
- 2. Remove and replace 220 square feet of driveway approach,
- 3. Construct 2 new pedestrian ramps, and
- 4. Remove 3 trees and roots causing trip hazards and damage to streets and sidewalks.

The City of Lemon Grove follows the Uniform Construction Accounting Procedures Act which allows the City to negotiate by contract or purchase order public works construction work performed under \$45,000. In accordance with this procedure, staff negotiated a scope of work and cost for the concrete repair and replacement from MJC Construction, Inc. (MJC). In addition, staff reviewed MJC's project work history, references, and construction license. Its project work history and reference checks were positive, as well other projects executed with the City of Lemon Grove. Therefore, staff concluded that MJC is both a responsive and responsible contractor, and recommends the award of this contract (Attachment C). The timeline for the project is 30 days with a budget not to exceed \$44,719.40.

#### **Conclusion:**

Staff recommends that the City Council adopts a resolution (**Attachment B**) awarding the CIP Concrete Repair and Replacement (Contract No. 2018-02) to MJC Construction, Inc. (**Attachment C**), not to exceed \$44,719.40.

<b>RESOLUTION NO.</b>	. 2018 -
-----------------------	----------

# RESOLUTION OF THE LEMON GROVE CITY COUNCIL AWARDING A CONTRACT FOR CIP CONCRETE REPAIR AND REPLACEMENT (CONTRACT NO. 2018-02).

**WHEREAS,** the City of Lemon Grove follows the Uniform Construction Accounting Procedures Act, allows the City to negotiate by contract or purchase order work performed under \$45,000; and

WHEREAS, a proposal was solicited from MJC Construction, Inc. (MJC), for the CIP Concrete Repair and Replacement Project (Contract No. 2018-02) under the amount of \$45,000; and

**WHEREAS**, after evaluating MJC's project work history, references, and construction license, staff concluded that MJC is both a responsive and responsible contractor recommends.

**NOW, THEREFORE, BE IT RESOLVED** that the City Council of the City of Lemon Grove, California hereby:

- 1. Awards a contract (**Attachment C**) to MJC Construction in the amount of \$40,654.00 and establishes a project budget not to exceed \$44,719.40; and
- 2. Authorizes the City Manager or designee to execute said contract.

///// /////

## CONTRACT (Page 1 of 4) CIP CONCRETE REPAIR AND REPLACEMENT (CONTRACT NO. 2018-02)

THIS CONTRACT, made and entered into on the date of the last signature, by and between the City of Lemon Grove, California, herein after designated as the "City", and MJC Construction, Inc. hereinafter designated as the "Contractor".

WITNESSETH: that the parties hereto do mutually agree as follows:

1. For and in consideration of the payments and agreements hereinafter mentioned to be made and performed by the City, the Contractor agrees with the City to furnish all materials and labor for the CIP Concrete Repair and Replacement (CONTRACT 2018-02) and to perform and complete in a good and workmanlike manner all the work pertaining thereto shown on the plans and specifications therefore; to furnish at his own proper cost and expense all tools, equipment, labor and materials necessary therefore; and to do everything required by this agreement and the said plans and specifications.

2. For furnishing all said materials and labor, tools and equipment, and doing all the work contemplated and embraced in this Contract, also for all loss and damage arising out of the nature of the work aforesaid, or from the action of the elements, or from any unforeseen difficulties which may arise or be encountered in the prosecution of the work until its acceptance by the City and for all risks of every description connected with the work; also, for all expenses incurred by or in consequence of the suspension or discontinuance of work, except such as in said specifications are expressly stipulated to be borne by the City and for well and faithfully completing the work and the whole thereof, in the manner shown and described in the said plans and specifications, the City will pay and the Contractor shall receive in full compensation therefore the sum of forty thousand six hundred fifty-four dollars (\$40,654).

- 3. The City hereby promises and agrees to employ, and does hereby employ said Contractor to provide the materials and to do the work according to the terms and conditions herein contained and referred to for the price aforesaid and hereby conditions set forth in the specification; and the said parties for themselves, their heirs, executors, administrators, successors and assigns, do hereby agree to the full performance of the covenants herein contained.
- 4. The Notice Inviting Bids, Instructions To Bidders, Bid Forms, Agreement and Bond Forms, Construction Administration Forms, Completion of the Project Forms, General Requirements and General Conditions, Drawings, Plans and Specifications, Addenda, Allowances, and all amendments thereof, are hereby incorporated in and made part of this Contract.

-5-

#### CONTRACT (Page 2 of 4) CIP CONCRETE REPAIR AND REPLACEMENT (CONTRACT NO. 2018-02)

- 5. The City, the City's representative, City Consultants and authorized volunteers shall not be answerable or accountable in any manner for any loss or damage that may happen to the work or any part thereof, or for any of the materials or other things used or employed in performing the work, of for injury or damage to any person or persons, either workers, employees of Contractor or its subcontractors or the public, or for damage to adjoining or other property, from any cause whatsoever arising out of or in connection with the performance of the work. The Contractor shall be responsible for any damage or injury to any person or property resulting from defects or obstructions or from any cause whatsoever arising out of or in connection with the performance of the work, provided, however, that the Contractor shall not be liable for the sole established negligence, willful misconduct or active negligence of the City, its representatives, employees, agents and authorized volunteers who are directly responsible to the City.
  - contractor shall indemnify the City, City Council, City officials, City employees, City representatives, and authorized volunteers against and will hold and save them and each of them harmless from any and all actions, claims, damages to persons or property, penalties, obligations or liabilities that may be asserted or claimed by any person, firm, entity, corporation, political subdivision or other organization arising out of or in connection with the work, operation or activities of Contractor, its agents, employees, subcontractors or invitees, provided for herein, whether or not there is concurrent passive or active negligence on the part of the City, City Council, City officials, City employees, City representatives, and authorized volunteers, but excluding such actions, claims, damages to persons or property penalties, obligations or liabilities arising from the sole established negligence, willful misconduct or active negligence of the City, City Council, City officials, City employees, City representatives, authorized volunteers, or those who are directly responsible to them; and in connection therewith:
    - Contractor will defend any action or actions filed in connection with any of said claims, damages, penalties, obligations or liabilities and will pay all costs and expenses, including attorney's fees incurred in connection therewith.
    - II) Contractor will promptly pay any judgment rendered against Contractor, the City, City Council, City officials, City employees, City representatives, and authorized volunteers covering such claims, damages, penalties, obligations and liabilities arising out of or in connection with such work, operations, or activities of Contractor hereunder and Contractor agrees to save and hold the City, City Council, City officials, City employees, City representatives, and authorized volunteers harmless there from.

## CONTRACT (Page 3 of 4) CIP CONCRETE REPAIR AND REPLACEMENT (CONTRACT NO. 2018-02)

- III) In the event the City, City Council, City officials, City employees, City representatives, and authorized volunteers are made a party to any action or proceeding filed or prosecuted against Contractor for such damages or other claims arising out of or in connection with the Work, or operation or activities of Contractor hereunder, Contractor agrees to pay to the City, City Council, City officials, City employees, City representatives, and authorized volunteers any and all costs and expenses incurred by the City, City Council, City officials, City employees, City representatives, and authorized volunteers in such action or proceeding together with reasonable attorney's fees.
- IV) The City may retain, to the extent it deems necessary, the money due to the Contractor under and by virtue of the Contract Documents until disposition has been made of such actions or claims for damages as specified herein above.
- Claims, disputes and other matters in question between the parties to this Contract, arising out of or relating to this Contract or the breach thereof, may be decided by arbitration if both parties to this Contract consent in accordance with the rules of the American Arbitration Association then obtaining unless the parties mutually agree otherwise. No arbitration arising out of or relating to this Contract, shall include, by consolidation, joinder or in any other manner, any additional person not a party to this Contract except by written consent containing a specific reference to this Contract and signed by CONTRACTOR, CITY, and any other person sought to be joined. (Any Consent to arbitration involving an additional person or persons shall not constitute consent of any dispute not described therein or with any person not named or described therein.) This agreement to arbitrate and any agreement to arbitrate with an additional person or persons duly consented to by the parties to this Contract shall be specifically enforceable under the prevailing arbitration law.

Notice of the demand for arbitration is to be filed in writing with the other party to this Contract and with the American Arbitration Association. The demand is to be made within a reasonable time after the claim, dispute or other matter in question has arisen. In no event is the demand for arbitration to be made after the date when institution of legal or equitable proceedings based on such claim; dispute or other matter in question would be barred by the applicable statute of limitations. The award rendered by the arbitrators shall be final and judgment may be entered upon it in accordance with applicable law in any court having jurisdiction thereof.

- The Contractor agrees to comply with all Local, State and Federal regulations and with all
  applicable standards, orders, or regulations issued pursuant to the Clean Air Act of 1970 (42
  U.S.C. 1857 et seq.) and the Federal Water Pollution Control Act (33 U.S.C. 1251 et seq.) as
  amended.
- 8. If any party brings a suit or action against the other party arising from any breach of any of the covenants or agreements or any inaccuracies in any of the representations and warranties on the part of the other party arising out of this Agreement, then in that event, the prevailing party in such action or dispute, whether by final judgment or out-of-court settlement, shall be entitled to have and recover of and from the other party all costs and expenses of suit, including attorney's

#### CONTRACT (Page 4 of 4) CIP CONCRETE REPAIR AND REPLACEMENT (CONTRACT NO. 2018-02)

- 9. Each and every provision of law and clause required to be inserted in this Contract shall be deemed to be inserted herein and this Contract shall be read and enforced as though it were included herein, and if through mistake or otherwise any such provision is not inserted or is not inserted correctly, then upon application of either party the Contract shall forthwith be physically amended to make such insertion or correction.
- 10. In accordance with Government Code, Section 8546.7, records of both the City and the Contractor shall be subject to examination and audit for a period of three (3) years after final payment.

IN WITNESS WHEREOF, the parties hereto have caused this Contract to be executed in three counterparts, each of which shall be deemed an original the day and year first above written.

CONT	RACTOR:
	By:
	Title:
	Date:
	Ву:
	Title:
	Date:
	Federal ID Number:
CITY:	
	By:
	Title: City Manager, City of Lemon Grove
	Date:
ATTES	<u>8T</u> :
	By:
	Title: City Clerk, City of Lemon Grove

(Notaries acknowledgement of execution by all PRINCIPALS OF CONTRACTOR shall be attached.)

#### 2017-18 CIP CONCRETE LOCATIONS Contract No. 2018-02

2017 CIP CONCRETE	SITE NUMBER	SF SIDEWALK	SF D.WAY APPROACH	ADA RAMP	TREE & ROOTS	Comments
LOCATION						C/G=CURB & GUTTER, S/W=SIDEWALK, D/W=DRIVEWAY, R/R=REMOVE AND REPLACE. UNLESS NOTED
1673 Larwood	1	56				14'X4' S/W.
Larwood/Woodrow ADA Ramps	2			2		ADA RAMPS
1415 San Altos	3	240	48			48'X5' S/W, 3X16 D/W
1448 El Prado	4	200				40'X5' S/W
1917 El Prado	5	150			2	30'X5' S/W
1906 El Prado	6	150			1	30'X5' S/W
2010 Skyline	7	25				5'x5' S/W
2018 Skyline	8	40				8'X5' S/W
7931 Barton	9	325	72			65'X5' S/W, 18'X4' D/W
7928 Barton	10	65	100			13'X5' S/W, 20'X5' D/W
7914 Barton	11	420				84'X5' CS/W
7915 Barton	12	200				40'X5' S/W
Barton/Ensenada	13	330				66'X5' S/W
Barton/Ensenada	14	130				26'X5' S/W
1939 Dayton	15	295				59'X5' S/W (ON BARTON)
1927 Dayton	16	660				132'X5' S/W
TOTAL	16	3,286	220	2	3	TOTALS

# LEMON GROVE CITY COUNCIL AGENDA ITEM SUMMARY

Mtg. Date	g. Date May 1, 2018								
tem Title: Public Hearing to Consider a Request for a Time Extension of the Expiration Date of Tentative Map TM0-000-0061 located at 6800 Mallard Street.									
Staff Contact: Mike Viglione, Assistant Plant	ner								
Recommendation:									
Conduct the public hearing; and									
2) Adopt a resolution (Attachment B) approv	ing a time extension for TM0-000-0061.								
Item Summary:									
2016-3406 this map expires two (2) years after the applicant filed this request to extend the project consists of a 14-lot subdivision on a residential lots, four (4) of which are restricted space, pedestrian paths, all ages play equipme The property is located in the Residential low/residential low/r	Act Section 66542.6 and City Council Resolution approval, on April 19, 2018. On March 13, 2018, Tentative Map for a "small period of time." The in 1.59 acre parcel, including 12 single-family to moderate-income households, common open ent, lighting, landscape, and other improvements. medium zone.								
No fiscal impact.									
Environmental Review:  Not subject to review	Negative Declaration ND16-03								
Statutorily Exempt, Section 15269	☐ Mitigated Negative Declaration								
Public Information:									
	Notice to property owners within 500 ft.								
Notice published in local newspaper     ■	□ Neighborhood meeting								
Attachments									
A. Staff Report	C. Applicant's Request								
B. Resolution	D. Vicinity Map								

# LEMON GROVE CITY COUNCIL STAFF REPORT

Item No. 2)

Mtg. Date May 1, 2018

Item Title: Public Hearing to Consider a Request for a Time Extension of the Expiration

Date of Tentative Map TM0-000-0061 located at 6800 Mallard Street.

**Staff Contact:** Mike Viglione, Assistant Planner

#### **Application Summary:**

Applicant	Infill Development Company, Lillian Weiland, 771 Jamacha Road, #516, El Cajon, CA 92019
Location	6800 Mallard Street APN: 479-402-23-00
Property Dimensions	Square with narrow panhandle, square dimensions of approximately 246 feet wide by 304 feet deep (inclusive of future street dedication)
Lot Area	Approximately 69,438 square feet
Existing Zone	Residential Low/Medium (RLM)
General Plan Land Use Designation	Low/Medium Density Residential
Surrounding Properties	The subject parcel is located at the city's westerly boundary and is bordered to the north, west, and south sides by a residential zone in the City of San Diego. The southern edge of the property is bounded by Mallard Street while the eastern limit of the panhandle reaches 69th Street. Residential Low/Medium zoned properties in the City of Lemon Grove are to the immediate east of the property.
Environmental Impact	Pursuant to the California Environmental Quality Act, an Initial Environmental Study was prepared and a Negative Declaration of Environmental Impact certified for this project. No impacts were identified. The site conditions and the project have not been modified to warrant any revisions to the Environmental Analysis or the required Mitigation Measures that were included in the project approval.

#### Discussion:

The City Council originally approved Tentative Map TM0-000-0061 with Planned Development Permit PDP-150-0002 on April 19, 2016. Per Subdivision Map Act Section 66542.6 and City Council Resolution 2016-3406, the Tentative Map expires two (2) years after approval, on April 19, 2018. In anticipation of the forthcoming Tentative Map expiration, the applicant filed a request

to extend the expiration date of the Tentative Map for a "...small period of time" on March 13, 2018.

The project consists of a 14-lot subdivision on an 1.59 acre parcel, including 12 single-family residential lots, four (4) of which are restricted to moderate-income households, common open space, pedestrian paths, all ages play equipment, lighting, landscape, and other improvements. The property is located in the Residential low/medium zone. The project has not been modified since the original approval.

When reviewing a time extension request for any discretionary permit, the City Council must consider if: 1) The form and intensity of the project for which the approval or permit was issued have not been significantly altered, and 2) The conditions or circumstances which supported the findings of fact required for the original approval or permit have not changed and appear unlikely to change within the period of the proposed extension of time. Staff has reviewed the time extension request and conducted an inspection of the subject property. Staff believes that the City Council can make the required findings because the project has not been altered and the conditions which supported the original approval have not changed. Furthermore, any improvement and/or building plans that are submitted are analyzed against the original conditions of approval as well as current code requirements.

The project, as proposed and conditioned in the resolution (**Attachment B**), complies with the Municipal Code.

#### Conclusion:

Staff recommends that the City Council conduct the public hearing and approve the Resolution (**Attachment B**) extending the validity of Tentative Map TM0-000-0061 and Planned Development Permit PDP-150-0002 until April 19, 2020.

#### **RESOLUTION NO.**

RESOLUTION OF THE LEMON GROVE CITY COUNCIL APPROVING A TIME EXTENSION OF APPROVED TENTATIVE MAP TM0-000-0061 LOCATED AT 6800 MALLARD STREET, LEMON GROVE, CALIFORNIA.

WHEREAS, on April 19, 2016, the City Council approved Tentative Map TM0-000-0061 to authorize a subdivision consisting of 12 single-family residential lots, a lot for a private street, and a lot for common open space, on a 1.59 acre parcel located at 6800 Mallard Street, Lemon Grove, California; and

**WHEREAS**, a Negative Declaration of Environmental Impact (ND16-03) was certified with the original approval; and

**WHEREAS**, on March 13, 2018, the applicant submitted a request for a time extension of the expiration date of Tentative Map TM0-000-0061; and

**WHEREAS**, a public hearing was duly noticed and held by the Lemon Grove City Council on May 1, 2018; and

**WHEREAS**, the City Council makes the following findings of fact, as required by Section 17.28.020(K) of the Lemon Grove Municipal Code (LGMC):

- 1. The form and intensity of the project for which the approval or permit was issued have not been significantly altered;
  - The City Council finds that the form and intensity of the approved use or project is unaltered; and
- 2. The conditions or circumstances which supported the findings of fact required for the original approval or permit have not changed and appear unlikely to change within the period of the proposed extension of time;
  - The City Council finds that there has not been a significant change in the conditions or circumstances supporting the original decision; and

**NOW, THEREFORE, BE IT RESOLVED** that the City Council of the City of Lemon Grove, California hereby approves an extension of the expiration date of Tentative Map TM0-000-0061 to April 19, 2020 and an automatic extension of Planned Development Permit PDP-150-0002 to a date consistent with the Tentative Map expiration. The approval of this time extension request is subject to all of the conditions of approval of Tentative Map TM0-000-0061 and Planned Development Permit PDP-150-0002 as outlined in City Council Resolution No. 2016-3406 and Resolution No. 2016-3407 and to the current Regional Stormwater Permit, Building and Fire Codes.

1111

1111



## PLANNING PERMIT APPLICATION

Development Services Department / Planning Division 3232 Main Street, Lemon Grove, CA 91945 Phone: 619-825-3805 Fax: 619-825-3818 www.lemongrove.ca.gov

APPLICATION REQUEST- SELECT ALL THAT APPLY – (SU    Zoning Clearance (ZC)	BJECT TO OTHER PERMIT REQUIREMENTS)  Tentative Parcel Map (TPM) - 4 or fewer lots Certificate of Compliance (CC) Zoning Amendment (ZA) Specific Plan Amendment (SPA) General Plan Amendment (GPA) Modification of Time Extension for tentative map Appeal of Substantial Conformance Review of
APPLICANT: Lillian Weiland Infill Bevelopment	PHONE: (619) 334- 5200
ADDRESS: 771 Jamacha Road #516	FAX:
El Cojur, CA 92019	EMAIL: infilldevelopment @ yahoo.com
PROPERTY OWNER: Mallard Cart Homes, LLC.	PHONE:
ADDRESS:	FAX:
	EMAIL:
CONTACT PERSON: Lillian Weiland  ADDRESS: 771 Jamache Road 7516  El Corn, CA 92019  *If applicant or property owner is a trust, partnership, or corpora all trustees, partners, or officers, as applicable.	PHONE: (619) 334-5200 FAX: EMAIL: Illian Einfill develorment with tion, please attach record(s) of ownership listing
PROJECT NAME: Mallard Court	
PROJECT ADDRESS: 6800 Mallard Street	ACREAGE NA
7002000117711022111 111	ACREAGE: 1.59
DETAILED DESCRIPTION OF PROPOSED PROJECT USE, S  Merelopment & construction of 12 sf	TRUCTURE, AND IMPROVEMENT:

Rev. November 2015



March 14, 2018

Mike Viglione Planning Department City of Lemon Grove 3232 Main Street Lemon Grove, CA 91945 MAR 1 3 2018

DEVELOPMENT SERVICES

RE: Final Map Extension

Dear Mike,

Please accept this letter as our request for a map extension on Tentative Map TMO-000-0061 and Planned Development Permit PDP-150-0002.

This project was approved on April 19, 2016 with a 2 year period in which to final the map. The Development Services Department approved our grading and improvement plan package in May of last year and issued a bonding package. Due to the large bonding amounts and the large construction financing amount, and the current financial environment, it has taken this long to finalize the financial end of the project.

As a result, we are now ready to begin construction, but the map will run out during our construction period. Therefore, we require an extension for a small period of time.


Please call if you have any questions or need more information.

David L. Weiland

Sincerely

771 Jamacha Road #516 El Cajon, California 92019 619-334-5200 p 619-334-5800 f

# TM0-000-0061 Time Extension



250

0 62.5 125

Feet

375



# !.LEMON GROVE CITY COUNCIL AGENDA ITEM SUMMARY

Item No Mtg. Date _ Dept	May 1, 2018					
Item Title:	Item Title: Ordinance No. 449 – Approval of the Downtown Specific Plan (General Plan Amendment GPA-180-0001) Authorizing a Comprehensive Amendment to the Downtown Village Specific Plan and Expansion of the Specific Plan Area (219 total acres)					
Staff Conta	ct: David De Vries, Development S Michael Viglione, Assistant Pla					
Recommen	dation:					
1) Conduc	t the second reading, by title only, ar	nd adopt Ordinance No. 449 (Attachment A)				
amendment Department exhibits. The expansion regulatory designation developme economic developme economic developme economic developme economic developme economic developme economic developme economic developme economic developme economic development economic d	7, 2018, the City Council introduced ats to Exhibits A & B as it relates to relate of Toxic Substance Control and his ordinance approves the Downto and update of the 2005 Downtown of document that defines and regulates an development, design, circulation and opportunities near the City's tradevelopment, place making and ballulti-modal circulation network to spur and downtown. Mitigation Measures in ential impacts to below a level of signay 31, 2018.	Ordinance No. 449 (Attachment A) along with sponse to comments from Helix Water District, Caltrans and amendments to the circulation own Specific Plan (DSP) which includes an Village Specific Plan. The DSP will serve as a so Downtown Lemon Grove's density, land use and growth. The DSP seeks to leverage ansit stations to energize downtown through lanced circulation supported by a pedestrian the growth and development required to realize included in the environmental assessment will gnificance. If adopted, the ordinance becomes				
Fiscal Impa		otive Program (SCID) grant is funding the DSD				
i.	ntal Review:	ntive Program (SGIP) grant is funding the DSP.				
		☐ Negative Declaration				
	ject to review rically Exempt	<ul><li>☐ Negative Declaration</li><li>☐ Mitigated Negative Declaration</li></ul>				
Public Infor		23 magatoa rogativo Dobiatation				
□ None	Notice to Stakeholders     Notice to St					
∠ inotice b	oublished in local newspaper					

#### Attachments:

A. Ordinance No. 449 (GPA-180-0001)

#### **ORDINANCE NO. 449**

# AN ORDINANCE OF THE CITY OF LEMON GROVE CITY COUNCIL APPROVING THE DOWNTOWN SPECIFIC PLAN (GPA-180-0001) AND CERTIFYING MITIGATED NEGATIVE DECLARATION (ND18-01)

**WHEREAS**, the Community Development Element of the 1996 Lemon Grove General Plan anticipated the preparation of a specific plan for the traditional downtown commercial district at Broadway and Lemon Grove to optimize village redevelopment efforts and achieve community objectives; and

**WHEREAS,** the City Council adopted the Broadway Commercial Project Specific Plan (SP92-01) providing land use regulation for the Home Depot site at 7530 Broadway on July 20, 1992 with subsequent amendments; and

**WHEREAS,** the City Council adopted the Downtown Village Specific Plan on June 7, 2005 with subsequent amendments; and

**WHEREAS,** on March 3, 2015, the City Council approved Resolution 2015-3315 authorizing the submittal of a grant application for the Downtown Village Specific Plan Expansion Project; and

WHEREAS, on July 24, 2015, the City Council received a Notice of Smart Growth Incentive Program Planning Grant Award of \$175,000 from SANDAG; and

WHEREAS, on November 17, 2015, the City Council approved a professional services agreement with Rick Engineering for the preparation and execution of the Downtown Village Specific Plan Expansion Project; and

**WHEREAS,** on January 5, 2016, the City Council approved a revised professional services agreement with Rick Engineering to provide additional economic, land use, and traffic analysis; and

WHEREAS, on August 27, 2016 and December 10, 2016, City Staff held Community Workshop #1 and Community Workshop #2 to engage the community on key issues and opportunities of the Downtown Village Specific Plan Expansion; and

**WHEREAS,** on April 8, 2017, City staff held a City Council Workshop to provide public outreach findings and consultant recommendations; and

**WHEREAS**, on April 17, 2018, the City Council duly noticed and held a public hearing to consider the Specific Plan Amendment (GPA18-001); and

WHEREAS, a Negative Declaration of Environmental Impact (ND18-01) regarding the Specific Plan Amendment (GPA18-001) will be filed subsequent to its adoption and the approval of the proposed project by the City Council; and

**WHEREAS**, the City Council finds that this Specific Plan Amendment is necessary for the public interest and is consistent with the purpose and intent of the Specific Plan and Lemon Grove General Plan; and

WHEREAS, the City Council finds that this Specific Plan Amendment is necessary to promote a vibrant and thriving business environment, and leverage development opportunities near the transit station to achieve goals related to economic development, place making, and increased mobility; and

**WHEREAS**, at said public hearing, the City Council finds that the proposed Specific Plan is consistent with Sections 65450-65456 of the Government Code.

**NOW, THEREFORE, BE IT RESOLVED** that the City of Lemon Grove City Council hereby:

- **SECTION 1.** Finds and determines that the facts set forth in the recitals of this Resolution are declared to be true; and
- **SECTION 2.** Finds and determines that the project deliverables are completed per the scopes of work for the Rick Engineering Professional Services Agreement and for the SANDAG SGIP Grant Agreement to the satisfaction of City staff and the City Council and finds that the final deliverables fulfill the SANDAG SGIP Grant requirements; and
- **SECTION 3.** Certifies the adequacy of the Mitigated Negative Declaration of Environmental Impact (ND18-01); and
- SECTION 4. Approves General Plan Amendment GPA-180-0001 and adopts the Downtown Specific Plan (Exhibit A) as a comprehensive update and expansion to the existing Downtown Village Specific Plan, expands the boundaries of Special Treatment Area I, dissolves Special Treatment Area III, and extends the boundaries of Special Treatment Area V west to the realigned intersection of Lemon Grove Avenue and North Avenue (Reference Figure 1.2-4 in Exhibit A); and
- **SECTION 5.** Rescinds the 2005 Downtown Village Specific Plan and subsequent amendments and the 1992 Broadway Commercial Project Specific Plan which governs the Home Depot site and subsequent amendments; and
- **SECTION 6.** Exempts applications deemed complete prior to the effective date of this Ordinance from the regulations of the Downtown Specific Plan (Exhibit A), including any resulting changes to fees and/or infrastructure or fair share costs, for a period of two years from the effective date of this ordinance.

Exhibit "A" - DRAFT Downtown Specific Plan

Available at: <a href="https://www.tinyurl.com/dvspe">www.tinyurl.com/dvspe</a>

Exhibit "B" - DRAFT Mitigated Negative Declaration ND18-01 w/ MMRP

Available at: <a href="https://www.tinyurl.com/dvspe">www.tinyurl.com/dvspe</a>

# LEMON GROVE SANITATION DISTRICT AGENDA ITEM SUMMARY

Item No.         4           Mtg. Date         May 1, 2018           Dept.         Public Works		
Item Title: Review of the F	iscal Year 2018-2019	<b>Proposed Sewer Service Charge</b>
Staff Contact: Mike James	, Assistant City Manag	er / Public Works Director
Recommendation:		
Provide direction to staff reg	garding the proposed F	Fiscal Year 2018-2019 sewer service charge.
Item Summary:		
five consecutive years from F Board expressed an interest	Fiscal Year (FY) 2017- in reducing the recom to present findings fro	ard) approved a 5.75 percent rate increase for 18 to FY 2021-22. At the time of approval, the nmended rate increase if at all possible in the m its most recent analysis to review the sewer
Fiscal Impact:		
None.		
Environmental Review:		
Not subject to review		☐ Negative Declaration
☐ Categorical Exemption, Se	ection	☐ Mitigated Negative Declaration
Public Information:		
None     □	Newsletter article	☐ Notice to property owners within 300 ft.
☐ Notice published in local r	newspaper	☐ Neighborhood meeting
Attachments:		
A. Staff Report		
B. Dexter Wilson Engineering Memorandum dated April		

#### LEMON GROVE SANITATION DISTRICT STAFF REPORT

ltem	No.	4

Mtg. Date <u>May 1, 2018</u>

Item Title: Review of the Fiscal Year 2018-2019 Proposed Sewer Service Charge

Staff Contact: Mike James, Assistant City Manager / Public Works Director

#### Discussion:

On May 2, 2017, the Sanitation District Board (Board) approved a 5.75 percent rate increase for five consecutive years from Fiscal Year (FY) 2017-18 to FY 2021-22. At the time of approval, the Board expressed an interest in reducing the recommended rate increase if at all possible in the future. Staff is now returning to present findings from its most recent analysis to review the sewer service charge for FY 2018-19.

Staff, working with a Dexter Wilson Engineering, Inc. (DWE), reviewed the District's current expenditures in relation to its budget, the anticipated charges from the City of San Diego for the transportation and treatment of sewage from the District, and any future pure water costs that have changed since the initial five year study. After reviewing of the District's revenues and expenditures, DWE determined in a memorandum (Attachment B) that the previously approved rate increase in FY 2018-19 may be reduced without significantly jeopardizing the fiscal health of the District through FY 2021-22.

Staff presents the Board with an option for consideration and discussion:

- 1. Decrease the recommended rate increase of 5.75 percent for FY 2018-19 to 2.875 percent; and
- 2. Maintain the 5.75 percent rate increase at 5.75 percent for FY 2019-20 to FY 2021-22.

Should the District Board approve staff's recommendation, staff will return to the District Board on May 15, 2018 with a recommendation to introduce and conduct a first reading of an ordinance reflecting the recommended rate changes.

#### **Conclusion:**

Staff recommends that the Sanitation District Board provide direction to staff regarding the proposed Fiscal Year 2018-2019 sewer services charge.

#### DEXTER WILSON ENGINEERING, INC.

DEXTER S. WILSON, P.E. ANDREW M. OVEN, P.E. STEPHEN M. NIELSEN, P.E. NATALIE J. FRASCHETTI, P.E. STEVEN J. HENDERSON, P.E.

MEMORANDUM 151-007

TO: Mike James, City of Lemon Grove

FROM: Dexter S. Wilson P.E., Dexter Wilson Engineering, Inc.

Natalie Fraschetti P.E., Dexter Wilson Engineering, Inc.

DATE: April 19, 2018

SUBJECT: FY18/19 Sewer Service Charges for the Lemon Grove Sanitation

District

#### BACKGROUND

In December 2015, the Lemon Grove Sanitation District (District) retained the services of NBS to conduct a sewer rate study, the final version of which was presented to the District Board at its February 7, 2017 meeting. Subsequently, on May 2, 2017, the Board adopted Ordinance No. 28 to increase the sewer service charges at the rates identified as Alternative #1 in the NBS study. The Ordinance No. 28/Alternative #1 charges and corresponding annual percentage increases are shown in Table 1.

2234 FARADAY AVENUE • CARLSBAD, CA 92008 • (760) 438-4422 • FAX (760) 438-0173

Mike James April 19, 2018 Page 2

TABLE 1 ORDINANCE NO. 28 PROPOSED ANNUAL SEWER SERVICE CHARGES					
Item		Fiscal Year			
	2017-2018	2018-2019	2019-2020	2020-2021	2021-2022
Sewer Service Charge	\$ 584.98	\$ 618.61	\$ 654.18	\$ 691.79	\$ 731.57
Increase over Prior Year	5.75%	5.75%	5.75%	5.75%	5.75%

Ordinance No. 28 was adopted on May 2, 2017

#### RECOMMENDATION

Since adoption of Ordinance No. 28, there have been changes to the baseline assumptions utilized in the expense projections with respect to the City of San Diego's (City) Pure Water Program. As this program represents a significant portion of the District's projected expenses, it is recommended to revise the percent increase of 5.75% (as adopted in Ordinance No. 28) to an increase of 2.875%, resulting in a Fiscal Year 18/19 Sewer Service Charge of \$601.80. The basis of the recommendation is described below.

#### Item No. 1 - Pure Water Program Funding

It was previously contemplated that agencies would fund the project on a pay-as-you-go basis. The City is now pursuing bond funding of the program.

#### Item No. 2 - FY19 Expenditure Projection

The NBS analysis assumed FY19 Metro expenses would be approximately \$3.9 million. Actual expenses are not what were anticipated as the current potential FY19 Metro expenses (FY19 Budget plus FY17 Audit) are projected to be approximately \$3.0 million.

Mike James April 19, 2018 Page 3

#### Item No. 3 - Pure Water Program Costs

The total cost of the Pure Water Program has increased by approximately 13% from \$1,226,014,000 to \$1,387,841,280.

Although the decision to bond fund the Pure Water Program and the projection of FY19 Metro expenses decrease the District's short-term liabilities, the overall cost of the Pure Water Program has increased. Bond payments are anticipated to begin in the 2023; however, the City has not yet provided what the anticipated payment about will be. As such, it is recommended that the District proceed with a rate increase at half of the previously approved increase (a 2.875% increase over FY17/18 rather than 5.75%). The revision is summarized in Table 2.

TABLE 2 RECOMMENDED REVISION TO FY18/19 SEWER SERVICE CHARGE				
Item	Adopted for FY18/19 per Ord. No. 28	Proposed FY18/19		
Sewer Service Charge (SSC)	\$ 618.61	\$ 601.80		
% Increase to FY17/18	5.75%	2.875%		

DSW:NF;ps

# LEMON GROVE CITY COUNCIL AGENDA ITEM SUMMARY

Item No.         5           Mtg. Date         May 1, 2018           Dept.         Public Works	
Item Title: Acceptance of the Pavement Man	agement Program Report
Staff Contact: Mike James, Assistant City Mar	nager / Public Works Director
Recommendation:	
Adopt a resolution (Attachment B) accepting (Attachment B – Exhibit 1).	g the pavement management program report
Item Summary:	
Engineers, CHTD (NCE) to update the paveme last updated in 2010 and has been used to estal in the City's street network. In April 2018, NCE	ssional services agreement to Nichols Consulting on the management program (PMP). The PMP was blish a prioritization of streets receiving treatment completed the draft report. Since that time, city e the draft report to produce the final produce
This staff report ( <b>Attachment A</b> ) highlights ke information about updating the PMP, and describ	ey objectives in the report, provides additional bes next steps for the PMP moving forward.
Fiscal Impact:	
NCE agreement total is an amount not to exceed The funding sources is the TransNet Fund (Acco	
Environmental Review:	
Not subject to review     ■     Not subject to review     ■     Not subject to review     ■     Not subject to review     ■     Not subject to review     ■     Not subject to review     Not s	□ Negative Declaration     □
Categorical Exemption, Section	☐ Mitigated Negative Declaration
Public Information:	
<ul><li>None</li><li>Newsletter article</li><li>Notice published in local newspaper</li></ul>	<ul><li>Notice to property owners within 300 ft.</li><li>Neighborhood meeting</li></ul>
Attachments:	
A. Staff Report	

B. Resolution

# Attachment A

### LEMON GROVE CITY COUNCIL STAFF REPORT

Item No. <u>5</u>

Mtg. Date <u>May 1, 2018</u>

Item Title: Acceptance of the Pavement Management Program Report

Staff Contact: Mike James, Assistant City Manager / Public Works Director

#### Background:

The City of Lemon Grove last updated its pavement management program (PMP) in 2010. Since then staff used the schedule and treatment types called for in the PMP to make up the list of streets treated as a part of its annual street rehabilitation capital improvement project.

Similar to the process followed in 2010, an update to the PMP will evaluate the condition of the street network to calculate a new pavement condition index (PCI) in order to prepare a five-year plan to repair the City's street network.

On November 7, 2017, the City awarded a professional services agreement to Nichols Consulting Engineers, CHTD (NCE) to update the PMP. In April 2018, NCE completed the draft report. Since that time, city and NCE staff have worked together to revise the draft report to produce the final product (Attachment B – Exhibit 1).

#### Discussion:

One of the most difficult tasks that a Public Works Department is charged with is to accurately forecast the rate of pavement deterioration over time. There are several variables that come into play that degrade street segments faster than others, such as:

- Age (since the age of many streets is unknown and pavements degrade at an exponentially faster rate as they age),
- Adequacy of drainage,
- Quality of the original construction, and
- Traffic volumes (which includes the percentage of heavy vehicular travel).

For these reasons staff continues to re-evaluate pavement conditions to ensure that the pavement system is rehabilitated in the most cost-effective manner possible. Furthermore, the type of treatment is a critical component of the PMP because matching the best treatment with the current condition of the street segment is vital to prolonging the street system.

#### Objectives of the PMP:

NCE identified four objectives when completing the PMP update. Staff listed the objectives with a brief description below.

- 1. *Implementation* Assist the City with creating and implementing a PMP by inventorying the street sections and creating a document that will allow strategic decisions to be made by the City Council.
- 2. *Inspections* Perform walking inspections of the entire street network and recommend the property PCI.

# **Attachment A**

- 3. Strategies Discuss and recommend the appropriate maintenance and rehabilitation (M&R) strategies.
- 4. Budgetary Analysis Based on all known and estimated funding sources, create a budget analysis that will treat the existing system. Additionally, determine what the M&R funding needs are of the City.

#### PMP Update Process:

In February 2018, NCE performed a walking inspection of the entire street network, which consisted of approximately 70 centerline miles of streets of which 10.8 miles are arterials, 17.6 miles are collectors, 41.1 miles are residential, and 0.5 miles are parking lots. After the inspection, NCE concluded that the City's weighted (by area) PCI is 60. This is a fair condition.

Next, NCE reviewed the maintenance and rehabilitation (M&R) strategies with City staff. This process specifically focused on the selection of an appropriate and most effective treatments such as slurry seals or overlays and determining an accurate unit cost. City staff provided unit costs based on recent bid information that the City and other surrounding agencies have recently received. Once M&R alternatives were established NCE entered the information into StreetSaver for a five-year budgetary analysis based on the amount of funds the City anticipates to receive as well as what it would take to achieve a set PCI goal(s).

In close discussions with NCE, City staff concluded that there should be four funding scenarios that account for PCI goal(s) and deferred maintenance costs during the next five-year period.

- 1. Scenario 1: City's Budget (\$1.4 million): With a street M&R budget of \$1.4 million, approximately \$282,000 per year, the network PCI is expected to decrease from 60 to 51 and the deferred maintenance will increase from \$18.7 million to \$34.4 million by Fiscal Year (FY) 2022-23.
- 2. Scenario 2 (staff recommended): City's Budget with Senate Bill 1 (SB 1) Funds (\$3.2 million): The City will receive a total of \$1.8 million SB 1 funding for street rehabilitation for the next five years. It makes a total of \$3.2 million for the analysis period. The network PCI is expected to decrease to 53 and the deferred maintenance will increase to \$33.3 million by FY 2022-23.
- 3. Scenario 3: Maintain a PCI at 60 (\$9 million): Approximately \$9 million is required to maintain the citywide average PCI at 60; however, the deferred maintenance will continue to increase to \$28.7 million by the end of FY 2022-23.
- Scenario 4 (NCE recommended): Improve PCI by 1 Point per Year (\$13.4 million) –
  Approximately \$13.4 million is required for the City to improve the network PCI one point
  each year. The Citywide average PCI will improve to 65 and the deferred maintenance
  will increase to \$26 million by FY 2022-23.

#### Next Steps:

Pending the City Council's approval of the PMP and the final recommendation to move forward with a scenario, the next step will be for NCE to perform deflection testing on roads that are recommended for structural improvement, including overlays, mill-and-fills, reclamation, and reconstruction. Roads that are only recommended for preventative maintenance treatments will not be tested.

Staff posed the question to NCE regarding what deflection testing is and what are some of the specific details to describe how this process will work in the City, the following information was provided by NCE:

# Attachment A

Deflection testing will be used to assess subgrade support, through correlation of subgrade stiffness to R-value, as well as determine required overlay thickness in accordance with the Caltrans Highway Design Manual (HDM) procedure in Section 635.1. Deflection testing will be performed using NCE's Dynatest model 8002 Falling Weight Deflectometer (FWD). The FWD generates a load that closely simulates a loaded moving truck tire. The load generated by the FWD is measured with a load cell, and the deflection of the pavement in response to that load is measured using an array of nine high-precision geophones. Using this load and deflection data, the stiffness of the pavement system as a whole can be computed, and in conjunction with layer thickness information the elastic modulus of individual pavement layers can be determined through a process known as back calculation. FWD testing at a single location takes approximately one minute allowing for far more test locations with less disruption to traffic than is possible through destructive testing such as coring and laboratory testing. Pavement designs based on FWD data can address the actual in-situ variability of existing subgrade any payement materials that are to be re-used in place. In contrast. coring is limited to a much smaller number of test locations, and laboratory results are subject to differences between in-situ conditions and laboratory conditions. For example, laboratory R-value testing is performed at a standard compaction and moisture content that may or may not reflect actual field conditions.

Based on the deflection testing results, the streets identified for treatment may change in the next five-years. If the street list significantly changes (e.g. greater than 25 percent change in street listing), staff will return to the City for review, discussion and approval.

#### **Conclusion:**

That the City Council adopts a resolution (**Attachment B**) accepting the Pavement Management Program Report (**Attachment B – Exhibit 1**).

# **Attachment B**

#### **RESOLUTION NO. 2018 -**

# RESOLUTION OF THE CITY COUNCIL OF THE CITY OF LEMON GROVE, CALIFORNIA ACCEPTING THE PAVEMENT MANAGEMENT PROGRAM REPORT

**WHEREAS**, in 2010 the City Council approved the City's pavement management program (PMP) report; and

**WHEREAS**, the pavement management program is an analysis of the street network which generates a pavement condition index; and

**WHEREAS**, on November 7, 2017, the City awarded a professional services agreement to Nichols Consulting Engineers (NCE) to update the PMP; and

**WHEREAS,** NCE identified four objectives to include in the final PMP report that included inventorying of street sections, performing walking inspections of all street segments, recommending appropriate maintenance and rehabilitation strategies, and use estimated funding sources to complete a budget analysis; and

**WHEREAS**, in April 2017, NCE completed and submitted the final report to the City; and **WHEREAS**, the City Council has reviewed and accepted the report (*Exhibit 1*).


**NOW, THEREFORE, BE IT RESOLVED** that the City Council of the City of Lemon Grove, California hereby:

- 1. Accepts the final Pavement Management Program Report (Exhibit 1); and
- 2. Authorizes the City Manager or her designee to manage the project close out process.

///// /////

# Attachment B - Exhibit 1


Due to the documents size, the Pavement Management Program Final Report may be accessed and downloaded from this link: <a href="https://www.tinyurl.com/2018PMP">www.tinyurl.com/2018PMP</a>.



# **Pavement Management Program**

Final Report 2018 Update





# **City of Lemon Grove**

Public Works Department 3232 Main Street Lemon Grove, CA 91945

# **City of Lemon Grove**

# Pavement Management Program 2018 Update

**Final Report** 

Submitted to:

City of Lemon Grove Public Works Department 3232 Main Street Lemon Grove, CA 91945

April 2018



# **Table of Contents**

Background	1
Study Objectives	1
Scope of Work	2
Pavement Network and Current Condition	2
Current Maintenance and Rehabilitation Practices	20
Budget Needs	9
Budget Scenarios	11
Scenario 1: City's Budget (\$1.4 Million)	13 14
Summary	16
Conclusions	19





# Appendix A:

Quality Control Plan (QCP)

# Appendix B:

Section Description Inventory

Section PCI Listing: Sorted by Street Name Section PCI Listing: Sorted by Descending PCI

#### Appendix C:

Preventive Maintenance and Rehabilitation (M&R) Decision Tree

#### Appendix D:

Budget Needs:

Budget Needs - Projected PCI/Cost Summary Report

## Appendix E:

Scenario 1-4:

Cost Summary Report Network Condition Summary Report

#### Appendix F:

Sections Selected for Treatment Scenario 1 - 2

### Appendix G:

GIS Maps

Current Network Condition (2018)
Projected Network Condition (2022/23)
Scenarios 1-4





# **List of Tables**

Table 1: Pavement Network and Condition Summary4
Table 2: Pavement Condition Breakdown by Functional Class and Condition Category
5
Table 3: Results of Budget Needs
Table 4: Summary of Results for Scenario 1
Table 5: City's Total Budget with SB 1 Funds
Table 6: Summary of Results for Scenario 2
Table 7: Summary of Results for Scenario 3
Table 8: Summary of Results for Scenario 4
List of Figures
Figure 1: Pavement Condition Categories
Figure 2: Examples of Streets with Different PCIs4
Figure 3: Pavement Network Breakdown by Condition Category
Figure 4: Arterial Pavement Network Breakdown by Condition Category
Figure 5: Collector Pavement Network Breakdown by Condition Category
Figure 5: Collector Pavement Network Breakdown by Condition Category
Figure 6: Residential Pavement Network Breakdown by Condition Category
Figure 6: Residential Pavement Network Breakdown by Condition Category





# City of Lemon Grove Pavement Management Program 2018 Update

Figure 11:	PCI vs. Deferred Maintenance for Scenario 314
Figure 12:	PCI vs. Deferred Maintenance for Scenario 4
Figure 13:	PCI Comparisons between Scenarios16
Figure 14:	Deferred Maintenance Comparisons between Scenarios17
Figure 15:	Resulting Pavement Network Condition Breakdown for Budget Scenarios





# **Background**

NCE was selected by the City of Lemon Grove to perform an update of their Pavement Management Program (PMP). The goal of this project is to update the PMP with current pavement conditions and to perform funding analyses to help inform and educate policy makers.

Broadly, a "... pavement management system is designed to provide objective information and useful data for analysis so that ... managers can make more consistent, cost-effective, and defensible decisions related to the preservation of a pavement network." In other words, a PMP is designed to assist cities with answering questions such as:

- · What does the City's street network consist of and what are their conditions?
- How will the condition of the City's maintained streets respond over time under the existing funding levels?
- What maintenance and rehabilitation strategies exist to improve the current street conditions?
- What is the backlog of maintenance and rehabilitative work that should be done in order to achieve the City's pavement condition goal?
- · What are the future maintenance and rehabilitation needs?
- What are the street repair priorities?
- How much funding is needed in order to maintain or improve current conditions?

In order to answer the questions above, the City uses a PMP software called StreetSaver®. StreetSaver® is a software program developed by the Metropolitan Transportation Commission (MTC), and it is the most widely used PMP in California. This was first implemented in 2010, and the average pavement condition index (PCI) was 61.

# **Study Objectives**

The objectives of this study were to:

- Implement a PMP to assist the City with inventorying their street sections and to assist policy makers in making decisions regarding street maintenance.
- Perform pavement condition inspections of the entire street network and determine the PCI.
- Develop appropriate maintenance and rehabilitation (M&R) strategies.
- Perform budgetary analysis and determine the M&R funding needs.

Finally, this report links the recommended repair program costs to the City's current and projected budget alternatives to improve the overall network condition. It also assesses

<sup>&</sup>lt;sup>1</sup> AASHTO "Guidelines for Pavement Management Systems". American Association of State Highway and Transportation Officials, Washington DC, July 1990.





the adequacy of existing revenues to meet the recommended maintenance needs, and maximizes the return from expenditures by:

- Implementing a multi-year street M&R program;
- · Developing a preventive maintenance program; and
- · Selecting streets for the most cost effective repairs.

# Scope of Work

The scope of work included performing pavement condition inspections on the entire street network. The inspections were completed in February 2018 using the walking inspection method.

Note that the condition inspections did not address non-pavement issues such as traffic, safety and street hazards, geometric issues, drainage issues, or immediate maintenance needs. As part of this task, a Quality Control Plan (QCP) was developed and implemented, and a copy is included in Appendix A.

Upon completion of the data collection activities, NCE reviewed M&R strategies with the City staff. This included the selection of appropriate and the most effective treatments such as surface seals or overlays, and the determination of unit costs. The unit costs are based on recent bid tabs from the City and surrounding agencies. Once appropriate M&R alternatives were defined, they were entered into the StreetSaver® database for budgetary analyses.

NCE next performed a budget needs analysis using a period of five years with an annual inflation rate of 3%. This identified M&R requirements for each street section and determined the total M&R requirements over the analysis period under various funding levels.

# **Pavement Network and Current Condition**

The City of Lemon Grove is responsible for the repair and maintenance of approximately 70 centerline miles of streets of which 10.8 miles are arterials, 17.6 miles are collectors, 41.1 miles are residentials, and 0.5 miles are parking lots which are under functional classification Other. Streets or pavements are one of the City's most valuable assets, and the replacement value is estimated to be approximately \$92.9 million. Note that this does not include the value of other non-pavement street components, such as curb and gutters, sidewalks, drainage etc.

PCI, a measurement of pavement grade or condition, ranges from 0 to 100. A newly constructed street will have a PCI of 100, while a failed street will have a PCI of 25 or less. The pavement condition is primarily affected by the climate, traffic loads and volumes, subgrade failure, construction materials and age. Some of the distresses manifested by the pavement as it ages or fails are:





## Asphalt Concrete (AC) Pavement:

- Alligator (Fatigue) Cracking
- Block Cracking
- Distortions
- Longitudinal/Transverse Cracking
- · Patching and Utility Cut Patching
- Rutting/Depression
- Raveling
- Weathering

## Portland Cement Concrete (PCC) Pavement:

- Corner Break
- Divided Slab
- Faulting
- Linear Cracking

- Patching and Utility Cuts
- Scaling/Map Cracking/Crazing
- Spalling (Corner and Joint)

Figure 1 illustrates the definitions of the pavement condition categories. Streets in "Fair" condition includes streets with both non-load related (e.g. weathering or raveling) and load related (e.g. alligator cracking) distresses. Since these distresses are markedly different, the treatments used to address these conditions are also different, as are the costs of these treatments. Generally, streets with load-related distress are more expensive to repair. The two categories of distress are identified by II (non-load related) and III (load related). StreetSaver® will assign the appropriate treatments and costs to streets identified within each category.

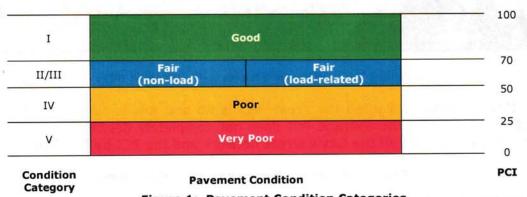


Figure 1: Pavement Condition Categories

The photos in Figure 2 illustrate streets with a range of PCIs.







Figure 2: Examples of Streets with Different PCIs

The City's average weighted (by area)<sup>2</sup> PCI is 60 and this is considered to be a "Fair" condition. However, the average PCI does not completely describe the street network. Table 1 is a summary of the City's street network and the PCI by functional class.

**Table 1: Pavement Network and Condition Summary** 

Functional Class	Centerline Mileage	Lane Miles	# of Sections	Pavement Area (sf)	% Pavement Area	Weighted Average PCI
Arterial	10.8	24.2	68	2,021,081	16.3%	62
Collector	17.6	42.5	96	3,576,718	29.0%	59
Residential	41.1	81.4	315	6,643,758	53.8%	60
Other	0.5	1.0	7	113,040	0.9%	74
Network	70.0	149.1	486	12,354,597	100.0%	60

<sup>&</sup>lt;sup>2</sup> The weighted average PCI is a result of multiplying the area of each street section by the PCI of that section, totaling all sections together and then dividing by the total of the network areas or functional classification.





Table 2 and Figure 3 show the summary of network condition by condition category. Approximately 43.9 percent of the City's streets are in "Good" condition, 42.3 percent are in either "Fair" or "Poor" condition, and 13.8 percent are in the "Very Poor" category.

Table 2: Pavement Condition Breakdown by Functional Class and Condition Category

Condition Category	PCI Range	Arterial	Collector	Residential	Other	Entire Network
Good (I): PCI 70-100	70-100	5.9%	13.0%	24.4%	0.6%	43.9%
Fair (II/III): PCI 50-69	50-69	7.7%	5.7%	6.4%	0.1%	19.9%
Poor (IV): PCI 25-49	25-49	1.6%	7.3%	13.3%	0.2%	22.4%
Very Poor (V): PCI 0-24	0-24	1.2%	2.9%	9.7%	0.0%	13.8%
Total (%)		16.4%	28.9%	53.8%	0.9%	100.0%

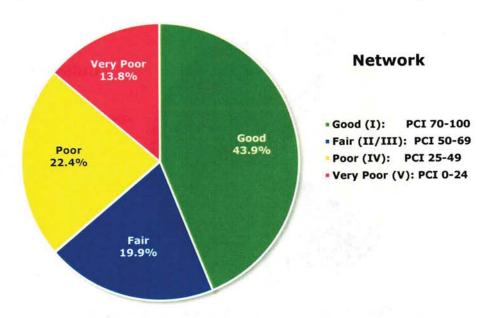


Figure 3: Pavement Network Breakdown by Condition Category

Figures 4 to 6 show the distribution of pavement conditions for different functional classifications. Note that the arterial network has the lowest percentage of "Very Poor" condition streets.



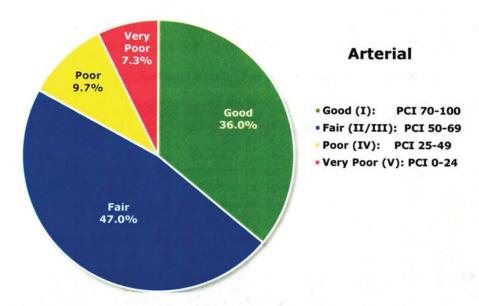


Figure 4: Arterial Pavement Network Breakdown by Condition Category

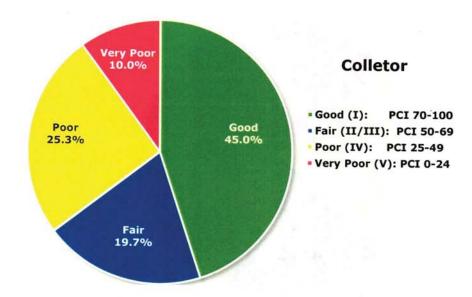


Figure 5: Collector Pavement Network Breakdown by Condition Category



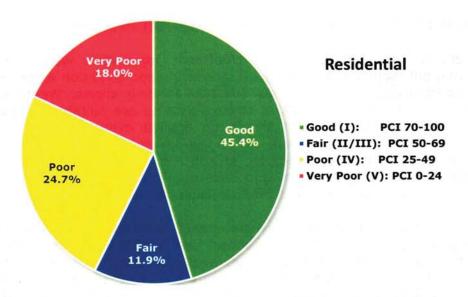


Figure 6: Residential Pavement Network Breakdown by Condition Category

Appendix B contains the detailed PCI listing for all City maintained streets. The City's average network PCI lies five-points lower than the 2016 statewide average of 65. Figure 7 illustrates PCI comparisons between Lemon Grove and surrounding cities using information gathered from 2016 California Statewide Local Streets and Roads Needs Assessment.

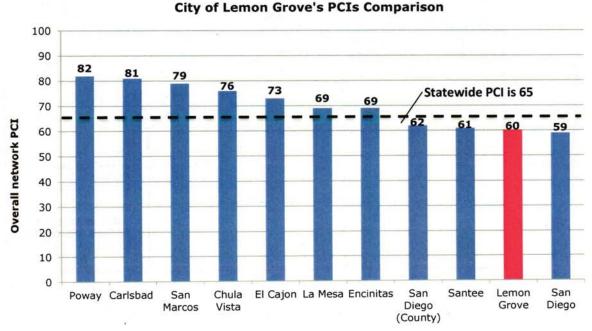


Figure 7: PCI Comparison with Other Agencies



## **Current Maintenance and Rehabilitation Practices**

In meetings with staff, alternative treatment approaches were discussed with the underlying philosophy of keeping good streets in good condition while also rehabilitating and reconstructing poor streets as available funding allows. Preventive maintenance treatments such as slurry seals or micro-surfacing are suitable for pavements in the "Good" condition category and should be applied every five to seven years if the pavement condition is appropriate. When the pavement condition deteriorates to lower PCIs, overlays and reconstruction should be performed. These are considered "rehabilitation or reconstruction" and base repairs are commonly used as preparatory work prior to overlays. A detailed M&R decision tree is included in Appendix C.

Figure 8 illustrates that pavement maintenance follows the old colloquial saying of "pay now or pay <u>more</u> later". History has shown that it costs less to maintain streets in good condition than to repair streets that have failed. By letting pavements deteriorate, streets that once cost \$2.20 - \$2.30 per square yard (SY) to seal may, in a few years, cost as much as \$53.25 - \$86.25 per SY to reconstruct, and with rising material costs, the timeliness of repairs becomes more critical.

The pavement deterioration curve shown by the blue line describes how pavements deteriorate over time. In general, arterials will be expected to have a service life of 20 years, while those for residential streets may exceed 30 years.

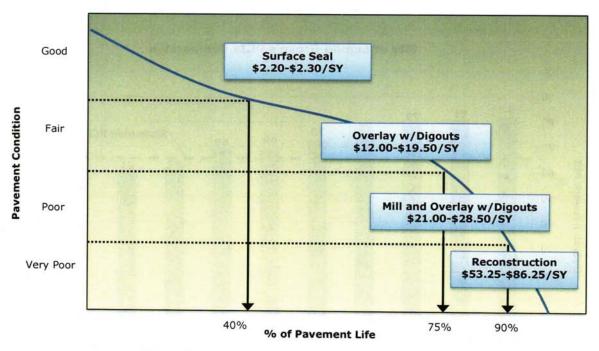


Figure 8: Costs of Maintaining Pavements over Time





# **Budget Needs**

Once the pavement condition has been determined, and the appropriate maintenance treatments determined, then it is possible to determine the funding needs for the City's streets. Simplistically, the StreetSaver® program seeks to answer the following questions:

If funding is not a constraint, how much money is needed to bring the pavement condition to a state of good repair? And maintain it at that level over the next five years?

Therefore, based on the principle that it costs less to maintain streets in good condition than those in poor condition, StreetSaver® will develop a funding strategy that will improve the overall condition of the streets and then maintain it at that level. The condition of each street determines the appropriate treatment and cost from the decision tree.

For example, if Lansing Drive has a PCI of 39, and the appropriate treatment is a mill and overlay with digouts, then the area of the pavement section is multiplied by the unit cost and the total treatment cost determined. Additional maintenance treatments over the next five years will also be applied (e.g. slurry seal) to preserve it.

Using this process, the entire street network for the City was evaluated in this fashion for potential treatment costs and summed. This results in maintenance needs of approximately \$37 million over the next five years at an annual inflation rate of three percent. If the City follows the needs funding strategy recommended by the program, the average PCI will increase to the mid-80s. If however, no funding is allocated to street pavement maintenance over the next five years, the streets will deteriorate and the network PCI will drop to 48. The results of the budget needs analysis are summarized in Table 3.

In essence, the funding level or maintenance needs determined illustrates the level of expenditures required to raise the pavement condition to a network PCI in the mid-80s and also eliminates the maintenance backlog. Of the \$37 million in maintenance needs, approximately \$0.9 million (approximately 2.4 percent) is programmed for preventive maintenance, while the rest is allocated for more costly rehabilitation and reconstruction treatments. Again, preventive maintenance includes treatments such as surface seals, while rehabilitation includes overlays.

It should be noted that the prediction models in StreetSaver® may result in a more conservative performance because the impacts of newer and more cost-effective technologies are not included. For example, if improved materials are utilized, e.g. asphalt-binder with rubber or polymers, the actual performance of these treatments may be under-stated by the models. However, if the City assesses the pavement conditions regularly, the prediction of future conditions will continue to improve.





Table 3: Results of Budget Needs

Fiscal Year	Current	18/19	19/20	20/21	21/22	22/23	Total
Budget Needs	N/A	\$18.7 M	\$5.1 M	\$3.1 M	\$8.0 M	\$2.0 M	\$37.0 M
Rehabilitation	N/A	\$18.2 M	\$5.0 M	\$2.9 M	\$8.0 M	\$2.0 M	\$36.1 M
Preventive Maintenance	N/A	\$0.5 M	\$0.1 M	\$0.2 M	\$0.0 M	\$0.0 M	\$0.9 M
Untreated PCI	60	59	56	53	50	48	N/A
Treated PCI	60	79	81	81	85	85	N/A

Note that in this analysis, the total funding needed is "front-loaded" i.e. it is less expensive to repair the streets in the first year than in subsequent years due to the effect of deferring maintenance and inflation. Although very few agencies can afford this "front loaded" approach, it highlights the next treatments each street section needs and becomes a reference point for all other funding scenarios.

The first year's budget need of \$18.7 million is also the City's current deferred maintenance.

Note: Deferred maintenance consists of pavement maintenance, preservation, and rehabilitation activities that are needed, but cannot be performed due to lack of funding. It is also referred to as the unfunded backlog. Shrinking budgets have forced many cities and counties to defer much needed pavement maintenance activities. By deferring these activities, not only does the frequency of citizens' complaints about the condition of the pavement network increase, but the cost to repair these streets rises as well.



# **Budget Scenarios**

Having determined the five-year maintenance needs of the City's street network, the next step in developing a cost-effective M&R strategy is to conduct a "what-if" analysis. Using the StreetSaver® budget scenario module, the impacts of the City's budget can be evaluated. This module seeks to answer the following questions:

If funding is constrained, what is the most cost-effective way to spend the funds? What are the consequences on the PCI and deferred maintenance? Which streets will be prioritized for repairs and when will they be repaired?

The program determines the effects of the different funding scenarios on PCI and deferred maintenance. By examining the effects on these performance measures, the advantages and disadvantages of different funding levels and maintenance strategies become clear. The following scenarios were performed:

**Scenario 1: City's Budget (\$1.4 Million)** – With a street M&R budget of \$1.4 million, approximately \$282,000 per year, the network PCI is expected to decrease from 60 to 51 and the deferred maintenance will increase from \$18.7 million to \$34.4 million by fiscal year (FY) 2022/23.

Scenario 2: City's Budget with Senate Bill 1 (SB 1) Funds (\$3.2 Million) — The City will receive a total of \$1.8 million SB 1 funding for street rehabilitation for the next five years. It makes a total of \$3.2 million for the analysis period. The network PCI is expected to decrease to 53 and the deferred maintenance will increase to \$33.3 million by FY 2022/23.

Scenario 3: Maintain PCI at 60 (\$9 Million) – Approximately \$9 million is required to maintain the citywide average PCI at 60; however, the deferred maintenance will continue to increase to \$28.7 million by the end of FY 2022/23.

**Scenario 4: Improve PCI by 1 Point per Year (\$13.4 Million)** – Approximately \$13.4 million is required for the City to improve the network PCI one point each year. The Citywide average PCI will improve to 65 and the deferred maintenance will increase to \$26 million by FY 2022/23.

More detailed results of the budget needs and scenarios can be found in Appendix D and E.





# Scenario 1: City's Budget (\$1.4 Million)

This scenario shows the impact of the City's budget of \$1.4 million for five years, \$282,000 per year. Of this, approximately 50 percent is allocated for preventive maintenance to maximize the benefit of preventive maintenance and preserve the pavement in a good condition. As a result, the City's network PCI will decrease to 51 by FY 2022/23. The deferred maintenance will increase from \$18.7 million to \$34.4 million. By the end of the analysis period, 30.9 percent of the network will be in the "Very Poor" condition category compared to 13.8 percent in February of 2018. Table 4 and Figure 9 summarize the results from Scenario 1. Street sections selected for treatment under this funding level are included in Appendix F.

Fiscal Year Current 18/19 19/20 20/21 21/22 22/23 Total **Budget Needs** N/A \$281,805 \$281,751 \$281,971 \$281,885 \$280,791 \$1,408,203 Rehabilitation N/A \$137,180 \$132,356 \$139,125 \$134,721 \$134,115 \$677,497 Preventive N/A \$144,625 \$149,395 \$142,846 \$147,164 \$146,676 \$730,706 Maintenance Deferred \$18.7 M \$18.5 M \$23.0 M \$25.9 M \$32.8 M \$34.4 M N/A Maintenance **Treated** 60 59 57 55 53 51 N/A **Network PCI** 

Table 4: Summary of Results for Scenario 1

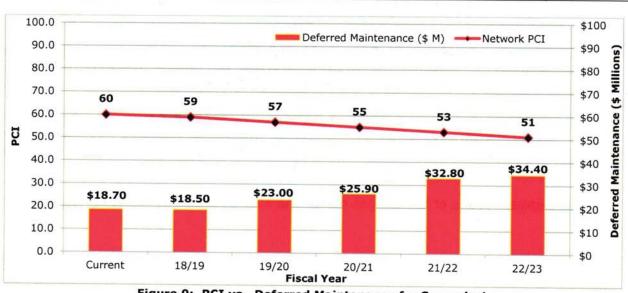


Figure 9: PCI vs. Deferred Maintenance for Scenario 1



# Scenario 2: City's Budget with SB 1 Funds (\$3.2 Million)

The City will receive a total of \$1.8 million from SB 1 funding for street rehabilitation in addition to the current budget. This is a total of \$3.2 million for the next five years. Table 5 shows the details of this funding level for each year. With the additional \$1.8 million, City's network PCI will decrease to 53 by the end of FY 2022/23, and the deferred maintenance will increase to \$33.3 million. Table 6 and Figure 10 summarize the results from Scenario 2. Street sections selected for treatment under this funding level are also included in Appendix F.

Fiscal Year	18/19	19/20	20/21	21/22	22/23	Total
City's Budget	\$282,000	\$282,000	\$282,000	\$282,000	\$282,000	\$1,410,000
SB 1 Funds	\$194,000	\$250,000	\$400,000	\$450,000	\$500,000	\$1,794,000
Total Budget	\$476,000	\$532,000	\$682,000	\$732,000	\$782,000	\$3,204,000

Table 5: City's total Budget with SB 1 Funds

Table 6: Summary of Results for Scenario 2

Fiscal Year	Current	18/19	19/20	20/21	21/22	22/23	Total
Budget Needs	N/A	\$475,903	\$531,762	\$681,931	\$730,397	\$776,297	\$3,196,290
Rehabilitation	N/A	\$236,634	\$263,242	\$476,230	\$581,438	\$741,852	\$2,299,396
Preventive Maintenance	N/A	\$239,269	\$268,520	\$205,701	\$148,959	\$34,445	\$896,894
Deferred Maintenance	\$18.7 M	\$18.3 M	\$22.5 M	\$25.1 M	\$31.7 M	\$33.3 M	N/A
Treated Network PCI	60	60	58	56	55	53	N/A

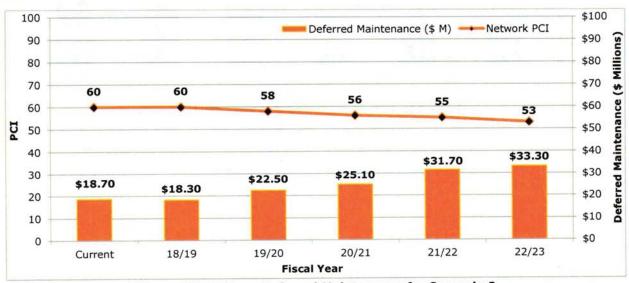


Figure 10: PCI vs. Deferred Maintenance for Scenario 2





# Scenario 3: Maintain PCI 60 (\$9 Million)

Approximately \$9 million is required in order to maintain the citywide average PCI at 60 for five years. The deferred maintenance will increase from \$18.7 million to \$28.7 million by the end of the analysis period. Table 7 and Figure 11 summarize the results from Scenario 3.

**Fiscal Year** Current 18/19 19/20 20/21 21/22 22/23 Total **Budget Needs** \$0.6 M N/A \$1.9 M \$1.9 M \$2.3 M \$2.3 M \$9.0 M Rehabilitation N/A \$0.2 M \$1.7 M \$1.7 M \$2.2 M \$2.3 M \$8.1 M **Preventive Maintenance** N/A \$0.4 M \$0.2 M \$0.2 M \$0.1 M \$0.0 M \$0.9 M **Deferred Maintenance** \$18.7 M \$18.1 M \$21.0 M \$22.5 M \$27.0 M \$28.7 M N/A **Treated Network PCI** 60 60 60 60 60 60 N/A

Table 7: Summary of Results for Scenario 3



Figure 11: PCI vs. Deferred Maintenance for Scenario 3



# Scenario 4: Improve PCI by 1 Point per Year (\$13.4 Million)

In order to improve the network PCI by one point per year, the City will need to spend a total of \$13.4 million in five years. Approximately 93 percent of the budget will be allocated to rehabilitation. The deferred maintenance will increase to \$26 million by the end of FY 2022/23, while the City's network condition will reach to the statewide average PCI of 65. Table 8 and Figure 12 summarize the results from Scenario 4.

Fiscal Year	Current	18/19	19/20	20/21	21/22	22/23	Total
Budget Needs	N/A	\$1.2 M	\$2.5 M	\$2.9 M	\$3.5 M	3.3 M	\$13.4 M
Rehabilitation	N/A	\$0.7 M	\$2.4 M	\$2.8 M	\$3.4 M	\$3.2 M	\$12.5 M
Preventive Maintenance	N/A	\$0.5 M	\$0.1 M	\$0.1 M	\$0.1 M	\$0.1 M	\$0.9 M
Deferred Maintenance	\$18.7 M	\$17.5 M	\$20.1 M	\$20.7 M	\$26.1 M	\$26.0 M	N/A
Treated Network PCI	60	61	62	63	64	65	N/A

Table 8: Summary of Results for Scenario 4

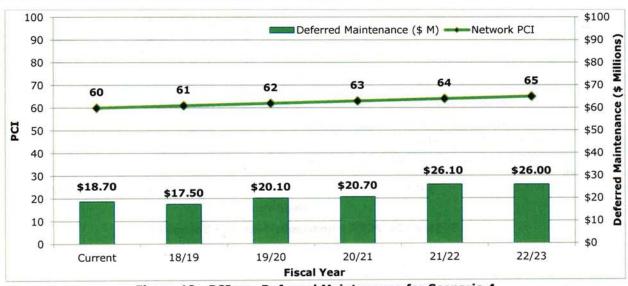


Figure 12: PCI vs. Deferred Maintenance for Scenario 4





# Summary

Figure 13 compares the resulting PCIs for each of the scenarios. The City's current budget of \$1.4 million (Scenario 1) will result in a nine-point decrease in the PCI from 60 to 51 by FY 2022/23. Scenario 2 will have a seven-point drop. Scenario 3 indicates that a total budget of \$9 million will maintain the citywide average PCI at 60 for five years. Finally, by increasing the total budget to \$13.4 million, the City will increase the network PCI by one point per year to reach 65 by FY 2022/23. GIS maps showing the City's current PCI condition as well as the projected FY 2022/23 conditions for these Scenarios are included in Appendix G.

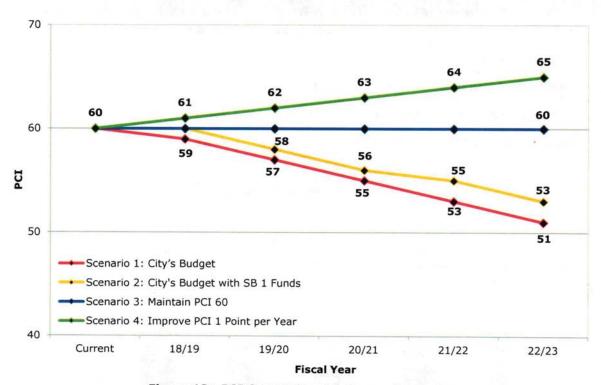


Figure 13: PCI Comparisons between Scenarios



Figure 14 illustrates that all scenarios show increases in deferred maintenance. Scenarios 1 and 2 show 84 to 78 percent increase at the end of the analysis period. Scenarios 3 and 4 will result in a 54 percent and 39 percent increases in deferred maintenance, respectively.

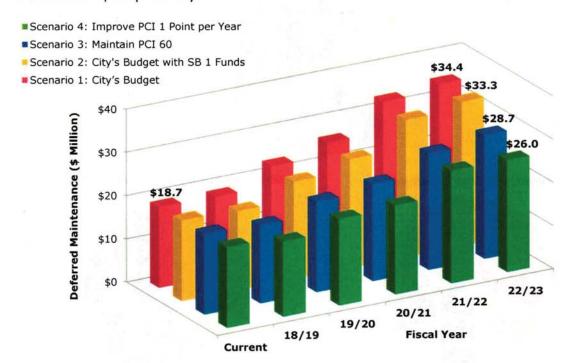


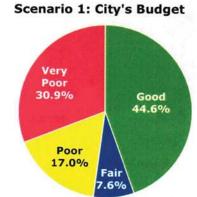
Figure 14: Deferred Maintenance Comparisons between Scenarios

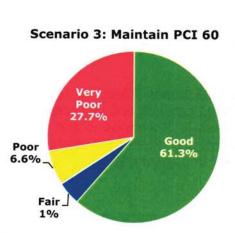
Figure 15 on the next page compares the change in the pavement condition distribution for each of the budget scenarios. Currently, approximately 43.9% of the street network falls into "Good" condition category.

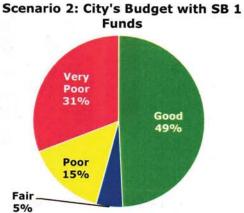
In Scenarios 1 and 2, the percentages of the streets under "Good" condition will slightly increase, but approximately a half of the street network will fall under "Poor" and "Very Poor" conditions. As the funding increases in Scenarios 3 and 4, more streets in the "Poor" category will be rehabilitated and most streets in "Good" category will be surface sealed, resulting in significant improvements in the pavement condition.











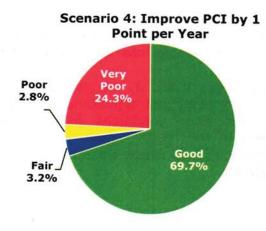


Figure 15: Resulting Pavement Network Condition Breakdown for Budget Scenarios



### Conclusions

The City of Lemon Grove has a substantial investment in its street network with an estimated total replacement cost of \$92.9 million. Overall, the street network is in "Fair" condition with a citywide average PCI of 60. 36.2% of the City's streets fall in either the "Poor" or "Very Poor" condition categories. At the current funding levels of \$1.4 million, there is a downward trend in PCI projected over the next five years. In addition, the cost of deferred maintenance under the City's budget will continue to grow dramatically.

### a. Pavement Funding

The City's five-year projected funding level for pavements is approximately \$1.4 million. At this funding level, the network PCI will decrease to 51 by FY 2022/23. In addition, the percentage of streets in the "Very Poor" condition will increase from 13.8% to 30.9%.

If sufficient funding is unavailable for street M&R, the average PCI is expected to decrease and the deferred maintenance or unfunded backlog will increase. The higher backlog will result in increased future costs as more capital intensive treatments (such as reconstruction) will be required. Repairs are deferred until less expensive treatments (such as surface seals or overlays) are no longer effective.

NCE recommends that the City considers increasing the annual pavement funding to increase the PCI to 65 (Scenario 4). This funding level will increase the "Good" condition streets from 43.9 percent to 69.7 percent of the network.

Senate Bill 1(SB 1) is providing additional funding to municipalities for street preservation and rehabilitation; with this extra funding, there is an increase in construction projects and the use of street treatment materials. This is resulting in increased construction bids as resources become stretched. We would recommend that the City carefully monitor their construction costs and be ready to adapt to the changes.

#### b. Pavement Maintenance Strategies

It is also recommended that the City consider other treatment options. Microsurfacing can be an appropriate treatment for preventive maintenance; full-depth reclamation (FDR) and cold-in-place recycling (CIR) are also alternatives to reconstruction.

#### c. Re-inspection Strategies

In order to monitor future pavement performance and on-going maintenance needs, NCE recommends this inventory update be done regularly.

# d. Maintenance and Rehabilitation Decision Tree





The M&R decision tree and the associated unit costs should be reviewed and updated annually to reflect new construction techniques and changing costs so the funding analysis remains reliable and accurate.

#### e. Next Steps

To summarize, we recommend that the City consider the following steps:

- Establish well-funded preventive M&R programs.
- As maintenance treatments change, the City should seek alternative treatments such as micro-surfacing, full-depth reclamation (FDR) and cold-inplace recycling (CIR).
- Review and update the M&R decision tree and associated unit costs annually if funding analyses are updated annually.
- Take full advantage of SB 1 funding and pursue additional pavement funding sources to reach the funding level in Scenario 4. Some examples of funding sources are listed below:

#### Federal

- Community Development Block Grants (CDBG)
- Congestion Mitigation & Air Quality Improvement (CMAQ)
- Surface Transportation Block Grant Program
- Highway Safety Improvement Program (HSIP)

#### State

- State Transportation Improvement Program (STIP)
- Active Transportation Program (ATP)
- Vehicle License Fee (VLF)
- CalRecycle grants
- Transportation Development Act (TDA)

#### Local

- Local sales taxes
- Development Impact Fees
- Traffic impact and transportation mitigation fees
- Utility tax
- Parking and various permit fees
- Parcel taxes





# **Appendix A**

**QC Plan** 





Fountain Valley, CA

17050 Bushard St., Suite 200 Fountain Valley, CA 92708 The contents of this report is the confidential property of NCE and should not be copied, modified, retransmitted, or used for any purpose except with NCE's written authorization.



# **TABLE OF CONTENTS**

1. Int	troduction	1
1.1.	Objectives	1
1.2.	Structure	1
2. Qu	ality Control Plan	2
2.1.	Condition Inspection Procedures	2
2.2.	Accuracy Required For Data Collection	2
2.3.	Inspectors' Qualifications and Experience	4
3. Saf	fety Procedures	5



# 1. Introduction

When performing data collection in any field, the need for quality control is paramount. This need for quality data is essential for accurate planning, analysis and design. NCE's "Quality Assurance Management Plan" (QAMP) affirms that:

"NCE is dedicated to achieving technical and management excellence and to delivering professional engineering and environmental services that meet or exceed our clients' needs. NCE's Quality Assurance/Quality Control (QA/QC) Program is designed to achieve these goals. This QA Management Plan (QAMP) describes NCE's QA Program, which is based on four principles: client satisfaction, employee participation, problem prevention, and continuous quality improvements."

NCE's QAMP establishes minimum quality standards for performance and procedures for assuring that our clients receive quality service. It requires the participation of employees at every level. It encourages Project Managers and technical staff to take pride in their work and responsibility for ensuring that the work is done correctly the first time. The program is designed to reduce the incidence of problems related to quality and results in implementation, where necessary, of corrective actions and modification of work procedures to minimize the incidence of future problems.

NCE has also prepared detailed and specific Quality Control Plans for projects, and the most notable example is for the **Long Term Pavement Performance (LTPP) – Western Regional Support Contract** for the Federal Highway Administration. This is a 150 page document that covers data collection on highways, including deflection, profile, pavement distresses, traffic, maintenance and rehabilitation history, materials testing and sampling as well as a document control.

# 1.1. Objectives

This document constitutes a formal Quality Control Plan (QCP) for the City of Lemon Grove. The focus is on data collection issues as part of the pavement management update.

Specifically, it is intended for the 2018 Pavement Management Update. The focus is on the collection of network-level pavement distress data (defined by NCHRP Synthesis 401 *Quality Management of Pavement Data Collection*, as "Network-level data collection involves collection of large quantities of pavement condition data, which is often converted to individual condition indices or aggregated into composite condition indices.")

### 1.2. Structure

The following components are addressed in this QCP:

- Condition inspection procedures used
- Accuracy required for data collection
- Inspector qualifications and experience
- Safety



# 2. Quality Control Plan

# 2.1. Condition Inspection Procedures

The governing document in performing condition inspections for the City of Lemon Grove is ASTM D6433-11 "Standard Practice for Roads and Parking Lots Pavement Condition Index (PCI) Surveys." Both asphalt concrete (AC) and Portland cement concrete (PCC) pavements are included in this protocol. The following distresses are collected for each pavement type.

### Asphalt Concrete (AC) Pavements

- 1. Alligator (fatigue) cracking
- 2. Block cracking
- 3. Distortions
- 4. Longitudinal and transverse cracking
- 5. Patching and utility cut patching
- 6. Rutting/depression
- 7. Raveling
- 8. Weathering

# Portland Cement Concrete (Jointed)

- 1. Corner break
- 2. Divided slab
- 3. Faulting
- 4. Linear cracking
- 5. Patching & utility cuts
- 6. Scaling/map cracking/crazing
- 7. Spalling

Any exceptions to the above procedures will be discussed with the City before any inspections are performed. These are usually related to distresses or situations that are not covered in the manuals. Examples include slippage cracks, roller check marks or edge cracking on streets with no curbs and gutters. Others include the use of seals or opengraded asphalt concrete mixes. Any modifications will be documented and submitted to the City for approval.

All distress or condition inspections are performed as walking inspections, and a minimum 10% sampling rate is utilized. Field crews are typically composed of a one-person crew teaming up when required for higher volume facilities such as arterials. The sample units for this project will be based upon the length and width of the street sections. This data will be collected to match the existing management sections of StreetSaver®.

# 2.2. Accuracy Required For Data Collection

The accuracy required for data collection has two components, both of which are further described in the following paragraphs.

- Re-inspections
- PCI comparisons with past inspections

# 2.2.1 Re-Inspection "Check"

At least five percent of all inspections are randomly re-inspected by other team members. A different inspector will review these sites and determine the revised pavement distress measurements. If the initial inspection is determined to be inaccurate, the original inspector is given refresher training before being allowed to continue with any further inspections.



Should the data be inaccurate for a certain day, all the data for that day will be re-inspected following refresher training to ensure accuracy.

# **Acceptability Criteria**

At the time of re-inspection, the actual distresses will be re-inspected and verified, and any corrections made, if necessary. Distress types and severities must be the same and remeasured quantities within  $\pm 10\%$  of the original measured quantity.

If corrections are required on more than 10% of the re-inspected sample units, then an additional 5% will be re-inspected. This will continue until all more than 95% of the re-inspected sections meet the acceptability criteria.

# 2.2.2 PCI Comparison with Past Inspections

As another level of quality control, the new PCIs are compared with the previous PCIs. If they differ by more than  $\pm 10$  PCI points, these sections are automatically flagged for further investigation.

# If PCI Increases 10 points:

The section is investigated to see if a maintenance and rehabilitation event has occurred since the last inspection, but which has not been recorded. This can only be resolved with feedback from the City. Typically, it may include activities such as:

- Crack sealing activities changes medium or high severity cracking to low severity
- Patching activities alligator cracking that has been removed and patched, so that the resultant PCI is increased.
- Surface seals
- Overlay

Therefore, an up-to-date maintenance and rehabilitation history file in the StreetSaver® database is desirable, both for historical accuracy as well as to provide additional quality control.

## If PCI Decreases 10 points:

The section is checked to see if the average deterioration rate (usually 3 to 4 points per year) is exceeded. If the drop in PCI is within the range of what is acceptable, no further action is required. If the drop is more than the acceptable range, a re-inspection will be performed. The default performance curves in the pavement management software form the basis for what is acceptable.



# 2.3. Inspectors' Qualifications and Experience

All NCE's inspectors are required to attend formal training on condition distress inspections. For example, any of NCE's inspectors working on the LTPP project are required to attend a week-long training workshop every year to maintain their certifications. The Regional Transportation Commission (RTC) of Washoe County requires inspectors to be calibrated prior to performing any work using the ASTM D6433 protocols (also known as the pavement management inspections).

For pavement management inspections, NCE's technicians underwent the OCTA technician certification exercise held in May 2017.

Similarly, in agencies that use the StreetSaver® system, NCE's inspectors attend the distress training conducted by the Metropolitan Transportation Commission (MTC). After the formal training, they work with an experienced inspector before they are allowed to work on their own. Within the first month of working on their own, up to 20% of their work is checked weekly. Any necessary corrections are made immediately.

Finally, NCE conducts a one-day training and calibration workshop for all NCE staff involved with data collection. This is conducted once a year.

Inspector Name	Date of StreetSaver Training	Training Conducted by:
Franc Escobedo	March 6, 2017	Roger Smith
Jacob Rajnowski	March 6, 2017	Roger Smith
David Bivins	March 6, 2017	Roger Smith



# 3. Safety Procedures

NCE administers a health and safety program in compliance with the Nevada Occupational Safety and Health Act (Section 618.383) and Cal OSHA Title VIII, Section 3203. The program is documented in NCE's Workplace Safety Program Manual.

Generally, the safety procedures include:

- Inspectors to wear a Class 2 safety vest at all times;
- · Flashing beacon on all vehicles utilized for inspections; and
- Stopped vehicles to be parked at locations away from moving traffic (e.g. nearby parking, shoulders etc.).

On streets where there is a high volume of traffic or high speeds, additional measures may be necessary, such as:

- · Inspections to occur during off-peak periods or on weekends;
- Additional inspector to watch out for traffic; and
- · Traffic flaggers in extreme cases.

In extreme cases where it is not possible to walk on the pavement surface, inspections will be performed from sidewalks or raised medians. However, this is extremely rare for city or county roads/streets; this is most often encountered on state highways, and lane closures are the most likely option at this point.

All NCE inspectors are required to annually update their online safety programs as administered by "Click Safety". Class Taken are:

- C2 Cal PPE
- C2 Workzone Traffic Control
- C2 Workzone Traffic Safety Tips
- G2 Cal/OSHA Heat Illness



# **Appendix B**

# **Section Description Inventory**

I. PCI List Sorted by Street Name
II. PCI List Sorted by Descending PCI



# Section Description Inventory Report

This report lists a variety of section description information for each of the City's pavement sections. It lists the street and section identifiers, limits, functional class (FC), surface type, number of lanes, lengths, widths, and inspected 2018 PCI.

All of the City's pavement sections are included in the report. The report is sorted alphabetically by Street Name and Section ID and by descending PCIs. The field descriptions in this report are listed on the next page.

:	
Header	Description
STREET ID	Street identification in StreetSaver® unique for each street
STREET NAME	The name of the street as indicated by street signs in the field
SECTION ID	Section identification in StreetSaver® unique for each section of one street
BEG LOCATION	Beginning limit of the section
END LOCATION	Ending limit of the section
70	Functional Classification (A - Arterial, C - Collector, R - Residential/Local, O - Other)
SURFACE TYPE	Surface Type (AC = Asphalt Concrete Pavement, AC/PCC = AC Overlay of PCC Pavement, AC/AC = AC Overlay of AC Pavement, PCC = Portland Cement Concrete Pavement)
LANES	Number of lanes of the section
LENGTH (FT)	Length of the section in feet
WIDTH (FT)	Average width of the section in feet
AREA (SF)	Area of the section in square feet
LAST M&R DATE	Date of the last treatment on the section
LAST M&R TREATMENT	Type of the last treatment on the section
INSPECTION DATE	Last pavement inspection date
INSPECTED PCI	Average inspected PCI for the section.





# City of Lemon Grove 2018 PMP Update PCI List - Network Summary

Functional Class	Centerline Mileage	Lane Miles	# of Sections	Pavement Area (sf)	% Pavement Area	Weighted Average PCI
Arterial	10.8	24.2	68	2,021,081	16.3%	62
Collector	17.6	42.5	96	3,576,718	29.0%	65
Residential	41.1	81.4	315	6,643,758	53.8%	09
Other	0.5	1.0	7	113,040	%6.0	74
Total	70.0	149.1	486	12,354,597	100.0%	09

Inspected	75	59	51	5	100	17	10	100	200	2	200	40	10	0/	2	99	36	22	41	84	95	100	20	80	26	20		1,	CI	3/	27	28	9	59	93	82	83	22	8	68	44	71	70	35	23	61	77	09	95	59	06	34	95	40	80	51	68	65	89	66	57	85	19	200	10	16
Inspected	02/04/2018	02/04/2018	02/04/2018	02/04/2018	02/04/2018	02/07/2018	02/06/2018	02/06/2018	02/02/20/20	02/07/2010	07/07/2010	02/06/2010	02/06/2018	02/06/2018	02/06/2018	02/06/2018	02/06/2018	02/06/2018	02/04/2018	02/02/2018	02/03/2018	02/04/2018	02/02/2018	02/06/2018	02/02/2018	02/06/2018	03/06/3018	02/00/2010	02/06/2018	02/06/2018	02/04/2018	01/30/2018	01/30/2018	02/02/2018	02/04/2018	02/06/2018	02/06/2018	02/02/2018	02/07/2018	02/04/2018	02/04/2018	02/04/2018	02/04/2018	02/04/2018	02/08/2018	02/08/2018	02/08/2018	02/08/2018	02/08/2018	02/20/2018	02/08/2018	02/03/2018	02/08/2018	02/03/2018	02/08/2018	02/03/2018	02/08/2018	02/03/2018	02/03/2018	02/08/2018	02/03/2018	02/08/2018	02/03/2018	02/08/2018	02/03/2018	02/03/2018
Last M&R Treatment						2000	CUTO CEAL AND CLUDDY CEAL	CHIL SEAL AND SLUKKI SEAL	SCORM, LIFE II	CUID CEAL AND CLIDBO CEAL	CHIL SEAL AND SLUKKI SEAL	TATO VOCITIO CITA AND CITIO	CHIP SEAL AND SLUKKY SEAL	CHIP SEAL AND SLUKRY SEAL	CHIP SEAL AND SLURRY SEAL	CHIP SEAL AND SLURRY SEAL			SLURRY, REAS TYPE II	PASS QB	SLURRY, TYPE II			PASS OB												ARAM SYSTEM II	ARAM SYSTEM II			PASS QB		PASS QB	PASS OB																							
Last M&R					05/17/2017	2000110000	08/01/2006	04/10/2017	04/10/2017	**********	03/15/5011	**********	09/12/2011	09/12/2011	09/12/2011	09/12/2011			11/28/2012	08/01/2009	04/10/2017			08/01/2009												08/01/2009	08/01/2009			11/30/2010		08/01/2009	08/01/2009																							
Area (sf)	17,874	29,875	32,396	27,675	9,720	25777	37,200	11 000	0000	7 503	2600	2,093	18,570	17,850	11,268	15,015	12,957	2,400	13,056	54,196	16,813	34,584	45.050	23.002	27 420	15 312	21 153	201/15	10,848	9,800	22,704	12,188	16,980	7,755	7,368	5,610	36,822	17,241	17,241	5,162	22,202	31,752	16,800	34,020	62,396	28,560	37,536	37,882	4,960	18,072	21,184	32,967	21,120	40,209	20,398	10,500	13,891	25,992	25,992	15,328	12,600	20,398	42,271	057,120	20 533	15,060
width	27	25	56	25	50	33	57	34	30	36	07	000	30	45	36	71	21	15	34	34	23	33	25	31	30	24	33	200	97	40	33	22	30	55	24	30	34	21	21	59	34	24	24	28	38	30	32	31	32	36	32	37	32	39	31	30	58	54	24	32	36	31	41	30	31	30
Length	662	1,195	1,246	1,107	486	644	0791	350	202	200	262	293	619	425	313	715	617	160	384	1,594	731	1,048	1.802	742	914	638	044	244	849	245	889	554	999	141	307	187	1,083	821	821	178	653	1,323	700	1,215	1,642	952	1,173	1,222	155	502	299	891	099	1,031	658	350	479	958	958	479	350	658	1,031	000	662	502
Lanes	2	2	2	2	2	7	7	2	,,	2 0		-	,	7	7	2	2	2	2	2	2	2	2	2	2	2	,	,	7	7	2	2	2	2	2	2	2	-	-	2	2	2	2	2	3	2	2	2	2	2	2	2	2	2	2	2	3	2	2	2	2	7	2	7 6	2	2
Surface	A	A	A	V	0	0	۷.	< 0	,				Κ.	K	4	4	٧	A	A	0	0	A	A	0	V	V		ξ.	4	×	A	٧	٧	٧	A	A	٧	A	A	×	٧	0	0	A	A	A	A	٧	A	A	٧	A	٧	A	V	A	٧	4	A	V	V	V .	۷.	× <	2 4	V
FC S	U	O	U	U	æ i	~	×	2 0	۷ ۵	2 0	2 (	,	ار	u	٥	U	U	æ	×	×	œ	æ	æ	~	a	a		2 6	×	0	×	æ	æ	æ	æ	×	æ	æ	æ	æ	æ	æ	×	æ	A	A	A	٧	٧	A	٧	V	A	A	ď	A	٧	<	V	V	V	×	۷.	4		4
End Location	MALLARD ST	DAVENTRY ST	DARTMOOR DR	MADERA ST	EVELYN ST	S CDS	GOLDEN AV	SAN ALTOS BI	SAN ALIOS PL	PACIFIC AV	DATIONA SI	ELDURA SI	ENGLEWOOD DR	SKYLINE DR	MOROSE ST	WASHINGTON ST	DEBCO DR	EOP	JAYNA PL	S CITY LIMIT	TVE	SAN ALTOS PL	TAFT ST	WASHIGTON ST	FNGI FWOOD DR	FDMA'S CT	DISCAN IN	KUSSAN LN	CABERNEI WY	S END	SAN PASQUAL ST	EL PRADO AV	MAIN ST	S CDS	MT VERNON ST	SW CDS	SIEGLE DR	WASHINGTON ST	W END	E CDS	SAN MIGUEL AV	MT VERNON ST	BERYL ST	EL PRADO AV	MASSACHUSETTS AV	1222' E/O SWEETWATER RD	HARRIS ST (E)			LEMON GROVE WY	NEW JERSEY AV	WASHINGTON ST	BUENA VISTA AV	KEMPF ST	OLIVE ST	GROVE ST	LEMON GROVE AV	LEMON GROVE AV	GROVE ST	OLIVE ST	KEMPF ST	BUENA VISTA AV	WASHINGTON ST	NEW JERSET AV	WEST ST (W)	SWEETWATER RD
Beg Location	MT VERNON ST	MALLARD ST	DAVENTRY ST	DARTMOOR DR	MADERA ST	GOLDEN AV	WASHINGTON ST	N CDS	EL PRADO AV	BRUADWAT	PACIFICAV	GLENCUE DIK	ELDORA ST	ENGLEWOOD DR	SKYLINE DR	MOROSE ST	WASHINGTON ST	DEBCO DR	W CDS	CANTON DR	CYPRESS AV	TANGELOS PL	CANTON DR	ROV ST	FNCENEDA ST	MT VEDNON CT	MI VERNON SI	LERMASCI	RUSSAN LN	MOUNT VERNON ST	N CDS	BONITA ST	EL PRADO AV	ROSEMARY LN	N END	SIEGLE DR	GRAIG ST	W END	WASHINGTON ST	GOLD LAKE RD	NEND	SAN MIGUEL AV	MT VERNON ST	BERYL ST	FEDERAL BL	E CITY LIMIT	MASSACHUSETTS AV	1222' E/O SWEETWATER RD	HARRIS ST (E)	SWEETWATER RD	WEST ST (W)	LEMON GROVE WY	NEW JERSEY AV	WASHINGTON ST	BUENA VISTA AV	KEMPF ST	OLIVE ST	GROVE ST	LEMON GROVE AV	LEMON GROVE AV	GROVE ST	OLIVE ST	KEMPF ST	BUENA VISTA AV	WASHING ON AV	LEMON GROVE WY
Section ID	0100	0150	0200	0300	0400	0100	0100	0100	0100	0100	0070	0100	0200	0300	0400	0200	0090	0200	0100	0100	0100	0100	0100	0100	0010	0000	0000	0500	0300	0100	0100	0100	0200	0100	0200	0100	0100	0100EB	0100WB	0100	0100	0200	0300	0400	0100EB	0100WB	0200EB	0200WB	0300EB	0300WB	0400EB	0400WB	0500EB	0500WB	0600EB	0600WB	0700EB	0700WB	0800EB	0800WB	0900EB	0900WB	1000EB	1000WB	110058	1200EB
Street Name	GOTH STREET	69TH STREET	69TH STREET	69TH STREET	69TH STREET	ACACIA STREET	ADAMS STREET	ALAN COURT	ALBERDI DRIVE	ALFORD STREET	ALFORD STREET	ALTON DRIVE	ALTON DRIVE	ALTON DRIVE	ALTON DRIVE	ALTON DRIVE	ALTON DRIVE	ALTON DRIVE	AMRER DI ACE	ANGELLIS AVENUE	ADCADTA AVENUE	AVAION WAY	DAKEDSCIELD CTOCET	DANCE STIELD STREET	BALDWIN KOAD	BAKION URIVE	BERRY STREET	BERRY STREET	BERRY STREET	BERRY STREET PARK LOT	BERRYLAND COURT	BERYL STREET	BERYL STREET	BETH PLACE	BETH PLACE	RIOSCOM HILL COURT	BLOSCOM HTIL DRIVE	BLOSSOM LANE	BLOSSOM LANF	BILLE LAKE BOAD	BONTA STREET	BONITA STREET	BONITA STREET	BONITA STREET	BOADWAY	BEOADWAY	BEOADWAY	BROADWAY	BROADWAY	BROADWAY	BROADWAY	BROADWAY	BROADWAY	BROADWAY	BROADWAY	BROADWAY	BROADWAY	BROADWAY	BROADWAY	BROADWAY	BROADWAY	BROADWAY	BROADWAY	BROADWAY	BROADWAY	BROADWAY
Street ID	FOTHST	FOTHST	FETHST 69	69THST	69THST	ACACST	ADAMST	ALANCT	ALBEDR	ALFOST	ALFOST	ALTODR	ALTODR	ALTODR	ALTODR	ALTODR	ALTODR	ALTODR	AMREDI	ANGEAV	ADCAN	AVAL MY	AVALTO	BAKESI	BALDKU	BAKIDK	BERRST	BERRST	BERRST	BERLOT	BERRCT	BERYST	BERYST	RETHPI	RETHDI	BLOSCT	BLOSDE	BLOSDA	BLOSEN	BILABO	PELMAN	TSTNOR	TOTAGE	PONIST	BOOMIS	MONOR	MONOR	RECADW	BROADW	BROADW	BROADW	BROADW	BROADW	BROADW	BROADW	BROADW	BROADW	BROADW	BROADW	BROADW	BROADW	BROADW	BROADW	BROADW	BROADW	BROADW





Inspected	95	51	45	30	000	000	100	66	100	2	83	100	20	79	92	88	15		100.	001	6	46	21	29	24	19	83	50	000	10	17	95	95	06	94	25	24	36	22		4	73	81	71	73	77	85	95	100	93	20	85	43	42	80	23	20	12	6.	10	8/	93	t .	80	63	35	44	5	11	47	38
Inspected	02/08/2018	02/08/2018	02/08/2018	02/08/2018	07/00/20	02/00/2010	02/04/2010	02/09/2018	02/01/2010	02/04/2018	02/01/2018	02/02/2018	01/30/2018	01/30/2018	01/30/2018	01/30/2018	01/30/3018	01/20/20/20	02/02/2010	01/30/2010	02/06/2018	02/02/2018	02/06/2018	02/06/2018	02/02/2018	02/02/2018	02/02/2018	03/03/3018	02/02/2010	02/06/2018	02/06/2018	02/02/2018	02/02/2018	02/20/2018	02/01/2018	02/02/2018	02/20/2018	02/03/2018	02/02/2010	07/04/2010	02/04/2018	02/03/2018	02/03/2018	02/03/2018	02/03/2018	02/03/2018	02/03/2018	02/03/2018	02/03/2018	02/04/2018	02/02/2018	02/20/2018	02/06/2018	02/06/2018	02/06/2018	02/06/2018	01/02/20/20	01/20/2010	01/30/2018	02/02/2018	02/01/2018	02/07/2018	02/01/2018	02/01/2018	02/20/2018	02/08/2018	02/08/2018	02/08/2018	02/04/2018	02/04/2018	02/04/2018
Last M&R Treatment								II 30XL Additio	SLUKKT, LIPE II		MILL 1.5"+TRUPAVE+1.5" OL HMA	MILL(1.5")+OL(2")	The second secon	MILL AND THIN OVERLAY	MILL AND THIN OVERLAY				10 100 100 100 100	MILL I.3 +2 HMA OL							PASS OR												00 33¥0	CLINON DEAD TONE TO	SLUKKY, KEAS IYPE II	SLURRY SEAL	SLURRY SEAL	MILL AND THIN OVERLAY	MILL AND THIN OVERLAY	MILL AND THIN OVERLAY		PASS CR 5/16" SCRUB SEAL+ FLUSH COAT		MILL 1.5"+TRUPAVE+1.5" OL HMA							BASS OR	200000		1410 200110	SLUKKY SEAL										SLURRY, REAS TYPE II
Last M&R								2100/01/10	04/10/2017	-	06/05/2012	08/01/2011		08/01/2007	08/01/2007					04/10/2017							08/01/2009												1100/11/00	1102/21/60	11/28/2012	08/01/2006	08/01/2006	08/01/2006	08/01/2006	08/01/2006	08/01/2006	09/12/2011	04/10/2017	06/05/2012							00/01/2000	00/01/000		200011000	08/01/2006										11/28/2012
Area (sf)	31,776	37,882	13.065	28 560	50,500	24044	016/51	0 001	100%	0,030	12,600	34,203	24,198	11,729	58.175	19,227	18 734	0 367	7350	1,339	10,791	8,844	8,310	7,590	6,831	15,652	18.252	17 020	27,020	52,133	43,623	52,440	35,373	16,074	52,288	38,400	17.850	7 930	01000	20,010	47/07	49,280	64,449	52,920	26,600	14,098	10,370	3,604	12,844	16,640	17,091	15,675	8.547	12.870	22.372	33 332	17 400	32 450	20,430	606,67	14,750	17,120	53,304	14,600	009'9	15,903	15,903	3,960	13,377	9,330	16,898
Width	32	31	39	30	32	33	200	07	30	+	+	1	37	37	25	H	31	300	23	22	33	33	30	30	27	26	26	37	t	+			39			+	t	t	t	t	†		31	27	28	38	34	34	38		H	H	33	33	t	36	t	t	t	57	+	$^{\dagger}$	07	1	40	1			21		
ength (#)	993	1,222	335	050	200	453	200	207	231	177	470	877	654	317	2.327	663	604	333	253	222	32/	897	277	253	253	602	702	460	200	1,409	1,179	1,380	206	423	1,376	096	525	240	667	100	110	1,540	2,079	1,960	950	371	305	106	338	416	633	627	259	390	562	1 282	435	634	450	250	369	478	304	584	165	513	513	165	637	311	497
Lanes	2	2	3	, ,	,	,	,	1	2 0	1	7	7	2	2	2	2	2		,	,	7	7	2	2	2	2	1	-	,	7	2	2	2	2	2	2	2	2	4	4	,	2	7	2	2	2	2	2	2	2	2	2	2	2	2	-	, ,	4 0	,	,	- 1	7	,,	7	3	2	2	1	2	2	2
Surface	A	A	A							K (	0	0	A	0	0	A				,	V.	V	A	A	A	A	0			ď	V	0	A	A	A	A	A	4			۷.	A	V	0	0	0	0	0	A	0	A	V	A	<	V	4		,		<	۷.	۷.	۲.	<	A	A	A	A	A	A	¥
5	٨	A	A				٤ ٥	2 0	۷ ۵	2	×	U	U	U	U	æ	0			4	×	×	ď	æ	æ	æ	~	0		¥	×	U	J	C	U	J	8	a	-		¥ (	U	U	U	U	C	U	U	U	×	æ	æ	×	æ	R	2	0	0	۷ ،	2 0	0	0 0	-	~	A	A	A	A	×	æ	œ
End Location	VISTA AV	1222' E/O SWEETWATER RD	MASSACHUSETTS AV	F CITY I TMIT	MODITH AV	an odward	CALANDO DA	CENT	NEW JEDSEY AV	NEW JERSET AV	OKANGE PL	NORTH AV	BROADWAY	PACIFIC AV	SAN MIGUEL AV	DAVIDSON AV	MAIN ST	OI IVE CT	MATRICET	DEODY CT	BERRY SI	LA CORTA ST	CMO DE LAS PALMAS	CMO DE LAS PALMAS	TAFT ST	GLENCOE DR	OSAGE DR	DAIM CT /DEC)	CALLECTO	CALLE SUK	ILDICA ST	WOODROW AV	LANSING DR	FAIRFAX DR	SKYLINE DR	WASHINGTON ST	SKYLINE DR	JAMACHA RD	ELODINE DO	E CDS	E CUS	CHATEAU WY	MASSACHUSETTS AV	NEW JERSEY AV	CYPRESS AV	OLIVE ST	MAIN ST	LEMON GROVE AV	SCHOOL LN	CENTRAL AV	BUENA VISTA AV	OLIVE ST	WASHINGTON ST	S CDS	E CDS	PAIM ST	CYPRESS AV	BDOADWAY	DENCAUMAT CENTRAL AV	MATM CT	MAIN SI	CAUTON OF	CANTON OR	LANSING DR	FEDERAL BL	FEDERAL BL	N CITY LIMIT	S END	ROOSEVELT AV	SAN MIGUEL AV	TWEED ST
Beg Location	WEST ST (W)	SWEETWATER RD	VISTA AV (W)	1222' F/O SWEETWATER BD	MASSACHISETTS AV	TANGELOG DI	W END	MVBA CT	W COS	W CD3	CI I KUNELLA AV	HIGH ST	NORTH AV	BROADWAY	PACIFIC AV	SAN MIGUEL AV	DAVIDSON AV	CVDDESCAV	OI WE CT	CONOMA IN		(A S I			OW AV	TAFT ST	DR	DAIM ST (ART)	DAIM CT (DEC)	(53)		AV	^'									FEDERAL AV		SAV	' AV	, AV	1		GROVE AV	N CDS	ERSEY AV	BUENA VISTA AV	CINDERELLA ST			N ST		AV				90		N DK					AL AV		SAN MIGUEL AV
Section ID	1200WB	1300EB	1300WB	1400FB	1400WB	0100	0100	0010	0100	0010	00100	0000	0100	0200	0300	0400	0200	0100	0000	0000	0010	0100	0100	0100	0100	0200	0100	0100	0000	0000	0300	0100	0200	0300	0400	0200	0100	0200	0100	0100	0010	0100	0500	0300	0400	0200	0090	0020	0800	0100	0100	0200	0100	0100	0100	0100	0200	0100	0000	0100	0010	0010	0000	0070	OTOONB	010058	0200NB	0200SB	0100	0200	0300
Street Name	BROADWAY	BROADWAY	BROADWAY	BROADWAY	BROADWAY	BROADWAY AVENUE	BROADWAY NORTH FRONTAGE	BROCK COURT	BRUNEI COURT	BOVAN COLIDI	DILEMA VICTA AVENUE	BUCKA VISTA AVENUE	BUENA VISTA AVENUE	BUENA VISTA AVENUE	BUENA VISTA AVENUE	BUENA VISTA AVENUE	BUENA VISTA AVENUE	BURNELL AVENUE	BURNELL AVENUE	CARFRET WAY	CALLE ENTRE	CALLE CHINE	CALLE NORTE	CALLE SUR	CALVOCADO STREET	CALVOCADO STREET	CAMERON DRIVE	CAMINO DE LAS PALMAS	CAMINO DE LAS PALMAS	CAMINO DE LAS DALIAS	CAMINO DE LAS PALMAS	CANION DRIVE	CANTON DRIVE	CANTON DRIVE	CANTON DRIVE	CANTON DRIVE	CARLISLE DRIVE	ARLISLE DRIVE	CASA LANE	CEDRAL PLACE	CENTRAL AVENUE	CENTRAL AVENUE	CHIRAL AVENUE	EN I KAL AVENUE	CENTRAL AVENUE	ENTRAL AVENUE	CENTRAL AVENUE	CENTRAL AVENUE	CENTRAL AVENUE	CHATEAU WAY	CHURCH STREET	CHURCH STREET	INDERELLA PLACE	CINDERELLA WAY	CIRCLE DRIVE	CITRONELLA STREET	CITRONELLA STREET	CITRUS STREET	CITRUS STREET	CITY HALL PARKING LOT	CIVIC CENTED DADVING	COLFAX DRIVE	COLEAN DRIVE	OLIVA DAINE	COLLEGE AVENUE	COLLEGE AVENUE	COLLEGE AVENUE	OLLEGE AVENUE	CORONA STREET	CORONA STREET	CORONA STREET
Street ID	BROADW	BROADW		BROADW			BROAFT	Ī.		T	T	T	BUVIAV	T	BUVIAV	BUVIAV	BUVIAV	BURNAV	Γ	Г	CALENT	T	T					П.	ı	Corpin	1	T		П	CANTDR				П			T	1	1	CENIAV	_	T					CHURST				CITRST	CITRST		Г	Ť	Ť	COLFDR	T	T	T	COLLAN	T	COLLAV	1		COROST

Ш
U
ž
44

Inspected	95	53	87	31	30	67	21	22	49	95	53	25	200	0/0	4	31	35	28	21	89	06	26	12	36	10	64	5 5	000		1	100	86	81	100	33	19	95	77	91	75	92	69	83	38	50	80	100	06	27	44	63	100	66	20	82	82	26	35	80	83	82	75	81	28	53	71	80
Inspected	02/04/2018	02/03/2010	02/04/2018	02/06/2018	02/07/2018	02/04/2018	01/30/2018	01/30/2018	02/06/2018	02/06/2018	02/06/2018	02/06/2018	02/06/2010	02/00/2019	02/00/2018	02/06/2018	02/06/2018	02/02/2018	02/03/2018	02/03/2018	02/02/2018	02/02/2018	02/02/2018	02/02/2018	02/02/2018	02/02/2018	02/02/2010	02/02/2010	02/00/2018	02/06/2018	02/02/2018	02/06/2018	02/06/2018	02/02/2018	02/06/2018	02/04/2018	02/02/2018	02/02/2018	02/02/2018	02/02/2018	02/02/2018	02/07/2018	02/02/2018	02/02/2018	02/04/2018	02/06/2018	02/06/2018	02/06/2018	02/00/2018	02/04/2018	02/04/2018	02/04/2018	02/04/2018	02/02/2018	02/02/2018	02/02/2018	02/20/2018	02/02/2018	02/02/2018	02/02/2018	02/02/2018	02/02/2018	02/02/2018	02/06/2018	02/03/2018	02/03/2018	02/03/2018
Last M&R Treatment	SLURRY, REAS TYPE II	SLUKKI, ITPE II	CHIB SEAL AND STIERS SEAL	CHIL SEAL AND SEGRAL SEAL		PASS CR 5/16" SCRUB SEAL+ FLUSH COAT				MILL 2"+TRUPAVE+2" OL	CHTP SFAI AND SLIIRRY SFAI	CHID CEAL AND CITIDDY CEAL	CUID CEAL AND CLUDDY CEAL	CHIP SEAL AND SLUKKY SEAL				PASS CR 5/16" SCRUB SEAL+ FLUSH COAT			MILL 1"+TRUPAVE+1.5" HMA OL				CHIDDY DEAC TYPE II	CLIDDOV DEAC TVDF II	SLURNI, REAS LITE II	SLUKKT, KEAS ITPE II			SLURRY, TYPE II	MILL AND 2" OVERLAY	CHIP SEAL AND SLURRY SEAL	SLURRY, TYPE II			MILL(2")+FABRIC+HMA(2") OL	CHIP SEAL AND SLURRY SEAL	CHIP SEAL AND SLURRY SEAL	CHIP SEAL AND SLURRY SEAL	CHIP SEAL AND SLURRY SEAL		MILL AND THIN OVERLAY			ARAM SYSTEM II	SHIRRY TYPE II	CHIEDOV TVDE II	SCORY, LICE II		M11 1 5"+2" HMA OI	STUBBY TYPE II	STIERRY TYPE II	COUNTY IN THE IT	MILL AND THIN OVERLAY	ADAM CVCTEM II	CHIP SEAL AND SLURBY SEAL	Chir stat and steam; serie	MILL AND THIN OVERLAY	MILL AND THIN OVERLAY	MILL AND THIN OVER AV	THE AND THE OFFICE	MILL AND THIN OVERLAY	THE WILL STREET			
Last M&R Date	11/28/2012	04/10/201/	08/01/2009	00/01/5003		09/12/2011				05/17/2017	09/12/2011	1100/01/00	1102/21/60	09/12/2011			A THE PERSON NAMED IN COLUMN TWO IS NOT THE PERSON NAMED IN COLUMN TWO IS NOT THE PERSON NAMED IN COLUMN TWO IS NOT THE PERSON NAMED IN COLUMN TWO IS NOT THE PERSON NAMED IN COLUMN TWO IS NOT THE PERSON NAMED IN COLUMN TWO IS NOT THE PERSON NAMED IN COLUMN TWO IS NOT THE PERSON NAMED IN COLUMN TWO IS NOT THE PERSON NAMED IN COLUMN TWO IS NOT THE PERSON NAMED IN COLUMN TWO IS NOT THE PERSON NAMED IN COLUMN TWO IS NOT THE PERSON NAMED IN COLUMN TWO IS NOT THE PERSON NAMED IN COLUMN TWO IS NOT THE PERSON NAMED IN COLUMN TWO IS NOT THE PERSON NAMED IN COLUMN TWO IS NOT THE PERSON NAMED IN COLUMN TWO IS NOT THE PERSON NAMED IN COLUMN TRANSPORT NAMED IN COLUMN TWO IS NOT THE PERSON NAMED IN COLUMN TRANSPORT NAMED IN COLUMN TWO IS NOT THE PERSON NAMED IN COLUMN TRANSPORT NAMED IN COLUMN TWO IS NOT THE PERSON NAMED IN COLUMN TRANSPORT NAMED IN COLUMN TWO IS NOT THE PERSON NAMED IN COLUMN TRANSPORT NAMED IN COLUMN TWO IS NOT THE PERSON NAMED IN COLUMN TRANSPORT NAMED IN COLUMN TWO IS NOT THE PERSON NAMED IN COLUMN TRANSPORT NAMED IN COLUMN TWO IS NOT THE PERSON NAMED IN COLUMN TRANSPORT NAMED IN COLUMN	09/12/2011			06/06/2012				06/04/2013	06/04/2011	00/04/2011	06/04/2011			04/10/2017	08/01/2009	09/12/2011	04/10/2017			09/14/2010	09/12/2011	09/12/2011	09/12/2011	09/12/2011		08/01/2004			08/01/2009	04/10/2017	04/10/2017	04/10/2017		08/21/2014	04/10/2017	04/10/2017	1102/01/10	08/01/2004	08/01/2000	09/12/2011	U3/16/6011	08/01/2005	08/01/2005	08/01/2005	00/01/2003	08/01/2004	20/07/2004			
Area (sf)	4,556	3,202	6470	40.066	25.245	27,896	18,722	13,440	36,788	26.858	R 040	6363	70/107	48,178	33,775	68,574	18,183	20,060	7,722	2.040	060'6	21,330	13.860	28 478	3 873	3 535	3,323	16,200	15,675	20,031	21,284	21,450	24,453	12,308	22,104	32,307	12,630	066'2	7,290	12,397	18,386	17,871	15,552	12.194	18.018	18 590	57 272	52 130	48 468	13 440	28 730	37 774	56 776	14 850	12 525	4 320	24 650	62,610	0.040	77 717	22 920	12 040	8 975	37 860	30,927	58,752	28,770
£ _	34	33	33	33	33	44		H	34	36	30	34		34	S	33	59	34	22	34	30	30	30	200	16	36	67	57	33	33	34	33	33	34	36	33	30	34	30	23	56	23	27	36	33	36	33	30	200	24	3.4	34	34	200	35	30	34	30	38	31	30	200	25	30	39	34	70
£	134	133	570	1 742	765	634	814	260	1.082	1 033	268	403	433	1,41/	965	2,078	627	290	351	09	303	711	462	080	343	177	141	248	4/5	209	979	059	741	362	614	616	421	235	243	539	634	777	576	469	546	715	1 584	1,771	1,771	560	BAE	1111	1 064	675	501	144	725	2 087	356	2 507	764	430	359	1 363	793	1,728	411
Lanes	2 5	7	7 .	2 0	2	2	2	2	2	2	1		7	7	7	2	2	2	2	2	-	2	2	,	,,	4	,	7	7	2	2	2	2	2	2	2	2	2	2	2	2	2	2	2	-	,	, ,	,	3 6	,	2 6	2 6	4 6	,	, ,	4 6	4 6	3 6	, ,	,	2	4	7	, ,	2	2	3
Surface	۷.	4			4	A	V	4	A	c				4	4	4	4	V	A	A	0	V	A				۲.	V	4	A	0	0	A	0	A	A	0	A	A	A	0	A	0	A	A													<		0	0		* 0		×	V	A
	œ 0	×	×	× 0	2 2	æ	œ	œ	~	a	0	4 0	× (	×	×	æ	æ	æ	×	æ	æ	æ	~				× 4	¥	×	æ	œ	œ	×	ď	æ	œ	æ	×	×	æ	æ	æ	ď	2	2	0	2 0		× 0	2 0	٥ م			2 0	4 0		2 0	χ α	< 0	0	۷ 0	2 0	×	40	. 0	0	U
End Location	END OF PUBLIC	E CDS	S CDS	BLUSSOM HILL DR	HAVEN DR	BUENA VISTA AV	BURNELLAV	SAN MIGUEL AV	MT VERNON ST	ALTON DB	ELVIODIN CT	ELNHONIN ST	ILDICASI	S CDS	WASHINGTON ST	69TH ST	DARTMOOR DR	BUENA VISTA AV	MAIN ST	DAVIDSON AV	ENGLEWOOD DR	BARTON DR	151' S/O NICHAIS ST	151 5/6 HOUSE	EL ROT OR	HARRIS 31	WEST ST	NEW JERSEY AV	ROBBIE WY	ALTON DR	LONGDALE DR	PALM AV	DARTMOOR DR	E CITY LIMIT	MAZER ST	SAN MIGUEL AV	E CDS	DREXEL CT	CANTON DR	LANSING RD	OSAGE DR	CANTON DR	LANSING DR	S CDS	MT VERNON ST	C CDC	S COS	FAIRHAVEN SI	ALIUN DR	CAN DACOLIAL CT	MACCACHICETTE AV	DAMON CT	A PERONI DO	ALBEROI OR	LANCING DO	LANSING UK	SCUS STECIE DB	SIEGLE DR	DAVEDERTEIN CT	DANCENSTILLES ST	ALTON DR	ALION DR	USAGA UK	CLENCOE DB	793' E/O MACARTHUR DR	411' W/O CENTRAL AV	CENTRAL AV
Beg Location	TWEED ST	RA ST			BAIM ST	NEW JERSEY AV	CENTRAL AV	BURNELL AV	I FMON GROVE AV	MT VEDNOM ST	MI VERNON SI	N CUS	ELKHORN ST	ILDICA ST	KEMPF ST	N CDS	59TH ST	W CDS	BIJENA VISTA AV	NW END	SKYLINE DB	FNGI FWOOD DR	BADTON DDD	DAN DAN DAN DESCRIPTION OF STREET	151 S/O NICHALS SI	ALFORD SI	HARRIS ST	WEST ST	MT VERNON ST	ROBBIE WY	LONGDALE DR	JEFFERSON ST	DAVENTREE	WATWOOD RD	MT VERNON ST	N CDS	DREXEL DR	BLOSSOM LN	DREXEL CT	CANTON DR	I ANSING RD	DAYTONA DR	CANTON DR	I AMSTAC DD	N COS	N CD3	MI VERNON SI	LEMUN GROVE AVE	FAIRHAVEN SI	MI VERNON SI	BONITA SI	SAN PASCUAL SI	MASSACHUSETTS AV	KAMON SI	DATION DR	CAN ION DR	ILDICA SI	DAIN DR	ALION DK	DAVEGOETEIN CT	BAKERSFIELD SI	BAKION DK	W CDS	CAN LON DR	MACARTHUR DR	793' F/O MACARTHUR DR	411' W/O CENTRAL AV
Section ID	0400	0100	0100	0100	0100	0100	0100	0200	0300	0000	0400	0100	0100	0200	0100	0100	0100	0100	0200	0010	0010	0200	0300	0000	00400	0100	00200	0300	0100	0500	0100	0100	0100	0100	0100	0100	0100	0100	0000	0300	0400	0100	0000	0300	0300	0100	0100	0100	0200	0100	0200	0300	0400	0200	0100	0700	0100	0100	0100	0010	0200	0300	0100	0100	0100	0000	0300
Street Name	CORONA STREET	CORTA DEL SUR	COSTADA COURT	CRAIG COURT	CRANE STREET	CRESTLINE DRIVE	JODGE AVENUE	CAPRESS AVENUE	TOPPEG AVENUE	CYPRESS AVENUE	CYPRESS AVENUE	DAIN COURT	DAIN DRIVE	DAIN DRIVE	DARRYL STREET	DARTMOOR DRIVE	DAVENTOV STORET	DAVIDEON AVENUE	DAVIDSON AVENUE	DAVIDSON AVENOL	DAVIDSON SIREEL EXTENSION	DATION DRIVE	DATION DRIVE	DAYTON DRIVE	DAYTON DRIVE	DAYTONA STREET	DAYTONA STREET	DAYTONA STREET	DEBCO DRIVE	DEBCO DRIVE	DEBORAH PLACE	DENNIS LANE	DENSTONE PLACE	DEVILLE DRIVE	DI FOSS STREET	DDEW LANE	Devel Collet	DREXE DRIVE	DALACE DALACE	DREACL DRIVE	DREACH DRIVE	DREACH DRIVE	DUPONI DRIVE	DUPONI DRIVE	DUPONT DRIVE	EDDING DRIVE	EDGERTON DRIVE	EL DORA STREET	EL DORA STREET	EL PRADO AVENUE	EL PRADO AVENUE	EL PRADO AVENUE	EL PRADO AVENUE	EL PRADO AVENUE	EL ROY DRIVE	EL ROY DRIVE	EL VERDE COURT	ELKHORN STREET	ENGLEWOOD DRIVE	ENSENADA STREET	ENSENADA STREET	ENSENADA STREET	EPPICK COURT	FAIRFAX DRIVE	FAIRHAVEN STREET	FEDERAL BOULEVARD	FEDERAL BOULEVARD
Street ID	COROST	CODESU		T	CRANST	T	T	T	T		٦	DAINCT				L	T	T	T	DAVIAN	T	T	T				DAYTST						Τ	DEVIDE	Т	DEWIN	Т	T.	T	DREXDR	DREADR	DREADR	DOPODR	1		EDDIDR	EDGEDR	FLDOST	ELDOST	ELPRAV	ELPRAV	ELPRAV	ELPRAV	ELPRAV	ELRODR	ELRODR	ELVECT	ELKHST	ENGLDR	ENSEST	ENSEST	ENSEST	EPPICT				FEDEBL





Inspected	82	35	52	75			22	20	60	30	92	23	9	4.	-	2	38	44	20	92	81	63		17	81	100	100	100	100	200	,,	7.1	62	93	56	62	20	6	79	83	36	95	55	6	24	80	33	67	43	770	93	66	23	33	95	11	:		07	20 5	49	95	100	36	100	100	80	39	70	58	60	16
Inspected	02/03/2018	02/03/2018	02/03/2018	03/03/2018	03/03/3010	0102/20/20	07/07/20/20	02/02/2010	02/04/2018	02/04/2018	02/04/2018	02/02/2018	02/02/2018	02/02/20/00	02/07/2010	02/01/2018	02/02/2018	02/06/2018	02/06/2018	02/04/2018	02/03/2018	02/03/2018	02/02/20/20	02/03/2018	02/03/2018	02/03/2018	02/03/2018	02/03/2018	02/03/2018	01/02/20/20	02/06/2018	02/06/2018	01/30/2018	02/04/2018	02/03/2018	02/03/2018	03/03/2010	02/03/2018	02/03/2018	02/02/2018	02/20/2018	02/07/2018	02/01/2018	02/02/2018	02/04/2018	02/02/2018	02/07/2010	02/04/2010	07/04/2010	07/00/2010	02/06/2018	02/06/2018	02/04/2010	0105/20/50	02/06/2018	02/03/2018	01/02/20/20	02/03/2010	02/03/2010	02/03/2018	02/04/2018	02/02/2018	02/05/2018	02/02/2018	02/05/2018	02/02/2018	02/04/2018	02/03/2018	02/02/2018	02/02/2010	02/07/2018	02/07/2018
Last M&R Treatment								Troo month , trad dilado sorta ao aord	TASS ON 3/10 SUNDS SEAL + TLUSH COAL		MILL(1.5")+OL(1.5")	PASS QB								PASS QB				40 0000	PASS QB	MILL(1.5")+OL(2")	MILL(1.5")+OL(2")	MILL(1.5")+OL(2")	MILL(15")+OL(2")	1 2 1 0 1 0 1 0 1 0 1 0 1 0 1 0 1 0 1 0		PASS QB	PASS QB	PASS QB	MILL(1,5")+OL(2")	CHIP SEAL AND SLURRY SEAL	CHID CEAL AND CLUDDY CEAL	CUID SEAL AND SLURKT SEAL	CHIP SEAL AND SLUKKY SEAL	ARAM SYSTEM II	PASS QB FOG AND FLUSH COAT		SLURRY, REAS TYPE II			PASS OR FOG AND FLUSH COAT	1000 1000 1000 100 100					CHIBBY CEAL	STIEBBY DEAC TYDE II	Table County words	MILL AND THIN OVERLAY							MILL 1"+TRUPAVE+2" HMA OL	SLURRY, TYPE II		SLURRY, TYPE II	SLURRY, TYPE II	PASS QB		CHIP SEAL AND SLURRY SEAL	CHIP SEAL AND STIRRY SEAL	CHIL SEAL AND SLURKT SEAL	
Last M&R								**********	03/15/5011	-	08/01/2014	08/01/2009								11/23/2010				**********	09/12/2011	05/15/2017	05/15/2017	05/15/2017	05/15/2017	1202/22/20	00000 10000	08/01/2009	08/01/2009	11/23/2010	09/12/2010	09/12/2011	09/12/2011	00/13/2011	09/12/2011	08/01/2009	09/12/2011		06/04/2011			09/12/2011						04/10/2017	11/28/2017	2007/02/22	08/01/2009							03/07/2014	04/10/2017		04/10/2017	04/10/2017	08/01/2009		09/12/2011	09/12/2011	03/15/5011	
Area (sf)	108,768	17.724	12,660	16.632	38 610	0 080	8 876	32.064	25 300	060'07	43,928	22,420	15,939	14 366	2000	97/79	14,100	7,815	8,857	35,394	14.828	15 300	18 600	10,000	36,445	27,076	43,551	10,276	42.770	2 676	5,5/5	16,080	15,700	6,496	21,084	22.444	10 158	00000	19,220	34,068	24,472	10,098	19,860	6,440	50.680	15.295	20 025	7 755	07 960	22 320	10 170	7 140	16.252	18 340	13.299	40.719	24 353	0 702	12 340	042,21	12,240	16,966	43,660	19,569	36,822	67,640	7,623	44,900	8.602	6.292	36 606	14.382
Width	99	42	30	24	5.4	40	14	3.4	24	*	34	38	23	22	77	10	20	15	17	34	44	34	40	22	3/	28	27	28	36	36	62	30	25	59	42	62	63	200	70	34	38	33	30	23	40	19	25	33	69	36	200	30	34	28	33	49	40	33	40	200	200	34	37	33	34	38	33	25	23	22	33	34
Length (fe)	1,648	422	422	693	715	227	634	200	747	141	1,292	290	693	653	020	328	705	521	521	1,041	337	450	AGE	500	985	967	1,613	367	1.645	223	677	236	628	224	502	362	300	310	010	1,002	644	306	662	280	1.267	805	801	235	1 580	630	351	238	478	655	403	831	407	306	306	200	240	488	1,180	593	1,083	1,780	231	1,796	374	286	1 113	423
Lanes	3	2	1	2	3	2	-	, ,	,	,	7	2	2	-		-	-	-	1	2	2	2	-	,	7	2	2	2	2	,	,	7	2	2	2	3	,	2 0	1	7	7	2	2	2	2	2	2	,		,	,	, ,	, ,	-	2	3	40	,	,	,	,	7	7	2	2	2	2	2	2	2	2	
Surface	٨	A	A	A	٧	4	4			2 0		0	A	A		¥ .	A	d	¥	A	A	A			4	0	0	0	0			A	0	A	0	A	4		ξ.	A	A	A	A	A	A	A	A	4	4			4	A	4	0	A					<	0	0	A	0	0	0	٧	A	V		V
5	O	J	J	4	4	c	0	0	0	-	×	~	æ	a		× (	×	œ	æ	æ	×	~	0		¥	~	œ	~	æ			¥	~	æ	υ	U	C	,	,	¥	×	æ	R	×	æ	×	æ	0	~	0		0	2	a	~	U		,	,	, ,	2	×	×	×	æ	æ	œ	O	æ	~	0	2
End Location	422' W/O COLLEGE AV	COLLEGE AV	422' W/O COLLEGE AV	BROADWAY	COLLEGE AV	S FND	ROOSEVELT AV	CENTDAI AV	SAN MIGHEL AV	ALL TOURS OF SELECT	MI VEKNON SI	CANTON DR	CALVOCADO ST	HUGHES ST	ZEMCO DB	ZEMCO DR	JAMACHA RD	ALTON DR	ELDORA ST	MT VERNON ST	SCHOOL LN	ACACIA ST	KEMPE ST	WACHINGTON CT	WASHINGTON ST	GOLDEN VIEW TERR	ROY ST	ADAMS ST	PALM ST	S END OF DVMNT	SW CDC	SW CDS	DAVIDSON AV	E CDS	LEMON GROVE WY	NORTH AV	LESTER AV	RECADIMAN	MA SERVICE CA	MI VERNON SI	BROADWAY	PACIFIC AV	S CDS	MULDER ST	S CDS	LEMON GROVE WY	GLENCOE DR	F CDS	CAMINO DE LAS PALMAS	N FND OF PUBLIC	DAIN CT	SARAWAK DR	SAN MIGUEL AV	WASHINGTON ST	DENNIS LN	DARRYL ST	I INCOLN ST	BROADWAY	GOLDEN AV	c che	5005	s cus	LA CORTA ST	MASSACHUSETTS AV	RAMON ST	LA CORTA CI	EL PRADO AV	SKYLINE DR	DREXEL DR	CAMERON DR	DEVILLEDR	S CITY LIMIT
Beg Location	CENTRAL AV	422' W/O COLLEGE AV	COLLEGE AV	COLLEGE AV	BROADWAY	CENTRAL AV	CENTRAL AV	WESTVIEW PI	FISHERIN	CAN MICHEL AV	SAN MIGUEL AV	EL ROY DR	CANTON DR	CALVOCADO ST	HIIGHES ST	35400.00	ZEMCO DR	ELDORA ST	ATON DR	GREEN LAKE RD	LEMON GROVE AV	SCHOOL LN	ACACIA ST	KEMDE CT	WASHINGTON OF	WASHINGTON ST	GOLDEN VIEW TERR	ROY ST	ADAMS ST	MT VERNON ST	INCOINCT	LINCOLN 31	SAN MIGUEL AV	GOLDEN LAKE RD	N. CITY LIMIT	LEMON GROVE WY	NORTH AV	I ESTER AV	DAIM AV	PALM AV	NOKIH AV	BROADWAY	PACIFIC AV	CRESTLINE DR	CENTRAL AV	END OF PUBLIC	LINCOLN PL	CORONA ST	BLOSSOM LN	CAMINO DE LAS PALMAS	W CDS	N CDS	CEDRAL PL	W CDS	WASHINGTON ST	GOLDEN AV	DARRYL ST	GOLDEN AV	BROADWAY	CENTRAL AV	I ANSTAG DO	CANSING DR	LA LURIA SI	CALLE EN IRE	MASSACHUSETTS AV	RAMON ST	COSTADA CT	CANTON DR	SKYLINE DR	DREXEL DR	WOODROW AV	DEVILLE DR
Section ID	0400	0500EB	0500WB	0600EB	0600WB	0100	0100	0100	0100	0000	0000	0500	0300	0400	00500	0000	0000	OTOONB	010058	0100	0100	0500	0300	0400	0000	0000	0090	0020	0800	0060	0100	0010	0100	0100	0100	0200	0300	0400	0100	0010	0100	0200	0300	0100	0100	0100	0100	0100	0100	0200	0100	0100	0100	0100	0200	0200		80		0100	0100	0010	0010	0100	0500	0300	0100	0100	0200	0300	0100	0200
Street Name	FEDERAL BOULEVARD	FEDERAL BOULEVARD	FEDERAL BOULEVARD	FEDERAL BOULEVARD	FEDERAL BOULEVARD	FIRE DEPARTMENT LOT	FISHER LANE	LORINE ROAD	GLEBE ROAD	GIFRE ROAD	GLENCOE DOTAE	SERVICE DRIVE	GLENCOE DRIVE	GLENCOE DRIVE	LENCOE DRIVE	GI FNCOF DRIVE	CLENCOL DRIVE	SERVICE DRIVE	GLENCOE DRIVE	GOLD LAKE ROAD	GOLDEN AVENUE	GOLDEN AVENUE	GOLDEN AVENUE	OLDEN AVENUE	GOLDEN AVENUE	OLDER ANGHOL	SOLDEN AVENUE	GOLDEN AVENUE	GOLDEN AVENUE	OLDEN AVENUE	GOLDEN GROVE PLACE	DANCE CTREET	DELLE STREET	GREEN LAKE ROAD	GROVE STREET	GROVE STREET	ROVE STREET	GROVE STREET	HARDY DRIVE	ADDIC CTOECT	LANDIS CINCEL	ARKIS STREET	HARRIS STREET	HAVEN DRIVE	HIBISCUS DRIVE	HILLTOP DRIVE	UGHES STREET	IDA STREET	ILDICA STREET	ILDICA STREET	JADAM WAY	JAVA LANE	JAYNIA PLACE	JEFFERSON STREET	JEFFERSON STREET	KEMPF STREET	KEMPF STREET	KEMPF STREET	KEMPF STREET	KENNESTER DRIVE	DE STREET	A CODTA CIBCIE	A CODTA CTREET	A CODTA CTORET	CORIA SIREE	LA CORTA STREET	LA PUERTA PLACE	LANSING DRIVE	NSING DRIVE	LANSING DRIVE	LARWOOD ROAD	LARWOOD ROAD
				FEDEBL F	FEDEBL				GLEBRD	Г	T	T	T			GLENDR	П	T	T		1				GOLDAV	T	T	T			GOGRPL	L	1	T				GROVST		L	L	1	T					IDASTR ID	ILDIST IL	ILDIST IL	JADAWY JA		JAYNPL JA					KEMPST KE	30			Т	T	T.	Ī	I	T	LANSDR			LARWRD LA	LARWRD

NCE

Inspected PCI	91	85	25	86	20 00	100	100	53	09	80	62	54	59	52	50	76	55	63	58	7.1	47	69	54	69	100	95	37	87	88	92	93	25	55	36	29	25	09	66	86	15	87	9/0	93	83	66	9	82	41	28	24	37	36	35	100	34	78	24	100	36	43	11	58
Inspected Date	02/06/2018	02/06/2018	02/03/2018	02/20/2018	01/30/2018	02/20/2018	02/01/2018	02/01/2018	02/20/2018	02/01/2018	02/20/2018	02/01/2018	02/01/2018	02/01/2018	02/01/2018	02/01/2018	02/01/2018	02/20/2018	02/20/2018	02/20/2018	02/01/2018	02/20/2018	02/01/2018	02/20/2018	02/01/2018	02/02/2018	02/02/2018	02/01/2018	02/01/2018	02/01/2018	02/01/2018	02/01/2018	02/06/2018	02/04/2018	02/03/2018	02/02/2018	02/02/2018	02/06/2018	02/20/2018	02/06/2018	02/06/2018	02/06/2018	02/06/2018	02/04/2018	02/02/2018	02/07/2018	02/20/2018	02/03/2018	02/06/2018	02/06/2018	02/00/2010	02/04/2018	02/07/2018	02/20/2018	01/30/2018	02/20/2018	01/30/2018	01/30/2018	01/30/2018	01/30/2018	02/04/2018	02/08/2018
Last M&R Treatment	PASS QB	PASS QB	A THOUSAND PROPERTY	SLURRY, TYPE II	C 1 D (201) - DUMA/4 C01		C T D (3") + DHMA(1 5")	Control of Charles	C.I.R.(3") + RHMA(1.5")	C.I.R.(3")+RHMA(1.5")+TruPav	C.I.R.(3")+RHMA(1.5")+TruPav	C.I.R.(3")+RHMA(1.5")+TruPav	C.I.R.(3")+RHMA(1.5")+TruPav	C.I.R.(3") + RHMA(1.5")	C.I.R.(3")+RHMA(1.5")+TruPav	C.I.R.(3") + RHMA(1.5")	C.I.R.(3")+RHMA(1.5")+TruPav	C.I.B. (3") + RHMA(1.5")	C.I.R.(3")+RHMA(1.5")+Trupay	C I D (3") + DHMA(1 5")	Contract of Change	C.I.R.(3") + RHMA(1.5")		C.I.R.(3") + RHMA(1.5")				SLURRY SEAL	MILL(1,5")+OL(2")	MILL(1,5")+OL(2")	CHIP SEAL AND SLURRY SEAL		SLURRY, REAS TYPE II OVER III				PASS QB FOG AND FLUSH COAT	SLURRY, TYPE II			**************************************	MILL(1.5")+OL(1.5")	ADAM SVSTEM II	PASSOR	SLURRY, TYPE II		CHIP SEAL AND SLURRY SEAL															MILL AND THIN OVERLAY
Last M&R Date	08/01/2009	08/01/2009		04/10/2017	00007710700	08/01/2009	0000110780	2007/10/00	08/01/2009	08/01/2007	08/01/2007	08/01/2007	08/01/2007	08/01/2009	08/01/2007	08/01/2009	08/01/2007	08/01/2009	08/01/2007	08/01/2009	2003/20/00	08/01/2009		08/01/2009				08/01/2006	09/12/2011	09/12/2011	09/12/2011		09/13/2013				09/12/2011	04/10/2017			00000110000	08/01/2009	08/01/2009	11/30/2010	04/10/2017		09/12/2011															08/01/2004
Area (sf)	6,572	13,158	19,852	7,004	54,023	21,060	52 750	20,184	57,750	6,844	34,160	31,407	6,720	50,468	50,468	7.296	31 407	30.256	10 148	51 119	11.532	51,119	12.768	54,033	21,060	24.760	16,920	20,600	32,076	56,064	4,500	34,290	14,892	24,072	26,520	10,900	23,436	4,408	38,115	6,630	18,648	33,150	3,060	6 844	36.108	28,696	12,045	47,928	16,416	24 277	17 636	15.950	9,204	23,450	35,187	9,576	24,490	23,968	11,836	49 252	16,576	62,310
Width (ft)	62	34	28	34	33	30	35	29	35	59	35	59	35	31	31	38	29	31	43	31	31	31	42	31	39	40	40	40	33	48	36	45	34	34	30	20	27	38	33	34	67	52	33	30	34	34	33	24	38	47	14	25	26	35	37	28	31	32	22	97	37	62
Length (ft)	106	387	709	506	613	1,/43	1 650	969	1,650	236	926	1,083	192	1,628	1.628	192	1.083	976	236	1 649	372	1,649	304	1,743	540	619	423	515	972	1.168	125	762	438	708	884	545	898	116	1,155	195	111	1,326	240	236	1.062	844	365	1,997	432	1,535	1664	638	354	670	951	345	790	749	538	1 759	448	1,005
e Lanes	2	7	7	~	7	7	2	2	2	2	2	2	3	2	2	3	1	2	3	2	2	2	3	2	3	2	2	2	2	2	2	2	2	2	2	2	7	7	2	7	1	7	2 6	3	-	2	2	2	7	7 0	2 0	2	2	2	2	2	2	2	7	2	2	3
Surface	0	0	4	0	< C	0 4	< 0	>	0	0	0	0	0	0	0	0	0	0	0	0	A	0	4	0	A	V	A	4	0	0	A	A	A	A	V	V	4	۷.	۷.	۷.	4	4	0 <		0	V	A	ď	۷.	<	* *	4	V	٧	A	٧	A	A	۷.	4 4	×	0
End Location FC	. PL			BLOSSOM LN R		*	NOKIH AV	Ī	ST	GOLDEN AV A			AV			CYPRESS AV		CT		T VEDNON CT	I FSTER AV			1			E END	S FND	15	P DR	PL.	BROADWAY	ROY ST R	MERCURY DR	GROVE ST R		JAMACHA RD R	CITRONELLA ST C	SKYLINE DR	JULIE LYNN WY	JN ST		CIBCLE DD D		NF DB		MAZER ST R		MASSACHUSETTS AV R		Mem repect Av	RIFNA VISTA AV		BROADWAY	951' S/O BROADWAY R	CENTRAL AV R		^		S COS B	MASSACHUSETTS AV R	CENTRAL AV
Beg Location	N CDS	LOCKE PL	MT VERNON ST	SARAWAK DR	BUENA VISTA AV	S CITY LIMIT	N CITY LIMIT	NORTH AV	1650' N/O CANTON DR	BROADWAY	MT VERNON ST	GOLDEN AV	CYPRESS AV	CENTRAL AV	SAN MIGUEL AV	SAN MIGHEL AV	CENTRAL AV	CVBDECC AV	COLDEN AV	MT WEDNOW CT	REDADMAY	1649' S/O MT VERNON ST	I FCTED AV	CANTON DR	NORTH AV	WASHINGTON ST	SCHOOL IN	MOLINT VERNON ST	I FMON GROVE AV	GROVE ST	HILLTOP DR	COLUMBUS PL	N CDS	W CDS	LEMON GROVE AV	HUGHES ST	ZEMCO DR	LEMON GROVE AV	CITRONELLA ST	SKYLINE DR	JULIE LYNN WY	WASHINGTON ST	N CDS	MI VERNON SI	CITEDNELLA ST	SKYLINE DR	ALTON DR	SW CITY LIMIT	SAN PASQUAL ST	MASSACHUSETTS AV	KAMON SI	NEW JERSEY AV	CYPRESS AV	NORTH AV	BROADWAY	951' S/O BROADWAY	CENTRAL AV	BURNELL AV	SAN MIGUEL AV	DAVIDSON AV	SAN PASQUAL ST	PACIFIC AV
Section ID	0100	0100	0100	0100	0100	0100NB	0100SBNEW	0200NB	0300NB	030058	0400NB	040058	0500NB	050058	OCOCONB	06000g	020000	OZOGEO	OSOONO	ONODOO	OSOCIAN	850060	100008	100058	1100NBNFW	0100	0100	0100	0100	0200	0300	0400	0100	0100	0100	0100	0200	0100	0500	0300	0400	0200	0100	0100	0010	0200	0100	0100	0100	0200	0300	0000	0300	0100	0200	0300	0400	0200	0090	0200	0060	0300
Street Name	LAWFORD COURT	LAWFORD PLACE	LAWTON DRIVE	LEBUAN DRIVE	LEMON AVENUE	LEMON GROVE AVENUE	LEMON GROVE AVENUE	LEMON GROVE AVENUE	LEMON GROVE AVENUE	LEMON CROVE AVENUE	LEMON GROVE AVENUE	LEMON CROVE AVENUE	LEMON GROVE AVENUE	LEMON GROVE AVENUE	LEMON GROVE AVENUE	LEMON GROVE AVENUE	LEMON GROVE AVENUE	LEMON GROVE AVENUE	LEMON GROVE AVENUE	LEMON GROVE AVENUE	LEMON GROVE AVENUE	LEMON GROVE AVENUE	LEMON CROWS AVENUE	LEMON GROVE AVENUE	LEMON GROVE AVENUE	LEMON COOKE BARK LOT	LEMON CROVE DECREATION CENTER	LEMON CROWS CENTOR CENTER	LEMON GROVE MAN	LEMON CROVE WAY	LEMON GROVE WAY	LEMON GROVE WAY	LEMON LANE	LEMONWOOD LANE	LESTER STREET	LINCOLN PLACE	LINCOLN PLACE	LINCOLN STREET	LINCOLN STREET	LINCOLN STREET	LINCOLN STREET	LINCOLN STREET	LOCKE PLACE	LOMA DRIVE	LONG LAKE KOAD	LONGDALE DRIVE	LYNDINE	MAC ARTHUR DRIVE	MADERA STREET	MADERA STREET	MADERA STREET	MADISON AVENUE	MADISON AVENUE	MAIN STREET	MAIN STREET	MAIN STREET	MAIN STREET	MAIN STREET	MAIN STREET	MAIN STREET	MAIN STREET	MASSACHUSETTS AVENUE
Street ID	LAWFCT	LAWFPL	LAWTDR	LEBUDR	LEMOAV	LEGRAV		LEGRAV	П	LEGDAY.	LEGRAV	L	1	Т	1	LEGRAV	LEGRAV	LEGRAV	LEGRAV	LEGRAV	LEGRAV	LEGRAV	LEGRAY	LEGRAV	LEGRAV	LEGINA	CABCO	LEMKEC	LEMBER	LEGEN	COMA	LEGRWY	LEMOLN	LEWOLN	LESTST		LINCPL			LINCST	LINCST	LINCST	LOCKPL	LOMADR	LOLARD	LONGDR	LYNDIN	MACRDR	MADEST	MADEST	MADEST	MADIAV	MADIAV	MATNST	MAINST	MAINST	MAINST	MAINST	MAINST	MAINST	MAINST	MASSAV



Inspected	62	74	84	78	28	99	58	29	70	78	93	43	31	33	55	15	10	82	69	200	25	63	000	93	200	0.3	000	99	81	90	8	39	20	52	91	21	96	66	66	93	000	2	7.4	71	15	100	44	14	95	23	32	06	18	100	72	100	100	17	61	09	- 67	81	29	77	-
Inspected	02/08/2018	02/08/2018	02/08/2018	02/08/2018	02/08/2018	02/08/2018	02/08/2018	02/08/2018	02/08/2018	02/08/2018	02/06/2018	02/06/2018	02/06/2018	02/06/2018	02/06/2018	02/04/2018	02/04/2018	02/02/2018	02/06/2018	02/06/2010	02/00/2018	0102/00/20	02/00/2010	01/30/2018	01/20/2010	02/03/2010	02/03/2010	02/03/2018	02/20/2018	02/03/2018	02/03/2018	02/03/2018	02/03/2018	02/02/2018	02/02/2018	02/06/2018	02/04/2018	02/04/2018	02/04/2018	02/04/2018	02/04/2010	02/04/2010	02/07/2018	02/07/2018	02/06/2018	02/04/2018	02/06/2018	01/30/2018	01/30/2018	01/30/2018	01/30/2018	01/30/2018	01/30/2018	01/30/2018	02/03/2018	02/08/2018	02/08/2018	01/30/2018	01/30/2018	01/30/2018	01/30/2018	01/30/2018	01/30/2018	01/30/2018	Variation
Last M&R Treatment	MILL AND THIN OVERLAY	MILL AND THIN OVERLAY	MILL AND THIN OVERLAY	MILL AND THIN OVERLAY	MILL AND THIN OVERLAY			MILL AND THIN OVERLAY	MILL AND THIN OVERLAY						SLURRY, REAS TYPE II OVER III			SHIRRY TYPE II	CHID SEAL AND SHIDDY SEAL	STAL AND SEORN			OA 100MO WILL ONE LITTE	MILL AND THIN OVERLAT	MILL AND TUTA OVER AV	MILL AND THIN OVERLAN	MILL AND THIN OVERLAT	MILL AND ININ OVERLAT	MILL AND THIN OVERLAY	MILL AND THIN OVERLAY					MILL 1"+1.5" HMA OL		SLURRY, TYPE II WITH DIGOUTS	SLURRY, TYPE II	SLUKKY, IYPE II				MILL AND THIN OVERLAY	MILL AND THIN OVERLAY	THE WILL THE CAPACITY	MILL 1.5"+2" HMA OL	70		MILL 4' EDGE+TRUPAVE+1.5" HMA			MILL AND THIN OVERLAY							PASS QB		ARAM SYSTEM II	ARAM SYSTEM II	ARAM SYSTEM II	CHIP SEAL AND SLUBBY SEAL	CITY CALCULATION CALCULATION
Last M&R Date	08/01/2004	08/01/2004	08/01/2004	08/01/2004	08/01/2004			08/01/2004	08/01/2004						09/16/2013			04/10/2017	09/13/2011	03/15/5011			00000710700	00001/0000	6002/10/00	0007/10/00	0007/10/00	08/01/2008	08/01/2006	08/01/2006					06/06/2016		04/10/2017	04/10/2017	04/10/201/				08/01/2005	08/01/2005	20/27/20/20	04/10/2017			06/05/2012			08/01/2009							08/01/2009		08/01/2009	08/01/2009	08/01/2009	08/01/2009	UStratevan .
Area (sf)	83,538	85,398	111,600	41,033	25 143	31,212	11.376	8,216	6,820	10,230	18,480	10.395	23.880	19.020	15.946	27 472	26.656	3.060	11 484	22.450	22,430	00000	007'0	10 065	000,04	20 063	17 104	17,164	11,439	33,472	21,294	309,040	25,311	25,311	15,312	15,810	10,461	24,925	35,451	2,712	10 073	18 041	25,550	20,000	13 524	17.457	30.199	50,125	15,600	9,200	29,760	7.872	16,380	13,338	18,009	4,025	4,025	060'6	24,472	24,472	25,194	10,846	27,510	8.903	Distant 1
Width (ft)	63	62	62	37	30	36	36	26	22	33	33	27	30	30	34	3.4	34	34	33	200	40	25	67	30	30	33	62	67	31	32	39	40	33	33	33	34	33	57	/7	67	34	31	30	31	28	33	23	25	25	25	32	32	56	38	23	35	35	30	38	38	38	34	35	29	-
Length (ft)	1,326	1,329	1,800	1,109	430	867	316	316	310	310	260	385	196	634	469	808	784	06	348	000	686	345	2000	202	1 643	011	316	710	369	1,046	546	7,726	767	767	464	465	317	166	1,313	255	220	611	855	674	483	529	1,313	2,005	624	368	930	246	630	351	783	115	115	303	644	644	663	319	786	307	200
Lanes	3	3	3	3	4	,	3	2	-	3	2	2	2	2	2	2	,	2	-	,	2	, ,	,	,		1	,	7	7	7	2	2	7	2	2	7	7	7	7	7	2	, ,	2	2	2	2	2	2	2	2	2	2	2	4	2	3	3	2	2	2	2	2	2	2	
Surface	0	0	0	0	0	4	A	0	0	A	V	A	A	A	A			c	0				<				0		0	0	A	4	A	V	0	V C	0	0		< <		<		0	0	0	V	A	0	A	A	0	A	A	A	A	A	A	0	A	A	V	A	4 4	
FC	A	A	Α.	۷.	4	4	A	A	A	A	æ	æ	2	æ	2	a	a	α	0		,	, (	,	,	,	,	,	)	0	0	U	U	U	œ	×	2 0	× (	×	×	2 0	4 0	4 0	4 0	4 0	4	~	2	ď	æ	æ	æ	æ	æ	æ	œ	U	U	æ	æ	æ	æ	æ	æ	oc oc	
End Location	SAN MIGUEL AV	MT VERNON ST	MADERA ST	EL PRADO AV	N CITY I INT	BROADWAY	BROADWAY	PACIFIC AV	SAN ALTOS PL	MAIN ST	LYNDINE ST	MT VERNON ST	CAMELOT CT	SAN PASOUAL ST	ROY ST	SAN MIGHEL AV	BOSEMARYIN	CITRONELLA ST	ALTON DR	DEDDY CT	BETH DI	MASCACHISCTTC AV	MASSACHOSCIIS AV	BONITA ST	MAIN CT	CVDDECCAU	HADDY DO	HAKUT UK	SKYLINE DR	WASHINGTON ST	DEBCO DR	GOLDEN AV	LAWTON ST	HAVEN ST	PALM AV	LINCOLN ST	PACIFIC AV	CENTRAL AV	TRACO CT	TWEED ST	BOUNETCT	611' N/O GIENCOE DE	DAYTON DR	FNGI FWOOD DB	5005	SCDS	E DORA ST	MASSACHUSETTS AV	HARRIS ST	WEST ST	246' W/F BUENA VISTA AV	BUENA VISTA AV	OLIVE ST	LEMON GROVE AVENUE	GROVE ST	LEMON GROVE WY	LEMON GROVE AV	NORTH AV	BROADWAY	PACIFIC AV	CHURCH ST	CENTRAL AV	BURNELL AV	MAIN ST BRYAN CT	ANIMA TO THE PARTY OF THE PARTY
Beg Location	CENTRAL AV	SAN MIGUEL AV	MT VERNON ST	MADERA SI	RROADWAY	N CITY LIMIT	PACIFIC AV	BROADWAY	LEMON GROVE AV	SAN ALTOS PL	CHATSWOOD DR	N END	MT VERNON ST	CAMELOT CT	N CDS	I FMONWOOD I N	SAN MIGHEL AV	LEMON GROVE AV	MAZER ST	FOTH CT	REPRYCT	BETH DI	MACCACHISCTTC AV	MCKNIGHT DD	BONITA ST	FEMON GROVE AV	Cybbecc Av	CITRESS AV	HAKDY DR	SKYLINE DK	WASHINGTON ST	DEBCO DR	GOLDEN AV	PALM ST	LONGDALE DR	DAKKYL ST	BRUADWAY	PACIFIC AV	CAN MICHEL AV	TOACY CT	TWEED CT	GIENCOF DB	611' N/O GI FNCOF DR	DAYTON DR	PAI M AV	SAN MIGUEL AV	LAWFORD PL	BROADWAY	VISTA AV	HARRIS ST	WEST ST	246' W/F BUENA VISTA AV	BUENA VISTA AV	OLIVE ST	LEMON GROVE AV	LEMON GROVE AV	LEMON GROVE WY	N CDS	NORTH AV	BROADWAY	PACIFIC AV	CHURCH ST	CENTRAL AV	BURNELL AV	
Section ID	0400	0200	0090	0000	0100NB	010058	0200NB	020058	0900NB	850060	0100	0100	0200	0300	0100	0100	0200	0100	0100	0100	0200	0300	0000	0200	0090	0200	0000	0000	0060	0001	1100	1200	1300	0100	0100	0100	0000	0200	0300	0200	0090	0100	0200	0300	0100	0100	0100	0100	0200	0300	0400	0450	0200	0090	0200	30080	W0080	0100	0200	0300	0400	0200	0090	0100	
Street Name	MASSACHUSETTS AVENUE	MASSACHUSETTS AVENUE	MASSACHUSETTS AVENUE	MASSACHUSETTS AVENUE	MASSACHUSETTS AVENUE	MASSACHUSETTS AVENUE	MASSACHUSETTS AVENUE	MASSACHUSETTS AVENUE	MASSACHUSETTS AVENUE	MASSACHUSETTS AVENUE	MAZER STREET	MC KNIGHT STREET	MC KNIGHT STREET	MC KNIGHT STREET	MEADOW LANE	MERCURY DRIVE	MERCURY DRIVE	MONTANA STREET	MOROSE STREET	4T VERNON STREET	MT VERNON STREET	MT VERNON STREET	MT VERNON STREET	MT VERNON STREET	MT VERNON STREET	IT VERNON STREET	MT VERNON STREET	IT VEDNOM CTORET	MI VERNON SIREE!	T VERNON STREET	MI VEKNON SIKEEI	MI VERNON SIREET	MI VERNON SIREE	MULDER STREET	MYKA SIKEE!	IEW JEDSEY AVENUE	NEW JERSET AVENUE	NEW JEDSEY AVENUE	NEW JEDSEY AVENUE	NEW JERSEY AVENUE	IEW JERSEY AVENUE	NICHALS STREET	NICHALS STREET	NICHALS STREET	NIDA PLACE	NINA ROAD	NOBLE STREET	NORTH AVENUE	NORTH AVENUE	NORTH AVENUE	NORTH AVENUE	NORTH AVENUE	NORTH AVENUE	NORTH AVENUE	NORTH AVENUE	NORTH AVENUE	NORTH AVENUE	OLIVE STREET	OLIVE STREET	OLIVE STREET	OLIVE STREET	LIVE STREET	OLIVE STREET	OLIVE STREET	
Street ID			MASSAV	1.			MASSAV	П					MCKNST				MERCDR			Γ	MTVEST	Г	T	I		L	MTVFST			1		MTVEST			MTKASI	T	METERY	T	T	Т		Г	NICHST	Г					NORTAV		NORTAV	NORTAV										1		ORANPL O	1

Inspected	51	51	41	24	76	7	0 4	56	71	89	54	73	95	- 6	30	100	100	40	100	100	100	93	34	69	74	26	83	100	66	93	85	49	44	95	06	54	63	72	86	980	52	33	40	00	0.04	77	64	20	93	88	26	54	53	41	25	63	88	78	80	06	19	18	100
Inspected	02/02/2018	02/02/2018	02/02/2018	02/02/2018	02/02/2018	02/02/2018	02/02/2018	02/02/2018	02/03/2018	02/03/2018	02/03/2018	02/03/2018	02/03/2018	02/04/2018	02/04/2018	02/04/2018	02/02/2018	02/02/2018	02/02/2018	02/02/2018	02/04/2018	02/04/2018	02/06/2018	02/02/2018	02/02/2018	02/02/2018	02/04/2018	02/04/2018	02/06/2018	02/06/2018	02/06/2018	02/06/2018	02/06/2018	02/02/2018	02/05/2018	02/03/2018	02/03/2018	02/03/2018	02/03/2018	02/03/2018	02/04/2018	02/04/2018	02/04/2018	02/02/2010	02/07/2010	02/04/2018	02/06/2018	02/06/2018	02/06/2018	02/06/2018	02/03/2018	02/03/2018	02/03/2018	02/03/2018	02/03/2018	02/08/2018	02/20/2018	02/08/2018	02/08/2018	02/20/2018	02/08/2018	02/07/2018	02/04/2018
Last M&R Treatment						MILL AND THIN OVERLAY								SLURRY, TYPE II		SLURRY, TYPE II	THICK AC OVERLAY(2.5 INCHES)		SLURRY, TYPE II	SLURRY, TYPE II	SLURRY, TYPE II	MILL AND THIN OVERLAY		ARAM SYSTEM II	ARAM SYSTEM II	ARAM SYSTEM II	X 100 CO CO CO CO CO CO CO CO CO CO CO CO CO		SLURRY, TYPE II	MILL 1"+TRUPAVE+2" HMA OL	SLURRY, REAS TYPE II OVER III			MILL(1.5")+HMA(1.5") OL	MILL(1.5")+HMA(1.5") OL			PASS CR 5/16" SCRUB SEAL+ FLUSH COAT	PASS CR 5/16" SCRUB SEAL+ FLUSH COAT	PASS CK 3/16 SCKUB SEAL+ FLUSH CUAL				SLIEBBY TYPE II	MILLIA E"LEMANT E" OI	The state of the s			ARAM SYSTEM II	ARAM SYSTEM II						MILL 4" FDGF+TRUPAVF+1 5" HMA							
Last M&R	Date					08/01/2004								04/10/2017		04/10/2017	04/10/2017		04/10/2017	04/10/2017	04/10/2017	08/01/2007		08/01/2009	08/01/2009	08/01/2009	- Company of the Comp		04/10/2017	10/03/2014	09/16/2013			06/01/2010	06/01/2010			09/12/2011	09/12/2011	09/12/2011				04/10/2017	04/10/201/	2010112010			08/01/2009	08/01/2009						06/05/2012	200000000000000000000000000000000000000		1 1 1 1 1				
Area (sf)	15.372	24,990	5,500	17,136	4,884	19,560	23,788	9636	24 752	62,640	144,774	80,550	11,670	6,954	17,170	9,310	5,032	12,705	43,758	49,810	18,972	28,994	14,382	173,082	17,280	6,500	40,491	13,804	32,406	15,164	26,078	12,342	14,256	52,136	81,624	60,075	69,630	72,076	41,192	11,248	10,860	23,112	11,390	20.434	51 400	9.184	6.150	16,898	5,032	16,140	90,882	67,712	79,618	127,100	20 555	11.187	28.458	860,05	860'05	27,270	23,100	42,000	40,090
5	28	34	22	34	33	30	38	33	89	58	63	75	30	38	34	38	34	33	34	34	34	38	34	56	27	25	33	28	33	34	34	34	33	38	38	27	33	37	38	200	200	76	33	34	40	28	30	34	34	30	99	64	11	79	34	33	31	37	37	30	30	25	33
Length	549	735	250	504	148	652	979	202	364	1.080	2,298	1,074	389	183	202	245	148	385	1,287	1,465	558	763	423	6,657	640	260	1,227	493	982	446	767	363	432	1,372	2,148	2,225	2,110	1,948	1,084	967	705	200	261	100	1 285	328	205	497	148	538	1,377	1,058	1,034	2,050	1,1/6	330	918	1,354	1,354	606	770	1,680	1,215
Lanes	2	2	2	2	2	2	7	2	4	3	3	3	2	2	2	2	2	2	2	2	2	2	2	2	2	2	2	2	2	2	2	2	2	2	2	2	2	7	2	7	7	7	2	2	, ,	, ,	2	2	2	2	3	2	2	5	2	2	2	2	2	2	2	2	7
Surface	A	A	A	A	A	0	4	<	4	V	A	4	A	0	A	0	0	٧	0	0	0	0	٧	¥	A	٧	A	A	0	0	٧	A	A	0	0	V	¥	A	V		۷.	۷.	<			0	A	¥	A	A	A	A	۷.	۷.	× ×	K C	A	V	A	A	V	¥ .	*
5	œ	æ	œ	Ж	æ	V (	×	4 0	2	U	υ	U	æ	æ	×	æ	×	æ	æ	æ	×	æ	æ	×	×	æ	æ	×	æ	æ	æ	æ	æ	æ	æ	U	u	U	U	ه د	×	× 0	× 0	2 0	4 0	2	~	æ	×	æ	U	u	U	0	ه د	2 0		U	U	O	~	œ 0	×
End Location	TARLETON ST	JAMACHA RD	CITRUS ST	HARRIS ST	WEST ST	NEW JERSEY AV	BUENA VISTA AV	MAIN ST	CITEONELLA ST	SKYLINE DR	GOLDEN AV	E CITY LIMIT	CAMINO DE LAS PALMAS	EL PRADO AV	S CDS	SAN ALTOS PL	E CDS	MASSACHUSETTS AV	RAMON ST	MADERA ST	LA CORTA ST	SAN ALTOS PL	E CDS	NEW JERSEY AV	BUENA VISTA AV	CYPRESS AV	MASSACHUSETTS AV	PERGL ST	WASHINGTON ST	446' E/O WASHINGTON ST	MEADOW LN	GOLDEN AV	BERRY ST	RAMON ST	S END	JAYNIA ST	MASSACHUSETTS AV	NEW JERSEY AV	CYPRESS AV	MAIN SI	SAN PASQUAL SI	SAN PASQUAL CI	MAIN SI	SKTLINE DR	LEBOAN OR	S COS	ELKHORN ST	BLOSSOM HILL DR	ILDICA ST	SE CDS	PALM ST	MT VERNON ST	ALTON DR	CANTON DR	CARLISLE DR	S CDS	918' N/O S CITY LIMIT	1354' S/O BROADWAY	BROADWAY	S CITY LIMIT	S CDS	BAKERSFIELD ST	BROADWAYAV
Bed Location	CAMEBON DR	TARLETON ST	VISTA AV	CITRUS ST	HARRIS ST	WEST AV	NEW JERSEY AV	BUENA VISTA AV	LEMON GROVE AV	CITRONELLA ST	SKYLINE DR	GOLDEN AV	W CDS	W CDS	N CDS	EL PRADO AV	PRIMERA ST	CALLE ENTRE	MASSACHUSETTS AV	RAMON ST	MADERA ST	LA CORTA ST	DEBCO DR	FISHER LN	NEW JERSEY AV	BUENA VISTA AV	W CDS	MASSACHUSETTS AV	KEMPF ST	WASHINGTON ST	446' E/O WASHINGTON ST	w CDS	N CDS	MASSACHUSETTS AV	RAMON ST	FEDERAL BL	JAYNIA ST	MASSACHUSETTS AV	NEW JERSEY AV	CYPRESS AV	NW END	MCKNIGHT DR	SAN PASQUAL CI	W CDS	W CDS	SAN MIGHEL AV	N CDS	ELKHORN ST	BLOSSOM HILL DR	ILDICA ST	LINCOLN ST	PALM ST	MT VERNON ST	ALTON DR	CANION DR	I ABWOOD BD	S CITY I IMIT	BROADWAY	918' N/O S CITY LIMIT	1354' S/O BROADWAY	BROADWAY	CANTON DR	EVELYN ST
Section ID	0100	0200	0100	0200	0300	0400	0200	0000	0,00	0200	0300	0400	0200	0100	0100	0100	0100	0100	0200	0300	0100	0200	0100	0100	0200	0300	0100	0200	0100	0200	0300	0400	0100	0100	0200	0100	0200	0300	0400	0450	0100	0100	0200	0100	0100	0100	0010	0100	0200	0300	0100	0200	0300	0400	0200	0100	OTOONB	010058	0200NB	0200SB	0100	0100	0100
Ctract Name	27400 20400	OSAGE DRIVE	PACIFIC AVENUE	PACIFIC AVENUE	PACIFIC AVENUE	PACIFIC AVENUE	PACIFIC AVENUE	PACIFIC AVENUE	PACIFIC AVENUE	PALM STREET	DAIM STREET	DAIM STREET	PALM STREET	PATERO COURT	PFRGI STREET	PLACENTIA STREET	PLATA COURT	PRIMERA STREET	PRIMERA STREET	PRIMERA STREET	RAMON STREET	RAMON STREET	ROBBIE WAY	ROOSEVELT AVENUE	ROOSEVELT AVENUE	RODSEVELT AVENUE	ROSEMARY I ANE	POSEMARY LANE	BOY STREET	DOV STREET	Т	Τ	Т	Т	SAN ALTOS PLACE	SAN MIGUEL AVENUE	SAN MIGUEL AVENUE		SAN MIGUEL AVENUE		SAN PASQUAL COURT	П	Т	T	T	Т	SHERI LANE	SIEGIE DRIVE	SIEGLE DRIVE	Г	Г	П	П	SKYLINE DRIVE	Т	Т	SVEA COURT	Т	T			П	TANGELOS PLACE
of the second	00000	OSAGDR	DACTAV	PACTAV	PACIAV	PACIAV	PACIAV	PACIAV	PACIAV	PALM ST	PALMSI	DALMST	DAIMST	PATECT	PERGST	PIACST	PLATCT	PRIMST	PRIMST	PRIMST	PAMOST	RAMOST	RORRWY	ROOSAV	ROOSAV	VAZOOG	POSEIN	POSEIN	POVETE	BOVETE	BOVCTR	BOYSTR	RUSSIN	SAALPL	SAALPI	SAMIAV	SAMIAV	SAMIAV	SAMIAV	SAMIAV	SAPACT	SAPAST	SAPAST	SANFDR	SARADR	SCHOLN	SHEKLN	STEGOR	STEGOR	SIEGDR	SKYLDR	SKYLDR	SKYLDR	SKYLDR	SKYLDR	SONOLN	SVEACT	SWEERD	SWFFRD	SWEERD	SWEEWY	TAFTST	TANGPL

www.ncenet.com





NCE

Street ID	Street Name	Section ID	Beg Location	End Location	ñ.	Surface	ines Le	ength Wid	Area (s	if) Last M&R	Last M&R Treatment	Inspected	Inspected
TRACST	TRACY STREET	0100	CORONA ST	NEW JERSEY AV	æ	V	2	492 34	4 16.728	/60	PASS OB FOG AND FLUSH COAT	02/04/2018	79
TWEEST	TWEED STREET	0100	CORONA ST (W)	NEW JERSEY AV	R	0	2	-	-	+	MILL(1.5")+OL(1.5")	02/04/2018	95
TWEEST	TWEED STREET	0500	NEW JERSEY AV	E CDS	æ	0	2	275 34		-	MILL(1.5")+OL(1.5")	02/04/2018	93
VALECT	VALENCIA COURT	0100	N CDS	ORLANDO DR	æ	A	2	-				02/04/2018	100
VISTAV	VISTA AVENUE	0100	NORTH AV	BROADWAY	æ	0	2	630 34	-	0 04/10/2017	SLURRY, TYPE II	01/30/2018	95
VISTAV	VISTA AVENUE	0500	BROADWAY	PACIFIC AV	æ	A	2	330 34	4 11,220	0		02/05/2018	20
VISTAV	VISTA AVENUE	0300	PACIFIC AV	CENTRAL AV	×	A	2	979 24				02/02/2018	18
WASHST	WASHINGTON STREET	0100	BROADWAY	290' S/O BROADWAY	U	A	2	290 34	4 9,860			02/20/2018	54
WASHST	WASHINGTON STREET	0200	GOLDEN AV	188' N/O GOLDEN AV	U	A	1	188 32	2 6,016			02/20/2018	38
WASHST	WASHINGTON STREET	0300	GOLDEN AV	LINCOLN ST	U	٧	2 1.	,301 25	5 32,525	25		02/03/2018	81
WASHST	WASHINGTON STREET	0400	LINCOLN ST	PALM ST	U	V	2 1.	1,292 26	6 33,592	2 09/12/2011	PASS CR 5/16" SCRUB SEAL+ FLUSH COAT	02/03/2018	81
WASHST	WASHINGTON STREET	0200	PALM ST	MT VERNON ST	υ	٧	2 1,	,010	7 27,270	0 09/12/2011	PASS CR 5/16" SCRUB SEAL+ FLUSH COAT	02/03/2018	72
WASHST	WASHINGTON STREET	0090	MT VERNON ST	518' S/O MT VERNON ST	U	V	2	518 22	2 11,396	2		02/03/2018	83
WASHST	WASHINGTON STREET	0000	518' S/O MT VERNON ST	ALTON DR	U	A	2	507 22	2 11,154	-		02/03/2018	49
WASHST	WASHINGTON STREET	0220	ALTON DR	VERNIER DR	Ü	A	2 1	1.148 22	2 25.256	9001/2006	SLURRY SEAL	02/03/2018	48
WASHST	WASHINGTON STREET	0800	VERNIER DR	BLOSSOM LN	U	d	2	L	H	+		02/03/2018	24
WASHST	WASHINGTON STREET	0060	BLOSSOM LN	CANTON DR	J	A	2	568 34	-	-		02/03/2018	95
WATWRD	WATWOOD ROAD	0100	CANTON DR	S CITY LIMIT	æ	0	2 1	L	-	6 08/01/2004	MILL AND THIN OVERLAY	02/07/2018	49
WESTST	WEST STREET	0100	NORTH AV	BROADWAY	×	A	2			H		01/30/2018	8
WESTST	WEST STREET	0200	BROADWAY	PACIFIC AV	×	٧	2	-	-			02/02/2018	93
WESTST	WEST STREET	0300	PACIFIC AV	DAYTONA ST	æ	A	2	314 27	-	06/04/2013	SLURRY, REAS TYPE II	02/02/2018	76
WESTPL	WESTVIEW PLACE	0100	W CDS	MASSACHUSETTS AV	æ	A	2 8	820 34	4 27,880	0 09/12/2011	PASS CR 5/16" SCRUB SEAL+ FLUSH COAT	02/04/2018	81
WOODAV	WOODROW AVENUE	0100	CANTON DR	CALVOCADO ST	×	0	2 6	677 34	4 23,018	8 05/13/2016	WEDGE GRIND+RHMA (1.5") OL	02/07/2018	95
ZEMCDR	ZEMCO DRIVE	0100	LINCOLN PL	GLENCOF DR	a	A	2	920 23	31 160			8105/05/50	36



Inspected	PCI	100	100	100	100	100	100	100	100	100	100	100	100	100	100	100	1001	00,	007	001	100	100	100	100	100	100	100	100	100	100	100	100	100	100	100	100	66	66	66	66	66	66	66	66	66	86	97	97	96	90	95	95	95	95	95	95	95	95	95	95	95	95	95	95
Inspected	Date	02/04/2018	02/04/2018	02/04/2018	02/02/2018	02/02/2018	01/30/2018	02/03/2018	02/02/2018	02/02/2018	02/06/2018	02/04/2018	02/03/2018	02/03/2018	02/03/2018	02/03/2018	02/02/20/20	02/02/20/20	02/02/20/20	07/07/50/50	02/01/2018	02/01/2018	02/20/2018	01/30/2018	02/04/2018	01/30/2018	02/08/2018	02/08/2018	02/04/2018	02/02/2018	02/02/2018	02/02/2018	02/04/2018	02/04/2018	02/04/2018	02/04/2018	02/08/2018	02/06/2018	02/04/2018	02/06/2018	02/03/2018	02/04/2018	02/04/2018	02/06/2018	02/02/2018	02/20/2018	02/08/2018	02/04/2018	02/04/2018	02/03/2018	02/08/2018	02/08/2018	02/08/2018	02/08/2018	02/04/2018	02/07/2018	02/07/2018	02/04/2018	02/06/2018	02/02/2018	02/03/2018	02/07/2018	02/06/2018	02/02/2018
Lact M&D Treatment		STIIRRY TYPE II			SLUBRY, TYPE II	MILL(1.5")+OL(2")	MILL 1.5"+2" HMA OL	SLURRY, TYPE II	SLURRY, TYPE II	SLURRY, TYPE II	SLURRY, TYPE II	SLURRY, TYPE II	MILL(1.5")+OL(2")	MILL(1.5")+OL(2")	MILL(1.5")+OL(2")	MIII(15")+OI(2")	CLIIDOV TVDE II	STORY TABLE	SLURRY, 17PC II	SLUKKT, ITPE II					MILL 1.5"+2" HMA OL	The state of the s			SLURRY, TYPE II	THICK AC OVERLAY(2.5 INCHES)	SLURRY, TYPE II	SLURRY, TYPE II	SLURRY, TYPE II					SLURRY, TYPE II	SLURRY, TYPE II	SLURRY, TYPE II	SLURRY, TYPE II	SLURRY, TYPE II	SLURRY, TYPE II	SLURRY, TYPE II	SLURRY, TYPE II	SLURRY, TYPE II		SLURRY, TYPE II	SLURRY, TYPE II WITH DIGOUIS	SLUKKT, ITPE II							BASS CD 5/16" SCOIR SEAL + FILISH COAT	SLURRY, REAS TYPE II	MILL 2"+TRUPAVE+2" OL	MILL(2")+FABRIC+HMA(2") OL	MILL(1.5")+OL(2")		MILL AND THIN OVERLAY	MILL 1"+TRUPAVE+2" HMA OL
Last M&R	Date	04/10/2017	100000000000000000000000000000000000000		04/10/2017	08/01/2011	04/10/2017	04/10/2017	04/10/2017	04/10/2017	04/10/2017	04/10/2017	05/15/2017	05/15/2017	05/15/2017	05/15/2017	04/10/2012	04/10/2012	04/10/2017	04/10/2017					04/10/2017				04/10/2017	04/10/2017	04/10/2017	04/10/2017	04/10/2017					04/10/2017	04/10/2017	04/10/2017	04/10/2017	04/10/2017	04/10/2017	04/10/2017	04/10/2017	04/10/2017		04/10/2017	04/10/2017	04/10/201/							1102/21/00	11/28/2012	05/17/2017	09/14/2010	09/12/2010		08/01/2009	03/07/2014
Area (cf)	0000	11 900	34 584	14.916	9.801	34,203	7,359	12,844	21,284	12,308	52,272	37,774	27.076	43.551	10.276	42,770	43.660	20000	30,022	04,040	21,060	21,060	23,450	23,968	17,457	13,338	4,025	4,025	9.310	5.032	43.758	49.810	18,972	13,804	40,095	12,144	15,328	53,130	92.739	4.408	36,108	24,925	35,451	32,406	20,434	7,004	13,065	6,954	10,461	10,813	21.120	20,522	31,776	20,160	6,630	52,440	35,373	4.556	26,858	12,630	21,084	10,098	13 299	16,966
Width	3	34	33	33	33	39	33	38	34	34	33	34	28	27	38	36	37	3	* 00	9	39	39	32	32	33	38	35	35	38	34	34	34	34	28	33	33	32	30	34	38	34	25	27	33	34	34	39	38	33	52	32	31	32	28	30	38	34	34	56	30	45	33	33	34
Length	3	350	1 048	452	297	877	223	338	979	362	1,584	1,111	296	1.613	367	1.645	1 1 80	1,100	1,000	1,700	240	240	670	749	529	351	115	115	245	148	1.287	1,465	558	493	1,215	368	479	1,771	1,964	116	1,062	666	1,313	982	601	506	335	183	317	151	099	662	993	720	221	1,380	106	134	1,033	421	205	306	351	499
l space	,	2	,	2	2	2	2	2	2	2	2	2	2	2	-	,	, ,	,	,	1	2	3	2	2	2	4	3	3	2	2	2	2	2	2	2	2	2	2	2	2	2	2	2	2	2	2	3	2	7	7	2	2	2	1	2	2	2	2	2	2	2	2	2	2
Surface	Type			V	4	0	0	A	0	0	0	0	0	0	0	0	0				V	A	V	A	0	A	A	A	0	0	0	0	0	A	A	V	A	0	0	V	0	0	0	0	0	0	4	0	0	•	4	V	A	A	V	0	<	A	0	0	0	< <	4 0	0
1		2 0	0	2	2	2	ď	U	æ	×	~	æ	×	8	2	~	0		2 0	¥ .	V	A	æ	œ	æ	R	C	J	æ	~	~	~	æ	æ	æ	~	A	œ	æ	0	æ	œ	œ	æ	æ	æ	4	œ	~ 0	¥ <	4	A	A	æ	œ	U	0	2	æ	œ	U	œ c	×α	2
end Location		SAN ALTOS BI	CAN ALTOC DI	ORI ANDO DR	F CDS	NORTH AV	MAIN ST	SCHOOL LN	LONGDALE DR	E CITY LIMIT	FAIRHAVEN ST	RAMON ST	GOLDEN VIEW TERR	BOY ST	ADAMS ST	DAIM ST	I A COBTA CT	LA CORTA SI	KAMON SI	LACORIACI	NORTH AV	N CITY LIMIT	BROADWAY	SAN MIGUEL AV	S CDS	LEMON GROVE AVENUE	LEMON GROVE WY	LEMON GROVE AV	SAN ALTOS PL	F CDS	RAMON ST	MADERA ST	LA CORTA ST	PERGL ST	BROADWAY AV	ORLANDO DR	OLIVE ST	ALTON DR	ALBERDI DR	CITRONELLA ST	SKYLINE DR	CENTRAL AV	SAN MIGUEL AV	WASHINGTON ST	LEBUAN DR	BLOSSOM LN	MASSACHUSETTS AV	EL PRADO AV	PACIFIC AV	MI VERNON SI	BUENA VISTA AV	WEST ST (W)	VISTA AV	E END	NEW JERSEY AV	WOODROW AV	LANSING DR	END OF PUBLIC	ALTON DR	E CDS	LEMON GROVE WY	PACIFIC AV	DAIN CI	S CDS
		MADEKA SI	TAMOELOS BI	TANGELOS PL	MVBA ST	HIGH ST	OLIVE ST	LEMON GROVE AV	LONGDALE DR	WATWOOD RD	LEMON GROVE AVE	MASSACHUSETTS AV	WASHINGTON ST	COLDEN VIEW TERR	BOX ST	ADAMS CT	ADAMS SI	LA CORTA ST	MASSACHUSETTS AV	RAMON ST	N CITY LIMIT	NORTH AV	NORTH AV	BURNELL AV	SAN MIGUEL AV	OLIVE ST	LEMON GROVE AV	LEMON GROVE WY	FI PRADO AV	PRIMERA ST	MASSACHUSETTS AV	RAMON ST	MADERA ST	MASSACHUSETTS AV	EVELYN ST	N CDS	LEMON GROVE AV	FAIRHAVEN ST	RAMON ST	I FMON GROVE AV	CITRONELLA ST	PACIFIC AV	CENTRAL AV	KEMPF ST	W CDS	SARAWAK DR	VISTA AV (W)	W CDS	BROADWAY	CYPRESS AV	NEW JERSEY AV	NEW JERSEY AV	WEST ST (W)	W END	W CDS	LEMON GROVE AV	WOODROW AV	TWEED ST	MT VERNON ST	DREXEL DR	N. CITY LIMIT	BROADWAY	W CDS	LANSING DR
The second second	OF HOMBE	0400	0100	0100	0100	00100	0200	0800	0100	0100	0100	0400	0500	0090	0000	0000	0000	0100	0200	0300	0100SBNEW	1100NBNEW	0100	0200	0100	0090	0800E	0800W	0100	0100	0200	0300	0100	0200	0100	0100	OROOWB	0200	0500	0100	0100	0200	0300	0100	0100	0100	1300WB	0100	0100	0100	050058	1100WB	1200WB	0100	0100	0100	0200	0400	0400	0100	0100	0200	0100	0100
	Street Name	69TH STREET	ALBERDI DRIVE	AVALON WAY	BROADWAY AVENUE	BROCK COURT	BUENA VISTA AVENUE	CENTRAL AVENUE	DEBORAH PLACE	DEVILLE DRIVE	EI DOBA STREET	EL DOAD AVENIE	COLDEN AVENUE	GOLDEN AVENUE	GOLDEN AVENUE	GOLDEN AVENUE	GOLDEN AVENUE	LA CORTA CIRCLE	LA CORTA STREET	LA CORTA STREET	LEMON GROVE AVENUE	LEMON GROVE AVENUE	MAIN STREET	MAIN STREET	NINA ROAD	NORTH AVENUE	NORTH AVENUE	MODITH AVENUE	DI ACENTTA CTORET	PLACENTA SINCE	PLAIA COOKI	PRIMERA STREET	DAMON CTREET	POCEMADY LANE	TANGELOS PLACE	MAI ENCTA COLIDA	VALENCIA COOK	EL DOBA STREET	EL DOAD AVENUE	LINCOLM STREET	LONGO A F DRIVE	NEW JEDSEY AVENUE	NEW JEDSEY AVENUE	ROY STREET	SARAWAK DRIVE	LEBUAN DRIVE	BROADWAY	PATERO COURT	NEW JERSEY AVENUE	ARCADIA AVENUE	BROADWAY	BROADWAY	BROADWAY	BROADWAY NORTH FRONTAGE	BRUNEI COURT	CANTON DRIVE	CANTON DRIVE	CODOMA CIDECT	CYPRESS AVENUE	DREXEL COURT	GROVE STREET	HARRIS STREET	JADAM WAY	KOE STREET
Service Control	Street ID	69THST	T			BROCCI	BUVIAV	DURINAV	DEBOPI	DEVIDE	ELDOCT	ELDOSI	CLPKAV	GOLDAV	GOLDAV	GOLDAV	GOLDAV	LACOCI	LACOST	LACOST	LEGRAV	LEGRAV	MAINST	MAINST	NINARD	NORTAV	NORTAN	MODITAN	MONIAN	PLACSI	PLAICI	PRIMSI	FAIRSI	BOCEIN	TANCBI	TANGEL	VALECT	FLOOST	CLOOSI	ELPRAV	CINCO	LUNGON	NEJEAV	BOYSTR	SARADR	LEBUDR	BROADW	PATECT	NEJEAV	ARCAAV	BROADW	BROADW	MOADA	BROAFT	BRUNCT	CANTDR	CANTDR	CENTAV	CVPRAV	DREXCT	GROVST	HARRST	JADAWY	KOESTR

L	1	J
Ī		j
-	5	P
9		ii.
Ċ	\$	Þ

Inspected	95	95	95	95	95	96	95	96	90	8	94	94	94	94	03	200	25	93	93	93	93	93	93	93	93	93	93	03	200	93	93	93	93	93	92	92	65	92	10		100	100	91	06	06	06	90	06	06	06	06	68	60	60	80	88	000	000	88	88	87	87	86	98	90	00	980	85	88	85
Inspected	02/07/2018	02/04/2018	01/30/2018	02/03/2018	02/02/2018	02/04/2018	01/30/2018	02/03/2018	02/02/20/20	02/07/2010	02/01/2018	02/06/2018	01/30/2018	02/02/2018	8100/00/00	02/04/2010	02/04/2018	02/01/2018	02/04/2018	02/04/2018	02/06/2018	02/01/2018	02/06/2018	02/06/2018	01/30/2018	01/30/2018	02/04/2018	02/04/2018	0707/2010	02/00/2018	02/06/2018	02/02/2018	02/04/2018	02/02/2018	02/02/2018	02/04/2018	02/04/2018	02/01/2018	02/05/2018	0102/20/20	0102/10/20	02/06/2018	02/07/2018	02/08/2018	02/08/2018	02/20/2018	02/02/2018	02/03/2018	01/30/2018	02/02/2018	02/20/2018	02/04/2018	02/08/2018	01/30/3018	02/02/2018	02/01/2018	02/03/2010	02/02/2010	02/04/2018	02/20/2018	02/06/2018	02/02/2018	02/06/2018	02/20/2018	02/20/2010	02/03/2018	02/03/2018	02/08/2018	02/03/2018	02/03/2018
Last M&R Treatment			MILL 4' EDGE+TRUPAVE+1.5" HMA		MILL(1,5")+HMA(1,5") OL	MILL(1.5")+OL(1.5")	SLURRY, TYPE II		WEDGE COIND LOHMA (1 5") OF	WEDGE GRINDTAINER (1.3 ) OF			MILL AND THIN OVERLAY	MILL(1.5")+HMA(1.5") OL		MILL 4 ET TOUGHT . 4 ET OU UMA	MILL 1.3 + IRUPAVE+1.3 UL IIMA		MILL 1.5"+2" HMA OL	PASS QB		CHIP SEAL AND SLURRY SEAL	PASS QB		MILL AND THIN OVERLAY	MILL AND THIN OVERLAY		MILL AND THIN OVERLAY	MILL SHOULD STORY OF THE OWNER, OWNER, OWNER	MILL I +IRUPAVE+Z HMA OL	ARAM SYSTEM II	MILL 4' EDGE+TRUPAVE+1.5" HMA	MILL(1.5")+OL(1.5")	The second secon	CHIP SEAL AND SLURRY SEAL	MILL(1.5")+OL(1.5")	PASSOR	MILL(1.5*)+OL(2*)	SLIBRY TYPE II	CHID CEAL AND CHIDDY CEAL	DACE OR	PASS QB	MILL I +1.5 HMA OL				MILL 1"+TRUPAVE+1.5" HMA OL	MILL AND THIN OVERLAY	MILL AND THIN OVERLAY	MILL(1.5")+HMA(1.5") OL	2000	PASS QB	MILL 1 C"+TRIIDAVE+1 C" OI HMA	MICE IS TINGENETES OF THE	CHID SEAL AND STUBBY SEAL	MIL(1 5")+OL(2")	MILL AND THIN OVERLAN	MILE AND THIS OVEREAT	ARAM SYSTEM II		CHIP SEAL AND SLIIRRY SEAL	SLURRY SEAL	MILL AND 2" OVERLAY	THE WAY TO SELECT	PASS CD 5/16" SCBIIB SEAL+ FILISH COAT	DACE OF EAST COMING CEAL - FLUSH COAT	PASS CK 3/16 SCRUB SEAL+ FLUSH CUAL			MILL AND THIN OVERLAY
Last M&R Date			06/05/2012		06/01/2010	08/01/2012	04/10/2017		05/13/2016	0102/01/00			08/01/2009	09/01/2010		06/06/2013	2102/60/00		08/21/2014	11/23/2010		09/12/2011	08/01/2009		08/01/2009	08/01/2009		08/01/2007	1002/10/01	10/03/2014	08/01/2009	06/05/2012	08/01/2012	The second secon	09/12/2011	08/01/2014	11/23/2010	09/12/2011	04/10/2017	00/13/2011	08/01/2000	00/01/2009	00/00/5010			0.000000	06/06/2012	08/01/2006	08/01/2009	06/01/2010	0.000000000	11/30/2010	06/05/2012	2007/20/20	09/12/2011	09/12/2011	08/01/2006	00/07/20/00	08/01/2009		08/01/2009	08/01/2006	08/01/2009	2007/20/00	09/12/2011	09/12/2011	09/12/2011			08/01/2006
Area (sf)	24,760	18,972	15,600	11,670	52,136	17,306	21.420	19 312	23.018	010/07	22,288	33,775	49,290	51.400	7 368	16 640	040'01	17,120	28,730	6,496	22,320	4,500	8,118	18,480	12,180	19,865	5.712	28 994	15 164	10,104	5,032	11,187	9,350	8,316	18,386	43,928	35.394	56.064	5,202	7 200	6 573	15 313	215,512	21,104	071,120	16,074	060'6	33,472	7/8//	81,624	0/7'/7	13 801	12,691	19 227	8 903	32.075	17 184	7 168	16.140	28,458	6.479	20,600	21.450	38 115	41 102	11 340	11,246	20,398	17,020	10,370
Width	40	34	25	30	38	34	34	34	34	000	38	35	30	40	24	40	2	40	34	59	36	36	33	33	42	56	24	38	25	24	34	33	34	28	59	34	34	48	34	30	63	33	200	35	35	38	30	32	32	28	30	20	30	20	20	33	24	28	30	31	31	40	33	333	38	30	000	31	37	34
Length (ft)	619	558	624	389	1,372	509	630	568	677	3200	1,3/6	965	1,643	1.285	307	416	075	875	845	224	620	125	246	260	290	685	238	763	446	011	148	339	275	297	634	1,292	1.041	1.168	153	243	106	764	404	700	000	473	303	1,046	047	2,148	906	470	420	663	307	972	716	356	538	918	500	515	650	1.155	1 084	306	067	929	460	305
Lanes	2	2	2	2	2	2	2	2	,	,	7	7	2	2	2	2	,	7	7	2	2	7	2	2	2	2	2	2	,	,	7	7	2	2	2	2	2	2	2	-	2	3	,	7	7 .	,	-	7	,	7	7	, .	,	, ,	-	, ,	-	, ,	2	2	2	2	2	1	, ,	,	7	7	7	2
Surface	A	A	0	A	0	0	0	A	c	,	¥.	V	0	0	A			× (	0	A	V	A	0	A	0	0	V	c			A	0	0	A	0	0	A	0	A					٠.	K <	× (	0	0			4			A	A	0	0	0	V	A	V	A	0	A	4			¥ .	A	0
ñ	0	æ	æ	×	ď	æ	œ	0	a		اد	×	S	æ	a	0	4	0	×	æ	×	U	æ	æ	U	U	×	a	0	4	×	×	ď	ď	ď	×	œ	U	æ	0	9	4 0		< <	× (	ء ر	¥	٥	× 0	×	٥	4	ς α	2	×		U	0	æ	U	æ	0	æ	0	, ,	,	,	K 0	×	0
End Location	E END	BRUNEI CT	HARRIS ST	CAMINO DE LAS PALMAS	RAMON ST	NEW JERSEY AV	BROADWAY	CANTON DR	CALVOCADO ST	CONTINE DO	SKTLINE DR	WASHINGTON ST	MAIN ST	LINCOLN ST	MT VERNON ST	CENTDA! AV	MATRICT	MAIN 31	MASSACHUSELIS AV	E CDS	N END OF PUBLIC	COLUMBUS PL	FAIRHAVE ST	LYNDINE ST	MCKNIGHT DR	BONITA ST	TRACY ST	SAN ALTOS PI	AAE' E/O WACHINGTON CT	TO TO THE STREET OF STREET	ILDICA SI	SCDS	E CDS	PACIFIC AV		MT VERNON ST	MT VERNON ST	HILLTOP DR	E CDS	CANTON DR	I AWEORD DI	DAIM AV	NEW JEDSEN AV	NEW JEDSEN AV	EATDEAN OD	FAIRTAX DR	ENGLEWOOD DR	WASHINGTON SI	S CAD	S CITY I THIEF	S CLIT LIMIT	FMON GROVE AV	ORANGE PI	DAVIDSON AV	BRYAN CT	GROVE ST	HARDY DR	TWEED ST	SE CDS	918' N/O S CITY LIMIT	BLOSSOM HILL DR	S END	PALM AV	SKYLINE DR	CYPRESS AV	MAIN ST	BILENA VICTA AV	DAIM CT (DEC)	PALM SI (RES)	MAIN ST
Beg Location	WASHINGTON ST	TWEED ST	VISTA AV	W CDS	MASSACHUSETTS AV	CORONA ST (W)	NORTH AV	BLOSSOM LN	CANTON DR	EATDEAY OD	MINTAN UN	KEMPF 51	BONITA ST	GOLDEN AV	N END	N CDS	OI IVE CT	CAM DACOUNT CT	SAN FASQUAL SI	GOLDEN LAKE RD	CAMINO DE LAS PALMAS	HILLIOP DR	N CDS	CHATSWOOD DR	MASSACHUSETTS AV	MCKNIGHT DR	SAN MIGUEL AV	LA CORTA ST	WASHINGTON ST	ag Tim MOSOOIS	PEOSSON HILL DR	LAKWOOD KD	NEW JERSEY AV	BROADWAY	LANSING RD	SAN MIGUEL AV	GREEN LAKE RD	GROVE ST	PRIMERA ST	DREXEL CT	N CDS	LONGDALF DR	WEST ST (W)	BLIENA VICTA AV	I ANSING DR	CAVITAE OD	SKILINE OR	346' W/F BILENA WETA AV	DAMON CT	1354' C/O BDOADWAY	GOLD LAKE DO	OI IVE ST	CITRONELLA AV	SAN MIGUEL AV	LINCOLN ST	LEMON GROVE AV	CYPRESS AV	TRACY ST	ILDICA ST	S CITY LIMIT	N CDS	MOUNT VERNON ST	JEFFERSON ST	CITRONELLA ST	NEW JERSEY AV	CYPRESS AV	OI IVE ST	DAIM CT (ADT)	PALM SI (ARI)	OLIVE ST
Section ID	0100	0090	0200	0050	0100	0100	0100	0060	0100	0400	00.0	0010	0090	0100	0200	0100	0100	0300	0000	0100	0200	0300	0100	0100	0400	0200	0400	0500	0200	0000	0000	0010	0020	00200	0400	0200	0100	0200	0100	0200	0100	0100	OAOOFR	1000WB	0300	0000	0000	0450	0200	02000	0100	0700EB	0100	0400	0100	0100	0800	0200	0300	0100NB	0100	0100	0100	0200	0400	0450	0900WB	0100	0010	0090
	LEMON GROVE PARK LOT	NEW JERSEY AVENUE	NORTH AVENUE	PALM STREET	SAN ALTOS PLACE	TWEED STREET	VISTA AVENUE	WASHINGTON STREET	WOODROW AVENUE	CANTON DRIVE	DABOVI STREET	MT VICTOR CTORCT	T	7	BETH PLACE	CHATEAU WAY	Г	EL PRADO AVENUE	GREEN LAKE BOAD	II DICA STORET	I EMON CBOVE WAY	LOCKE BLACE	MAZED CENTER	MAZER SIREE!	MI VERNON SIREE!	MT VERNON STREET	NEW JERSEY AVENUE	RAMON STREET	ROY STREET	STEGLE DRIVE	SVFA COURT	TWEEN CYBECT	WEST STREET	WEST STREET	DREXEL DRIVE	GLEBE ROAD	GOLD LAKE ROAD	LEMON GROVE WAY	CORTA DEL SUR	DREXEL DRIVE	LAWFORD COURT	MYRA STREET	BROADWAY	BROADWAY	CANTON DRIVE	DAYTON DRIVE	MT VERNON STREET	NORTH AVENUE	SAN ALTOS PLACE	SWEETWATER ROAD	BLUE LAKE ROAD	BROADWAY	BRYAN COURT	BUENA VISTA AVENUE	ORANGE PLACE	LEMON GROVE WAY	MT VERNON STREET	NEW JERSEY AVENUE	SIEGLE DRIVE	SWEETWATER ROAD	CRAIG COURT	LEMON GROVE SENIOR CENTER	DENNIS LANE	LINCOLN STREET	SAN MIGUEL AVENUE	SAN MIGUEL AVENUE	BROADWAY	CAMINO DE LAS PALMAS	CENTOAL AVENUE	CENTRAL AVENUE
Street ID	LEMLOT	NEJEAV	NORTAV	PALMST	SAALPL	TWEEST	VISTAV	WASHST	WOODAV	CANTDR	DARRST	MTVECT	TO TO TO	SCHOLN	BETHPL	CHATWY	CIVLOT	FLPRAV	GRIARD	TOTOT	FGRWY	OCKDI	MAZECT	HAZES!	MINESI	MIVESI	NEJEAV	RAMOST	ROYSTR	SIEGDR	SVEACT	TWEECT	WECTET	MESISI	DKEXUK	GLEBKD	GOLARD	LEGRWY	CODESU	DREXDR	LAWFCT	MYRAST	BROADW	BROADW	CANTDR	DAYTDR	MTVEST	NORTAV	SAALPL	SWEERD	BLLARD	BROADW	BRYACT	BUVIAV	ORANPL	LEGRWY	MTVEST	NEJEAV	SIEGDR	SWEERD	CRAICT	LEMSEN	DENNIN	LINCST	SAMIAV	SAMIAV	BROADW	CDLPLM	CENTAV	CELLINA



Inspected	85	85	85	85	85	84	84	84	83	83	83	83	83	83	83	500	000	200	83	82	82	82	82	82	82	83	70	19	81	81	81	81	81	18	10	100	100	81	80	80	80	80	80	80	80	80	80	80	80	79	79	79	78	78	78	78	78	78	77	77	77	77	11	11	11	11	76	76	76
Inspected	02/20/2018	02/02/2018	02/06/2018	02/06/2018	02/06/2018	02/02/2018	02/08/2018	02/08/2018	02/06/2018	02/02/2018	02/02/2018	02/02/2018	02/03/2018	02/02/2018	02/04/2018	0102/20/20	0702/50/50	02/04/2010	02/03/2018	02/06/2018	02/02/2018	02/02/2018	02/02/2018	02/03/2018	03/20/2018	02/02/20/20	0707/20/20	02/03/2018	02/06/2018	02/02/2018	02/03/2018	02/03/2018	02/20/2018	01/30/3018	02/03/2010	02/03/20/20	02/03/2018	02/04/2018	02/06/2018	02/08/2018	02/06/2018	02/02/2018	02/06/2018	02/02/2018	02/03/2018	02/07/2018	02/04/2018	02/01/2018	02/08/2018	01/30/2018	02/02/2018	02/04/2018	02/02/2018	02/06/2018	02/20/2018	02/08/2018	02/08/2018	02/08/2018	03/08/2018	02/06/2010	02/04/2010	03/02/20/20	8106/30/60	07/00/2018	01/30/2018	02/04/2018	01/30/2018	02/01/2018	02/02/2018
Last M&R Treatment		SLURRY SEAL	PASS QB	ARAM SYSTEM II	SLURRY, REAS TYPE II OVER III	PASS QB	MILL AND THIN OVERLAY	MILL AND THIN OVERLAY	ARAM SYSTEM II	PASS QB	MILL AND THIN OVERLAY	MILL AND THIN OVERLAY		ARAM SYSTEM II	DASC OB	ON COUNTY COMP TIME	MILL AND ININ OVERLAT			ARAM SYSTEM II	MILL AND THIN OVERLAY	ARAM SYSTEM II	MILL AND THIN OVERLAY		CHTD CEAL AND CLUBDY CEAL	CHIBBY TYPE II	SLURRI, ITPE II	SLUKKT SEAL	CHIP SEAL AND SLURRY SEAL	MILL AND THIN OVERLAY		PASS OB	MILL AND THIN OVERLAY	ADAM CVCTEM II	ARAH SISIEM III	TACO HOLLIS CERTIS CENTS OF SOLIS	PASS CR 3/16 SCRUB SEAL+ FLUSH CUAL	PASS CR 5/16" SCRUB SEAL+ FLUSH COAT	PASS QB				ARAM SYSTEM II	MILL AND THIN OVERLAY		PASS QB FOG AND FLUSH COAT	PASS QB	C.I.R.(3")+RHMA(1.5")+TruPav		MILL AND THIN OVERLAY	PASS QB	PASS QB FOG AND FLUSH COAT	SLURRY SEAL	CHIP SEAL AND SLURRY SEAL		MILL AND THIN OVERLAY				80 3348	MILL AND THIN OVERLAY	CUTO CEAL AND CLIDDOV CEAL	CHIL SCAL AND SLUKKI SCAL	** ************************************	AKAM SYSTEM II	Control of the contro	MILL AND THIN OVERLAY	C.I.R.(3") + RHMA(1.5")	I are hard I great hard.
Last M&R	Date	04/10/2017	08/01/2009	08/01/2009	09/16/2013	08/01/2009	08/01/2004	08/01/2004	08/01/2009	08/01/2009	08/01/2004	08/01/2005		08/01/2009	11/30/2010	0102/06/11	00/01/2000			08/01/2009	08/01/2004	08/01/2009	08/01/2005		1100/11/00	04/10/2017	04/10/201/	08/01/2006	09/12/2011	08/01/2004		09/12/2011	08/01/2006	00/01/20/00	00/01/2003	**********	09/12/2011	09/12/2011	08/01/2009				08/01/2009	08/01/2005		09/12/2011	08/01/2009	08/01/2007		08/01/2007	08/01/2009	09/12/2011	08/01/2006	09/12/2011		08/01/2004				1100/12/2001	08/01/2006	00/11/2000	1102/21/60	0000110100	08/01/2009	2000110100	08/01/2007	08/01/2009	VOI VAT AVVO
Area (sf)	15.675	7.140	13,158	3,060	26,078	54,196	111,600	24,940	36,822	18,252	15,552	77,717	15.300	34 068	6 944	20.00	40,401	40,491	11,396	5,610	12,525	4,320	22,920	108.768	12 045	2 060	3,000	64,449	24,453	8,975	14,828	36.445	11 439	10 046	30,040	22,363	33,392	27,880	23,002	20,398	22,372	14,600	18,590	896'6	28,770	15,295	7,623	6,844	860'09	11,729	17,400	16,728	14,760	48,178	9.576	41.033	10.230	50.098	37 536	01000	14 008	7 000	6 575	5,5/5	069/1	9,184	2 206	33 150	4,884
=	25	30	34	34	34	34	62	58	34	56	27	31	34	34	30	23	200	200	77	30	25	30	30	99	33	34	5 2	31	33	25	44	37	31	37	36	20	97	34	31	31	28	25	92	28	70	19	33	59	37	37	40	34	40	34	28	37	33	32	32	30	30	34	30	0	67	87	52	36	33
£	627	238	387	06	767	1,594	1,800	430	1,083	702	576	2,507	450	1 000	236	200	2116	1,22,	518	187	501	144	764	1.648	365	200	200	5,072	741	359	337	985	360	310	1 204	1,301	7677	820	745	658	799	584	715	356	411	805	231	236	1,354	317	435	492	369	1,417	342	1.109	310	1 354	1173	667	371	335	223	677	010	328	2,327	192	148
Lanes	2	2	2	2	2	2	3	4	2	2	2	2	2	,	,	2 0	,	1	7	2	2	2	2	3	1	,	,	7	2	2	2	2	2	, ,	4	7 0	7	7	7	2	2	2	2	2	3	2	2	2	2	2	2	2	-	2	2	3	3	,	,	,,	,	, ,	,,	7	7	7	7 6	2	2
	A	A	0	V	A	0	0	0	A	0	0	0	A	4				۷.	4	V	0	A	0	A				A	V	0	A	A	c	,			4	V	0	V	A	A	A	0	V	A	0	0	A	0	0	A	٨	A	V	0	V							κ.	۷.	4	0	0	A
5	æ	æ	×	æ	æ	×	A	A	Я	×	æ	æ	R	0	40	-	,	×	٥	×	æ	×	×	U	0		2 0	,	ď	æ	×	a		0	2	,	اد	~	×	٧	æ	R	æ	×	U	æ	æ	A	U	U	æ	×	0	æ	æ	A	4		,			, .	2 0	× 4	×	×	0	A (	2
End Location	OI IVE ST	SARAWAK DR	NOBLE ST	CIRCLE DR	MEADOW LN	S CITY LIMIT	MADERA ST	SAN ALTOS PL	SIEGLE DR	OSAGE DR	LANSING DR	BARTON DR	ACACIA ST	MT VEDNON CT	F CDC	E CD3	CYPRESS AV	MASSACHUSETTS AV	518' S/O MT VERNON ST	SW CDS	LANSING DR	S CDS	ALTON DR	422' W/O COLLEGE AV	MAZED CT	CITOONELLA CT	CITRONELLASI	MASSACHUSETTS AV	DARTMOOR DR	LANSING DR	SCHOOL LN	WASHINGTON ST	CKVI INE DD	CENTRAL AN	LENIKAL AV	LINCOLN SI	PALM ST	MASSACHUSETTS AV	WASHIGTON ST	OLIVE ST	E CDS	LANSING DR	S CDS	BAKERSFIELD ST	CENTRAL AV	LEMON GROVE WY	EL PRADO AV	GOLDEN AV	BROADWAY	PACIFIC AV	CYPRESS AV	NEW JERSEY AV	MAIN ST	S CDS	CENTRAL AV	FI PRADO AV	MAIN CT	1354 C/O BBOADWAY	LADDIC CT (C)	GLODING OF	OLIVE ST	DOEVEL OT	C CHO OF BURNT	S END OF PVMN	MAIN SI	S CDS	SAN MIGUEL AV	CYPRESS AV	WEST ST
Beg Location	RIIFNA VISTA AV	N CDS	LOCKE PL	MT VERNON ST	446' E/O WASHINGTON ST	CANTON DR	MT VERNON ST	EL PRADO AV	GRAIG ST	CANTON DR	CANTON DR	BAKERSFIELD ST	SCHOOL IN	DAIN AV	PALM AV	GOLD LAKE KD	LEMON GROVE AV	W CDS	MT VERNON ST	SIEGLE DR	CANTON DR	ILDICA ST	BARTON DR	CENTRAL AV	ALTON DO	ALION DR	LEMON GROVE AV	CHATEAU WY	DAVENTREE	CANTON DR	LEMON GROVE AV	KEMDE CT	HADOV DD	CHIESCH CT	CHURCH SI	GOLDEN AV	LINCOLN ST	W CDS	ROY ST	BUENA VISTA AV	w cds	CANTON DR	MT VERNON ST	EL DORA ST	411' W/O CENTRAL AV	END OF PUBLIC	COSTADA CT	BROADWAY	918' N/O S CITY LIMIT	BROADWAY	N CDS	CORONA ST	OLIVE ST	ILDICA ST	951' S/O BROADWAY	MADERA ST	CAN ALTOC BI	DOOR DINAN	BRUADWAT	MASSACHUSELIS AV	W CD3	CIPRESS AV	BLUSSOM LN	MT VERNON ST	BURNELL AV	SAN MIGUEL AV	PACIFIC AV	SAN MIGUEL AV	HARRIS ST
Section ID	0200	0100	0100	0100	0300	0100	0090	0800	0100	0100	0200	0200	0000	0000	0100	0100	0000	0100	0090	0100	0200	0100	0300	0400	0000	0100	0100	0200	0100	0100	0100	0400	0000	0050	0200	0300	0400	0100	0100	0600EB	0100	0500	0100	0100	0300	0100	0100	030058	0200NB	0200	0200	0100	0100	0200	0300	0200	00000	030030	010058	OZODEB	00100	0000	0100	0060	0200	0100	0300	0600SB	0300
Street Name	orto modifica	JAMA I AME	JAVA LANE	T		ANGELUS AVENUE	1	1	BLOSSOM HILL DRIVE	L		T	T	T	Ī				WASHINGTON STREET	П	L		ENSENADA STREET		1				DENSTONE PLACE	Г	COLDEN AVENUE	I	T		T			WESTVIEW PLACE			Γ		Т	Т	Т	HILLTON DRIVE	T	T	T		L	TDACY STREET	L	T	T	MANUAL STREET	T	WASSACHUSELIS AVENUE	Т	T	T	T		- 1	T OLIVE STREET	٦		П	T LINCOLN STREET V PACIFIC AVENUE
Street ID	100000	CHURSI	JAVALN	LAWFPL	DOVETO	ANGEAN	MASSAV	MASSAV	BLOSDR	CAMEDR	DIEDODE	CNCCCT	COCIONI	GOLDAV	HARDDR	LOLARD	MTVEST	ROSELN	WASHST	BLOSCT	FLRODR	FIVECT	ENCECT	CHOCOL	FEDEBL	LYNDIN	MONTST	CENTAV	DENSPL	FAIRDR	VACIOO	GOLDA	GOLDAY	MTVEST	OLIVST	WASHST	WASHS	WESTPL	BALDRD	BROADW	CIRCOR	COLFDR	FUGEOR	FNSFST	FEDERI	HILLDR	IADIDI	LECDAN	CWEED	RIVIAL	CITECT	TOACCT	CITUAL	DATADO	CHILD	MAINS	MASSA	MASSAV	SWEER	BROADW	CASALN	CENTAV	DREXDR	GOLDAV	OLIVST	SHERL	BUVIAV	LEGRAV	PACIAV

Inspected	76	76	75	75	75	75	75	7.4	7.4	7.4	100	/3	73	73	73	72	7.2	7.2	7/		71	7.1	7.1	71	7.1	12		-	71	70	20	000	2	70	70	70	69	69	600	60	60	69	69	89	89	89	63	60	/9	67	67	67	29	99	65	64	64	63	63	3 3	503	63	29	62	62	62	62	- 61		100	61	09	09	09
Inspected	02/02/2018	02/01/2018	02/04/2018	02/06/2018	02/02/2018	02/02/2018	02/03/2018	02/08/2018	02/02/2018	01/02/2018	02/20/20/20	02/03/2018	02/03/2018	02/04/2018	02/03/2018	02/03/2018	8100/20/20	02/02/20/20	02/03/2010	02/04/2018	02/03/2018	02/03/2018	02/03/2018	02/06/2018	8100/00/00	02/02/2018	02/02/2010	02/02/2018	02/03/2018	02/06/2018	02/04/2018	03/00/00/00	02/08/2018	02/02/2018	02/02/2018	02/08/2018	02/02/2018	02/04/2018	0100/00/00	07/20/2010	02/20/2018	02/06/2018	02/02/2018	02/03/2018	02/02/2018	02/03/2018	02/02/20/20	07/04/2010	02/03/2018	02/08/2018	02/06/2018	01/30/2018	01/30/2018	02/08/2018	02/03/2018	02/02/2018	02/06/2018	8100/00/00	8100/00/00	0107/00/00	02/22/2018	02/03/2018	01/30/2018	02/03/2018	02/03/2018	02/20/2018	02/08/2018	02/06/2018	02/00/2010	07/00/2018	01/30/2018	02/08/2018	02/02/2018	02/20/2018
Last M&R Treatment	ARAM SYSTEM II	SLURRY, REAS TYPE II		CHIP SEAL AND SLURBY SEAL	CHIP SFAL AND SLIBBY SFAL			MILL AND THIN OVERLAY	MILL AND THIN OVERLAY	ADAM CVCTEM II	CHINDS CEAL	SLUKKY SEAL	MILL AND THIN OVERLAY	SLURRY, REAS TYPE II			PASS CR 5/16" SCRIIR SFALL FLIISH COAT	DACE OF CAST COURS CEAL CLICH COAT	TASS ON 3/10 SCRUB SCAL+ TLUSH CUAL	PASS UB	MILL AND THIN OVERLAY			PASS QB	CIR(3") + RHMA(15")	MILL AND THIN OVERLAY	MILL AND THIN OVERLAT	MILL AND THIN OVERLAY		CHIP SEAL AND SLURRY SEAL	PASS OR	05.000			CHIP SEAL AND SLURRY SEAL	MILL AND THIN OVERLAY		PASS CR 5/16" SCRUB SFAL+ FLUSH COAT	C 10 /2" - DUMA/4 E"	C.I.K.(3) + KIIIMA(1.3)	C.I.R.(3 ) + RIMA(1.3 )	CHIP SEAL AND SLURRY SEAL	ARAM SYSTEM II				DACC CD 5/16" CCDIIB CEAL + CLICH COAT	Cuto cest and cuton cest	CHIP SEAL AND SLURKY SEAL	MILL AND THIN OVERLAY		ARAM SYSTEM II	ARAM SYSTEM II			SLURRY, REAS TYPE II			CHIDDY DEAC TYDE II	7 D (2") , DUMAN C")	C.I.K.(3 ) + KHMA(1.3 )		PASS QB	CHIP SEAL AND SLURRY SEAL	CHIP SEAL AND SLURRY SEAL	C.I.R.(3")+RHMA(1.5")+TruPav	MILL AND THIN OVERLAY	SLURRY SFAL	CECURAL SEAL	000000	PASS QB			C.I.R.(3") + RHMA(1.5")
Last M&R	08/01/2009	06/04/2013		09/12/2011	09/12/2011			08/01/2004	08/01/2005	08/01/2009	2002/10/00	00/01/2000	08/01/2006	11/28/2012			1100/11/00	00/13/3011	1102/21/60	00/01/2009	08/01/2006			08/01/2009	08/01/2009	08/01/2005	00/01/2007	06/01/2004		09/12/2011	08/01/2009	2002/20/20			09/12/2011	08/01/2004		09/12/2011	0000/10/80	00/01/2003	6007/10/00	09/12/2011	08/01/2009	STATE OF THE PARTY			00/12/2011	1102/21/60	09/12/2011	08/01/2004		08/01/2009	08/01/2009			06/04/2011	The second secon		06/04/2011	0000710700	00/01/2003	00000110000	08/01/2009	09/12/2011	09/12/2011	08/01/2007	08/01/2004	08/01/2006	2007/20/00	0000110100	08/01/2009			08/01/2009
Area (sf)	6,500	8,478	17.874	11.268	12 397	12.040	16.632	82.398	25.650	17 280	40.000	49,280	26,600	16,252	80,550	18,009	72 076	27 270	21,270	31//32	22,920	58,752	38,610	16,080	51.119	20 894	00000	19,500	24,752	17,850	16.800	20 560	000'07	14,850	8,602	6,820	17,871	27.064	61 110	54,413	20,45	11,484	173,082	22,992	2.040	62 640	27 896	10 150	19,138	8,216	8,280	25,194	27,510	31,212	25,992	3,525	6,150	6.600	16 200	30 356	20,230	050'60	15,700	22,444	19,220	34,160	83,538	37.260	28 560	24,477	27 000	37,882	15,939	57,750
Width	25	27	27	36	23	28	24	62	30	27	33	35	87	34	7.5	23	37	37		+7	/7	34	54	30	31	31	300	20	89	42	24	30	200	77	53	22	23	34	31	1	100	33	56	24	34	88	44	5	70	97	57	38	35	36	24	25	30	40	25	31	33	22	67	29	62	35	63	23	30	200	200	31	1	35
Length	260	314	662	313	539	430	693	1.329	855	640	1 540	040	950	478	1,074	783	1.948	0101	0000	1,323	1,960	1,728	715	536	1.649	674	653	750	364	425	200	050	200	6/2	374	310	111	962	1 640	243	240	348	6,657	826	09	1 080	634	300	30.5	310	345	663	786	867	958	141	205	165	648	920	01.0	0117	879	362	310	926	1,326	1.620	052	200	044	7777	693	1,650
Lanes	2	2	2	2	2	2	2	3	2	2	2 0	,	7	2	3	2	2	2	4 0	7	,	7	3	2	2	2		,	4	2	2	2	7	7	~	-	2	2	2	,	,	7	2	2	2	3	,		7	7	7	7	2	2	2	2	2	3	2	0	* "	4	7	2	m	2	3	2	,	4 6	7 .	7	2	2
Surface	A	A	A	V	A	V	A	0	0	A			0	4	4	A	A					V	A	٧	0	c		7	٧	٧	0	4		4	4	0	A	A	0	0		¥.	V	A	A	A					4	V	V	V	V	A	٧	A	A	0	,		9	A	V	0	0	A	4			¥ .	A	0
J.	æ	œ	J	U	æ	æ	A	A	æ	a		,	3	œ	o	æ	0		,	2	,	2	V	æ	V	~			U	υ	×	4		¥	×	V	×	æ	4			¥	×	A	æ	U	a		,	K C	,	×	ď	V	A	R	æ	A	~			, ,	×	9	U	٧	A	æ	4		× <	¥ (	×	A
End Location	CYPRESS AV	DAYTONA ST	MALLARD ST	MOROSE ST	LANSING RD	OSAGA DR	BROADWAY	MT VERNON ST	DAYTON DR	BUENA VISTA AV	CHATEAU WY	Copies Av	LTPRESS AV	SAN MIGUEL AV	E CITY LIMIT	GROVE ST	NEW JERSEY AV	MT VFRNON ST	MT VEDNON CT	Men Spoots Av	ALLE WAS CENTRAL AN	411 W/U CENIKAL AV	COLLEGE AV	SW CDS	1649' S/O MT VERNON ST	ENGLEWOOD DR	NEW JEDSEY AV	MEM JENSEL AV	CITRONELLA ST	SKYLINE DR	BERYL ST	F CITY I IMIT	CANTON DO	CANION DR	DREXEL DR	SAN ALTOS PL	CANTON DR	CENTRAL AV	CANTON DR	C CITY I IMIT	ALTON DO	ALIUN DR	NEW JERSEY AV	GROVE ST	DAVIDSON AV	SKYLINE DR	BUFNA VISTA AV	I FCTEP AV	DACTETC AV	PACIFIC AV	MASSACHUSELIS AV	CHURCH ST	BURNELL AV	BROADWAY	LEMON GROVE AV	WESTST	ELKHORN ST	FEDERAL BL	NEW JERSEY AV	MT VERNON ST	MACCACHIGETTE AV	DAVIDOOM AV	DAVIDSON AV	NORTH AV	BROADWAY	CYPRESS AV	SAN MIGUEL AV	GOLDEN AV	1222' F/O SWFFTWATER RD	BDOADWAY	CWESTWATED BY	SWEETWATER RD	CALVOCADO ST	MT VERNON ST
Beg Location	BUENA VISTA AV	PACIFIC AV	MT VERNON ST	SKYLINE DR	CANTON DR	W CDS	COLLEGE AV	SAN MIGUEL AV	611' N/O GLENCOE DR	NEW JERSEY AV	FEDFRAI AV	NEW JEDGEY AV	NEW JERSET AV	CEDRAL PL	GOLDEN AV	LEMON GROVE AV	MASSACHUSETTS AV	PALM ST	SAN MIGHEL AV	MACCACHICETTE AV	202' E/O MACABILLIO DO	793 E/U MACARITUR DR	BROADWAY	LINCOLN ST	MT VERNON ST	DAYTON DR	WEST AV	The state of the s	LEMON GROVE AV	ENGLEWOOD DR	MT VERNON ST	1222' E/O SWEETWATER RD	DAVION DO	CALIDIA DR	SKILINE UK	LEMON GROVE AV	DAYTONA DR	WESTVIEW PL	1649' S/O MT VERNON ST	CANTON DR	MAZED CT	MAZER 31	FISHER LN	LEMON GROVE AV	NW END	CITRONELLA ST	NEW JERSEY AV	NORTH AV	BROADWAY	DETE DE	BEIN PL	PACIFICAV	CENTRAL AV	N CITY LIMIT	GROVE ST	HARRIS ST	N CDS	S END	WEST ST	CYPRESS AV	TAVNIA ST	CAN MICHEL AV	Son Hoor A	LEMON GROVE WY	LESTER AV	MT VERNON ST	CENTRAL AV	WASHINGTON ST	E CITY LIMIT	NORTH AV	1222' F/O SWEETWATED BD	CANTON OR	CAN ION DR	1650' N/O CANTON DR
Section ID	0300	0300	0100	0400	0300	0100	0600EB	0200	0500	0200	0100	0400	0000	0100	0400	0200	0300	0200	0000	0300	0000	0500	0600WB	0100	0800SB	0300	0400	0010	0100	0300	0300	1400EB	0100	0000	0000	OSOONB	0100	0100	0900SB	1000SB	0100	0010	0100	0800EB	0100	0500	0100	0300	0200SR	0300	0000	00400	0000	010058	O/OOWB	0500	0100	0100NB	0300	070058	0200	0100	0000		0400		0400	0100	0100WB	0200	0200WR	0200	0300	0300NB
Street Name	ROOSEVELT AVENUE	WEST STREET	69TH STREET	ALTON DRIVE	DREXEL DRIVE	EPPICK COURT	FEDERAL BOULEVARD	MASSACHUSETTS AVENUE	NICHALS STREET	ROOSEVELT AVENUE	CENTRAL AVENUE	CENTRAL AVENUE	JAVATA DI ACE	DAIN CTOCCT	FALM SIREE!	NORTH AVENUE	SAN MIGUEL AVENUE	WASHINGTON STREET	BONITA STREET	CENTRAL AVENUE	FEDERAL BOLLEVARD	CEDERAL DOLLERADO	TEDERAL BUULEVARU	GOLDEN GROVE PLACE	LEMON GROVE AVENUE	NICHALS STREET	PACIFIC AVENUE	PAIM STREET	TALK SINE	ALION DRIVE	BONITA STREET	BROADWAY	EL ROY DRIVE	I ANSTING DOTAE	MACCACHICETTC AVENUE	MASSACHUSELLS AVENUE	DUPONI DRIVE	FLORINE ROAD	LEMON GROVE AVENUE	LEMON GROVE AVENUE	MOROSE STREET	POOSEVELT AVENUE	ACCOUNT AVENUE	BRUADWAY	DAVIDSON STREET EXTENSION	PALM STREET	CUYAMACA AVENUE	GROVE STREET	MASSACHUSETTS AVENUE	MT VERNON STREET	OI IVE STORET	OLIVE CTORET	MASSACHISETTS AVENUE	BOOADWAY	DROADWAT	DATIONA STREET	SIEGLE COURT	COLLEGE AVENUE	DAYTONA STREET	EMON GROVE AVENUE	SAN MIGUEL AVENUE	GRANGE STREET	GROVE STREET	GDOVE CTREET	CHOR COOK AND AND AND AND AND AND AND AND AND AND	LEMON GROVE AVENUE	MASSACHUSETTS AVENUE	ADAMS STREET	BROADWAY	OLIVE STREET	BROADWAY	GI ENCOF DRIVE	LEMON GROVE AVENUE	EMUN GROVE AVENUE
Street ID	ROOSAV	WESTST	69THST	ALTODR	DREXDR	EPPICT	FEDEBL	MASSAV	NICHST	ROOSAV	CENTAV	CENTAV		ı	LACTOR	NORTAV	SAMIAV	WASHST	BONIST	CENTAV		L	COCODI	GUGKPL	LEGRAV	NICHST	PACIAV	PAIM ST	10001	ALIODR	BONIST	BROADW	ELRODR	IANSDR	MASSAV	AVCOUNT	DUPUDK	FLORRD	LEGRAV	LEGRAV			T.	T	DAVSTE			GROVST			T	Т	T	MONON	T	Ī.	T				SAMIAV				T	T	J			OLIVST		T	T	7



Inspected	60	909	9	000	60	23	60	200	000	80	26	58	58	57	57	99	95	95	25	200	33	00	55	55	55	55	55	54	5.4	5		24	54	54	54	54	53	53	53	53	53	52	52	51	215	51	15	215	51	215	50	20	50	49	49	49	49	49	48	48	47	47	46	45	44	44	44	44	44
Inspected	8100/20/20	01/30/2018	01/30/2018	02/04/2018	07/04/2010	07/07/2010	0102/02/20	07/2/10/20	07/07/2010	02/20/2018	02/20/2018	02/08/2018	02/08/2018	02/06/2018	02/03/2018	02/01/2018	02/06/2018	02/20/2018	02/02/2010	0102/30/20	07/00/700	02/00/2018	02/01/2018	02/02/2018	02/01/2018	02/06/2018	02/06/2018	02/02/2018	8102/20/20	02/01/2010	02/01/2010	02/01/2018	02/03/2018	02/03/2018	02/03/2018	02/20/2018	02/04/2018	02/06/2018	02/03/2018	02/01/2018	02/03/2018	02/03/2018	02/01/2018	02/04/2018	02/03/2018	02/08/2018	02/00/2010	02/02/2018	02/02/2010	02/04/2018	02/04/2018	02/01/2018	02/06/2018	02/06/2018	02/04/2018	02/06/2018	02/03/2018	02/02/2018	02/06/2018	02/03/2018	02/04/2018	02/01/2018	02/02/2018	02/04/2018	02/04/2018	02/08/2018	02/04/2018	02/06/2018	02/06/2018
Last MSR Treatment	DASS OR FOG AND FLUSH COAT	באים לפינים אונים ורספון רספון						DACC CD CASE CORID CEAL CHICH COAT	PASS OR 3/10 SCROB SEAL+ FLUSH COAL	C.I.R.(3") + KHMA(1.5")	C.1.K.(3 )+KHMA(1.5 )+ITUPAV	MILL AND THIN OVERLAY		CHIP SEAL AND SLURRY SEAL		CHIP SEAL AND SLURRY SEAL	CHIP SEAL AND SLURRY SEAL	CHID SEAL AND STIRRY SEAL		Cuto Ceal And Cilibbo Ceal	CHIP SEAL AND SLUKKT SEAL	CHIP SEAL AND SLUKKY SEAL	SLURRY, REAS TYPE II	CHIP SEAL AND SLURRY SEAL	C.I.R.(3")+RHMA(1.5")+TruPav	SLURRY, REAS TYPE II OVER III	SLURRY, REAS TYPE II OVER III				C.I.R.(3 )+RIMA(1.3 )+IIUPAV						PASS OB	CHIP SEAL AND SLURRY SEAL					C T D (3") + DHMA(1 5")				C T D (3") + DHMA(1 5")	Citiving 1 Charts				C.I.R.(3")+RHMA(1.5")+TruPav						MILL AND THIN OVERLAY		SLURRY SEAL									
Last M&R	09/12/2011	03/15/5011					2000110100	00/17/2007	000/17/2000	08/01/2009	08/01/2007	08/01/2004		09/12/2011		09/12/2011	09/12/2011	09/12/2011	02/15/5011	**********	1102/21/60	09/12/2011	06/04/2011	09/12/2011	08/01/2007	09/13/2013	09/16/2013				09/01/500/						08/01/2009	09/12/2011					00/01/2009	2002/20/00			0000/10/80	20/27/2003				08/01/2007						08/01/2004		08/01/2006									
Area (sf)	23.436	20 514	24 472	27,4,47	29,073	66/1/	10,072	0,770	20,000	54,033	10,148	62,310	11,376	18,570	12,600	7.592	15.015	24 650	25,00	4,030	4,872	16,762	19,860	6,292	31,407	14,892	15,946	23.504	0 080	2007	31,407	12,768	144,774	60,075	67,712	098'6	20,559	8.040	30,927	20,184	79,618	12,660	50.468	30 306	10 500	37 882	57 750	15 372	24 000	10 306	18 018	50.468	16,898	36,788	12,240	12,342	11,154	60,486	5,895	25.256	0 330	11.532	8.844	7.755	22,202	15,903	13,440	7,815	30,199
>	27	36	30	35	67	200	200	2	24	3	43	62	36	30	36	26	21	34	200	500	53	34	30	22	59	34	34	96	40	2	67	4	63	27	64	34	33	30	30	58	77	30	1	36	1	31	+	1	37	36	33	31	34	34	36	34	22	34	15	22	30	31	33	33	34	31	24	15	23
3	868	280	644	1 105	1,193	141	200	767	066	1,743	730	1,005	316	619	350	292	215	725	200	263	100	493	299	286	1,083	438	469	904	222	122	1,003	304	2,298	2,225	1,058	290	623	268	793	969	1.034	422	1 638	1 346	350	1 222	1,650	549	735	746	546	1.628	497	1,082	340	363	203	1.779	393	1.148	311	372	268	235	653	513	260	521	1,313
e Lanes		10	4	7 6	4	1	1	2	1	7	2	3	3	2	2	2	2	1	,	4	7	7	2	2	2	2	2	2	1	4	7	2	3	2	3	2	2	2	1	2	-	, -	1	4	2 0	2	2 0	,	1	9 0	1	2	7	2	2	2	2	2	-	2	^	-	^	1	2	2	2	-	7
S	Type			< <	۲.	۲.			4		0	0	V	A	A	A	4				۷.	4	۷	٧	0	٧	A	٩			1	4	4	A	A	¥		A	ļ	٨	٩	4		-	1	1		-			-	L	-	A	4	-	A	0	۵	4	4	-	-			4	A	Н	۷
, L	٩	2 0	40	×	1	¥ .	٠.	× 0	*	× .	A	۷	V	0	A	~	0	0	-	4	× (	×	æ	æ	A	2	2	2		9	1	A	U	U	C	U	02	2	-	4	-	1	1		) 4	t	+	0	- 0	20	2	A	~	~	~	~	0	~			0	4	2	2	~	A	œ	æ	~
End Location	AMACIA DD	MT VEDRON ST	MI VERNON SI	PACIFIC AV	DAVENIKT SI	S CDS	LEMON GROVE WT	SAN MIGUEL AV	BUENA VISTA AV	CANTON DR	BROADWAY	CENTRAL AV	BROADWAY	ENGLEWOOD DR	KEMPF ST	DAYTONA ST	WASHINGTON ST	CTECLE OB	SIEGE ON	MAIN SI	ELKHOKN SI	ILDICA ST	S CDS	CAMERON DR	GOLDEN AV	ROY ST	ROY ST	CANTON DR	S CAND	3 END	CENTRAL AV	NORTH AV	GOLDEN AV	JAYNIA ST	MT VERNON ST	290' S/O BROADWAY	S CDS	FI KHORN ST	793' F/O MACABTHIIB DB	BROADWAY	ALTON DR	422' W/O COLLEGE AV	CAN MICHEL AV	DARTHOOD DB	CBOVE ST	1333' E/O CWEETWATED DO	1222 E/O SWEETWATER	TABLETON ST	TANKE ION 31	MATRICT	MT VERNON ST	CENTRAL AV	BLOSSOM HILL DR	MT VERNON ST	S CDS	GOLDEN AV	ALTON DR	S CITY LIMIT	ELDORA ST	VERNIER DR	SAN MIGHE AV	FCTFR AV	I A CORTA ST	F CDS	SAN MIGUEL AV	N CITY LIMIT	SAN PASQUAL ST	ALTON DR	E DORA ST
Box Location	200000	ZEMCO DR	DAVIDSON AV	BROADWAY	MALLARD ST	ROSEMARY LN	SWEETWATER RD	CYPRESS AV	W CDS	S CITY LIMIT	GOLDEN AV	PACIFIC AV	PACIFIC AV	ELDORA ST	GROVE ST	PACIFIC AV	MODOGE CT	DATE OF	DAIN DR	OLIVE ST	N CDS	ELKHORN ST	PACIFIC AV	DREXEL DR	CENTRAL AV	NCDS	N CDS	DAVION DE	Contract at	CENIKAL AV	GOLDEN AV	LESTER AV	SKYLINE DR	FEDERAL BL	PALM ST	BROADWAY	N CDS	N CDS	MACADITATIO DO	NO HTGON	MT VEDNON ST	COLLEGE AV	COLLEGE AV	DANGESTON CT	UAVENIRT SI	CWEETWATED BY	SWEELWAIER RU	CANION DR	CAMERON DR	CAN DACOUNT OF	N CDS	SAN MIGHEL AV	FI KHORN ST	LEMON GROVE AV	CENTRAL AV	W CDS	518' S/O MT VERNON ST	CANTON DR	GI ENCOF DR	ALTON DR	10A CT	BDOADWAY	DRIMERA ST	COBONA ST	N END	FEDERAL BL	BONITA ST	ELDORA ST	LAWFORD PL
Cartion In	0000	0200	0000	0300	0120	0100	0300WB	0500NB	0100	0100NB	0800NB	0300	0200NB	0200	OGODER	0300	0000	0000	0010	00/0	0100	0100	0300	0300	0700NB	0100	0100	0010	0010	0100	040058	1000NB	0300	0100	0200	0100	0100	0100	0000	DOODCA	0300	OCCOMB	GWOOCO	950050	0070	OSOOC .	130058	OZOONE	0010	0500	0010	OCOUR	0100	0300	0100	0400	0200	0100	0100	0250	0000	00000	0100	0100	0100	0200NB	0200	0100NB	0100
The state of the s		LINCOLN PLACE	MAIN STREET	OLIVE STREET	69TH STREET	BETH PLACE	BROADWAY	LEMON GROVE AVENUE	DAVIDSON AVENUE	LEMON GROVE AVENUE			MASSACHUSETTS AVENUE	Τ	T	ALCORO CTREET	T	T	1		ALAN COURT	DAIN DRIVE	HARRIS STREET	Г	Г	Ť	T	T	T		LEMON GROVE AVENUE	Г	Г	Γ	T	1	T	T	T	LENCHAL BOOLEANED	T	T	T	T	T	T	T	T	T		-	EDDING DRIVE	Н	CVBDECS AVENUE	Т	T	T WASHINGTON STREET	T	T	T	I	T	T	T	IDA SIREEI		Т		T NOBLE STREET
Section of the least	or issue	LINCPL	MAINST	OLIVST	69THST	BETHPL	BROADW	LEGRAV	DAVIAV	LEGRAV	LEGRAV	MASSAV	MASSAV	ALTONO	ALIOUR	DROADW	ALFUSI	ALTODK	ELKHST	PACIAV	ALANCT	DAINDR	HARRST	LANSDR	LEGRAV	WICHOIN	LEMOLIN	MEADLN	COLFUR	FIRDEP	LEGRAV	LEGRAV	PALMST	SAMIAV	SKYLDR	WACHET	MASHS	COSIC	DAINCI	renegi	LEGRAY	SKYLDR	FEDEBL	LEGRA	1SH169	BROAD	BROADW	LEGRAV	OSAGDR	OSAGDR	SAPASI	EDDID	LEGRAY	STEGUR	A CHANGE	DOVETO	MACUC	WASHS	WAIWKD	ALIODR	WASHSI	COROS	LEGKAV	CALEN	IDASIK	COLLAV	ELPRAV	GLEND	NOBLST



ш	ĺ
U	
ラ	
911	
	•

Inspected	44	43	43	43	43	42	41	41	41	41	41	41	41	40		0	90	33	39	39	38	38	38	38	38	37	37	32	15	37	36	36	36	36	36	36	35	35	35	25	20	35	35	34	34	34	33	33	33	32	31	31	31	30	30	30	30	20	67	97	87	28	28	28	28	27	27	27	37	26	
Inspected	02/06/2018	02/06/2018	01/30/2018	01/30/2018	02/06/2018	02/06/2018	02/04/2018	02/06/2018	02/04/2018	02/02/2018	02/03/2018	02/02/2018	02/03/2018	02/03/2018	03/06/3010	0102/20/20	02/07/2018	02/07/2018	02/01/2018	02/03/2018	02/08/2018	02/04/2018	02/07/2018	02/02/2018	02/20/2018	02/06/2018	02/02/2018	02/02/2018	02/01/2018	02/04/2018	02/06/2018	02/20/2018	02/05/2018	02/04/2018	02/04/2018	01/30/2018	02/04/2018	02/08/2018	02/06/2018	02/00/2010	02/07/2010	02/01/2018	02/04/2018	02/03/2018	01/30/2018	02/06/2018	02/06/2018	02/06/2018	02/06/2018	01/30/2018	02/06/2018	02/06/2018	02/06/2018	02/01/2018	02/04/2018	02/04/2018	02/06/2018	02/00/2018	02/03/2018	01/30/2018	02/00/2018	02/06/2018	02/06/2018	02/08/2018	02/03/2018	02/02/2018	02/04/2018	02/04/2018	02/06/2018	02/07/2018	
Last M&R Treatment							SLURRY, REAS TYPE II		SLURRY, REAS TYPE II													SLURRY, REAS TYPE II										PASS QB FOG AND FLUSH COAT																																							
Last M&R	Date						11/28/2012		11/28/2012													11/28/2012										09/12/2011																																					İ	Ī	
Area (sf)	14 256	8.547	23,458	49,252	10,395	12,870	13,056	31,152	20,774	14,366	47,928	5,500	127.100	40.209	12 205	11.012	00 4 70	20,470	006,84	309,040	52,544	16,898	12,194	14,100	6,016	9,800	8,876	16 920	10,920	12,636	12,957	24,472	19,569	24,072	15,950	11,836	34.020	15.903	18 183	62,610	0.000	9,204	27,772	32,907	35,187	14,382	22,104	18,340	19,020	29,760	40,066	68,574	23,880	25,245	25.398	17 170	7.590	26.520	12 100	37 950	37,800	18,648	16,416	25,143	110,236	21,252	22,704	48.468	096.76	27,420	
=	33	33	37	28	27	33	34	33			24		62	39	33	33	200	25	†	1	1	1	56	20	32	40	14	40	250	97	717	38	33	34	25	22	28	31	20	30	36	07	76	37	100	34	36	1	30	32	23	33	30	33	34	t	30	+	t	+	†	+	38	56	62			1	t	30	
Length	432	259	634	1,759	385	390	384	944	611	653	1,997	250	2.050	1.031	385	364	200	305	1,790	97/1/	1,642	497	469	705	188	245	634	423	400	480	617	644	593	708	638	538	1.215	513	627	2 087	354	934	000	160	156	423	614	655	634	930	1,742	2,078	967	765	747	505	253	884	EEA	1 263	707'1	111	432	867	1,778	644	889	1 731	1.580	914	
Lanes	2	2	2	2	2	2	2	2	2	1	2	2	3	2	2		2 6	,	,	7	7	2	2	1	1	2	1	2	4 0	7	7	2	2	2	2	2	2	2	1	2	,	7	,	7	7	7	7	2	2	2	2	2	2	2	2	1	2	-	4 0	,	,,	7	2	2	3	2	2	2	3	2	
Surface	٧	A	4	A	A	A	٧	V	٨	A	A	A	A	A	V					V.	A	A	A	V	A	٧	٧	A		۷.	A	A	A	A	A	A	A	4	A	4				ξ.	۷.	4	4	V	A	A	V	A	٧	A	A	A	A	A				۷.	4	A	A	0	4	A	A	A	
7	α	œ	œ	æ	В	æ	×	æ	æ	œ	R	R	J	A	a			,	,	٥.	<	×	æ	×	U	0	æ	c	0	2 0	ر	×	æ	æ	ж	æ	æ	V	a	9	0	2 0		<	× 0	×	¥	æ	×	×	æ	R	æ	R	æ	8	æ	a	0	4 0	2	,	æ	٧	C	æ	æ	æ	α	æ	
End Location	BERRY ST	WASHINGTON ST	BROADWAY	S CDS	MT VERNON ST	S CDS	JAYNA PL	RUSSAN LN	E CDS	HUGHES ST	SAN MIGUEL AV	CITRUS ST	CANTON DR	KEMPF ST	MASSACHIISETTS AV	CKVITNE DO	EI BOY DB	SEVI THE DB	COLDEN AV	GOLDEN AV	NORTH AV	TWEED ST	S CDS	JAMACHA RD	188' N/O GOLDEN AV	S END	ROOSEVELT AV	E END	NEW JEDSEN AV	NEW JERSET AV	DEBCO DK	BROADWAY	MASSACHUSETTS AV	MERCURY DR	BUENA VISTA AV	DAVIDSON AV	EL PRADO AV	FEDERAL BL	DARTMOOR DR	CANTON DR	OI IVE ST	CAN DACOUAL CT	WACHINGTON CT	MASHINGTON ST	531 S/U BRUADWAT	E CDS	MAZEK SI	WASHINGTON ST	SAN PASQUAL ST	246' W/F BUENA VISTA AV	NE CDS	69TH ST	CAMELOT CT	HAVEN DR	SAN MIGUEL AV	S CDS	CMO DE LAS PALMAS	GROVE ST	FI DRADO AV	GI FNCOF DB	WASUINGTON ST	WASHINGTON ST	MASSACHUSETTS AV	N CITY LIMIT	CARLISLE DR	S CDS	SAN PASQUAL ST	BONITA ST	CAMINO DE LAS PALMAS	ENGLEWOOD DR	
Beg Location	N CDS	CINDERELLA ST	NORTH AV	MT VERNON ST	N END	N CDS	W CDS	LERMA'S CT	W CDS	CALVOCADO ST	SW CITY LIMIT	VISTA AV	ALTON DR	WASHINGTON ST	CALLE ENTRE	W CDS	151' S/O NICHAIS ST	CANTON OP	DEBCO DE	DEBCO UK	MASSACHUSELIS AV	SAN MIGUEL AV	LANSING DR	ZEMCO DR	GOLDEN AV	MOUNT VERNON ST	CENTRAL AV	SCHOOL LN	W FND	WASHINGTON CT	WASHINGLON SI	NORTH AV	CALLE ENTRE	W CDS	NEW JERSEY AV	SAN MIGUEL AV	BERYL ST	N CITY LIMIT	69TH ST	ALTON DR	CYPRESS AV	MCKNIGHT OD	I FMON GBOVE WY	BOOMENA	DEPOTO DE	DEBCO UK	MI VERNON SI	W CDS	CAMELOT CT	WEST ST	GOLDEN AV	N CDS	MT VERNON ST	PALM ST	FISHER LN	N CDS	W CDS	LEMON GROVE AV	BONITA ST	FL DORA ST	THE PARK WAY	CAN DACOUAL CT	SAN PASQUAL ST	BROADWAY	CANTON DR	GOLDEN AV	N CDS	MT VERNON ST	BLOSSOM LN	ENSENEDA ST	
Section ID	0100	0100	0100	0800	0100	0100	0100	0200	0100	0400	0100	0100	0400	0500WB	0100	0100	0400	0100	1200	140044	DANOOTI COLO	0300	0300	0090	0500	0100	0100	0100	0100	0000	0000	0100	0100	0100	0500	0090	0400	010058	0100	0100	0300	0100	0400WB	0300	0100	0100	0100	0100	0300	0400	0100	0100	0200	0100	0100	0100	0100	0100	0100	0100	0400	0400	0100	0100NB	0200	0100	0100	0100			
ID Street Name		PL CINDERELLA PLACE		Т	T	T	I	T	T	T	T				IT PRIMERA STREET	Г	Г	Г		T	Τ	T	T	T		T		./.		Г	Τ	T	T	T			T BONITA STREET	V COLLEGE AVENUE		R ENGLEWOOD DRIVE			Г	Г		Γ	L	T MC WITCHT STREET	1	-1	Т	I	T	T		F PERGL STREET			Г	FAIRHAVEN STREET	Γ	Т	T	T	Т	1	П	- 1		BARTON DRIVE	
Street ID	RUSSLN	CINDP	CITUST	MAIN	MCKNST	CINDWY	AMBEPL	DERKS	CEUK	SECRET	MACKI	PACIAV	SKYLDR	BROADW	PRIMST	SANFE	DAYTD	LANSDR	MTVEST	REGADA	CODOC	S COLON	CIEMDD	SECTION	WASHS	BEKLO	FISHLN	LEMREC	MADIAV	ALTODR	HADDC	TANKE	LACOSI	LEWOLN	MADIAV	MAINST	BONIST	COLLAV	DAVEST	ENGLDR	MADIAV	SAPAS	BROADW	MAINST	ROBBWY	DIFOST	1FFFCT	MCVNC	MCANS	COANCE	CRANS	DAKIDK	MCKNS	CKESUK	GLEBRD	PERGS	CALSU	LESTST	BERYST	FAIHST	LINCST	MADES	MASSAL	MASSAM	SKYLUN	ACACSI	BERRCT	ELPRAV	ILDIST	BARTDE	



ENGLEWOOD DR BARTON DR
LINCOLN ST PALM ST
LINCOLN PL GLENCOE DR
LEGE AV C
COLUMBUS PL BROADWAY
DELKY SI
DERKT 31
WOODBOW AV
W CITY I MIT
FTTS AV
CENTON: AV
VERNIER OR
EL KOT DR
RAMON ST 69TH ST
NW END SAN PASQUAL ST
38
BIDNET AV
W CDS
STA AV
CANTON DR TAFT ST
MT VERNON ST LERMA'S CT
SEY AV
ATON DR ELDORA ST
/
4Y
KEMPF ST WASHINGTON S
THARBIS ST
SAN MISUEL AV
BRUADWAT
AAV
CYPRESS AV OLIVE ST
DARRYL ST LINCOLN ST
7 47
LEMON GROVE WY SWEETWATER RD
DEVILLE DR S CITY
AV
N. O.
DIN
PALM AV
BROADWAY CENTRAL AV



# **Appendix C**

Preventive Maintenance and Rehabilitation (M&R) Decision Tree



# Maintenance and Rehabilitation Decision Tree

This report presents the current maintenance and rehabilitation (M&R) decision tree that exists in the database. The decision tree forms the basis for all of the budgetary computations that are included in this volume. **Changes to the decision tree will make the results in the budget reports invalid.** All pavement treatment unit costs relevant to the street types in the database were updated.

The decision tree lists the treatments and costs selected for preventive maintenance and rehabilitation activities. Each line represents a specific combination of functional classification and surface type.

The preventive maintenance portion of the report is identified as Condition Category I - Good. All preventive maintenance treatment listings are assigned only to sections in Condition Category I where the PCI is in between 70 to 90. Street sections with PCI values less than 70 are assigned to treatments listed in Categories II through V.

In the preventive maintenance category (PCI  $\geq$  70), a time sequence is used to identify the appropriate treatment and cost. Each preventive maintenance treatment description consists of three parts: 1) a CRACK treatment, 2) a SURFACE treatment, and 3) a RESTORATION treatment. These three parts allow the user to specify one of three different preventive maintenance treatments depending on the prior maintenance history of the section.

- 1. The CRACK treatment part can be used to specify the most frequent type of preventive maintenance activity planned (typically crack seals).
- 2. The SURFACE treatment part can be used to specify more extensive and less frequent preventive maintenance activities, such as chip seals or slurry seals. For example, a crack seal can be specified on a 3-year cycle with a slurry seal specified after seven years.
- 3. The RESTORATION part can be used to specify a surface restoration treatment (such as an overlay) to be performed after a specified number of surface treatments. For example, after three successive slurry seals, an overlay can be specified instead of another slurry seal.

Rehabilitation treatments are assigned to sections in Condition Categories II through V. Each line is defined by a specific combination of functional classification, surface type, and condition category.





COLUMN	DESCRIPTION
<b>Functional Class</b>	Functional Classification identifying the branch number.
Surface	Surface Type identifying the branch number. Surface Type (AC = AC Pavement, AC/AC = AC Overlay of AC Pavement, AC/PCC = AC Overlay of PCC Pavement, PCC = PCC Pavement, ST = Surface treatment over gravel base/subgrade).
Condition Category	Condition Category (I through V).
Treatment Type	First Row (Crack Treatment) indicates localized treatment (e.g. crack sealing). Second Row (Surface Treatment) indicates surface treatment (e.g. microsurfacing). Third Row (Restoration Treatment) indicates surface restoration (e.g. overlay).
Treatment	Name of treatments from the "Treatment Descriptions" report.
Cost/SqYd, except Seal Cracks in LF	Average unit cost per square yard for each treatment except for "SEAL CRACKS" which is cost per linear feet.
Yrs. Between Crack Seals	First Row - number of years between successive treatment applications specified in the first row (i.e. CRACK treatment).
Yrs. Between Surface Seals	Second Row - number of years between successive treatment applications specified in the second row (i.e. SURFACE treatment).
# of Surface Seals before Overlay	Number of times that the treatment application in the second row (i.e. SURFACE treatment) will be performed prior to performing the treatment application in the third row.

Treatments highlighted in yellow indicated that a specific functional class and surface combination does not exist within the City (i.e. an AC overlay of PCC pavement arterial street, a surface-treated collector street, etc.). Therefore, treatments for these functional class and surface combination will be "Do Nothing".

Note that the treatments assigned to each section should not be blindly followed in preparing a street maintenance program. Engineering judgment and project level analysis should be applied to ensure that the treatment is appropriate and cost effective for the section.



# City of Lemon Grove

# **Decision Tree**

Printed: 03/15/2018

# of Surface Seals before Overlay			66							66							66							100				
# o																												
Yrs Between Surface Seals		7							7							6							66					
Yrs Between Crack Seals	66							66							66							8						
Cost/Sq Yd, except Seal Cracks in LF:	\$0.00	\$2.30	\$0.00	\$12.00	\$19.55	\$28.50	\$86.25	\$0.00	\$2.30	\$0.00	\$12.00	\$19.55	\$28.50	\$86.25	\$0.00	\$0.00	\$0.00	\$0.00	\$0.00	\$0.00	\$0.00	\$0.00	\$0.00	\$0.00	\$0.00	\$0.00	\$0.00	\$0.00
Treatment	DO NOTHING	SLURRY SEAL	DO NOTHING	CRACK SEAL+(2") OL	HMA(2")+DIGOUTS	MILL(2")+HMA(2") OL+DIGOUTS	RECONSTRUCT STRUCTURE (AC)	DO NOTHING	SLURRY SEAL	DO NOTHING	CRACK SEAL+(2") OL	HMA(2")+DIGOUTS	MILL(2")+HMA(2") OL+DIGOUTS	RECONSTRUCT STRUCTURE (AC)	DO NOTHING	DO NOTHING	DO NOTHING	DO NOTHING	DO NOTHING	DO NOTHING	DO NOTHING	DO NOTHING	DO NOTHING	DO NOTHING	DO NOTHING	DO NOTHING	DO NOTHING	DO NOTHING
Treatment Type	Crack Treatment	Surface Treatment	Restoration Treatment					Crack Treatment	Surface Treatment	Restoration Treatment					Crack Treatment	Surface Treatment	Restoration Treatment					Crack Treatment	Surface Treatment	Restoration Treatment				
Condition Category	I- Good			II - Fair, Non-Load Related	III - Fair, Load Related	IV - Poor	V - Very Poor	I - Good			II - Fair, Non-Load Related	III - Fair, Load Related	IV - Poor	V - Very Poor	I - Good			II - Fair, Non-Load Related	III - Fair, Load Related	IV - Poor	V - Very Poor	I- Good			II - Fair, Non-Load Related	III - Fair, Load Related	IV - Poor	V - Very Poor
Surface	AC							ACIAC						50	AC/PCC			<del></del>	-	a=0 :		PCC			_	_	_	
Functional Class	Arterial																											

Functional Class and Surface combination not used

MTC StreetSaver

# **Decision Tree**

Printed: 03/15/2018

# of Surface Seals before Overlay			က							66							3							100				
Yrs Between # o Surface Seals		7		7					7		7					7							66					
Yrs Between Crack Seals	66							66							66							<b>o</b>						
Cost/Sq Yd, except Seal Cracks in LF:	\$0.00	\$2.20	\$0.00	\$2.20	\$19.00	\$25.75	\$83.00	\$0.00	\$2.20	\$0.00	\$2.20	\$19.00	\$25.75	\$83.00	\$0.00	\$0.00	\$0.00	\$0.00	\$0.00	\$0.00	\$0.00	\$0.00	\$0.00	\$0.00	\$1.00	\$25.00	\$45.00	\$90.00
Treatment	DO NOTHING	SLURRY SEAL	DO NOTHING	SLURRY SEAL	HMA(2")+DIGOUTS	MILL(1.5")+HMA(2")+DIGOUTS	RECONSTRUCT STRUCTURE (AC)	DO NOTHING	SLURRY SEAL	DO NOTHING	SLURRY SEAL	HMA(2")+DIGOUTS	MILL(1.5")+HMA(2")+DIGOUTS	RECONSTRUCT STRUCTURE (AC)	DO NOTHING	DO NOTHING	DO NOTHING	DO NOTHING	DO NOTHING	DO NOTHING	DO NOTHING	DO NOTHING	DO NOTHING	DO NOTHING	SEAL CRACKS	DEEP PATCH	DEEP PATCH	RECONSTRUCT STRUCTURE (PCC)
Treatment Type	Crack Treatment	Surface Treatment	Restoration Treatment					Crack Treatment	Surface Treatment	Restoration Treatment					Crack Treatment	Surface Treatment	Restoration Treatment					Crack Treatment	Surface Treatment	Restoration Treatment				
Condition Category	I- Good			II - Fair, Non-Load Related	III - Fair, Load Related	IV - Poor	V - Very Poor	I- Good			II - Fair, Non-Load Related	III - Fair, Load Related	IV - Poor	V - Very Poor	I - Good			II - Fair, Non-Load Related	III - Fair, Load Related	IV - Poor	V - Very Poor	I- Good			II - Fair, Non-Load Related	III - Fair, Load Related	IV - Poor	V - Very Poor
Surface	AC							AC/AC							AC/PCC							PCC						
Functional Class	Collector																											

Functional Class and Surface combination not used

MTC StreetSaver

# **Decision Tree**

Printed: 03/15/2018

# of Surface als Seals before Overlay		2	က						7	3	44					8	66						66	100				
Yrs Between Surface Seals																												
Yrs Between Crack Seals	66							66							66							4						
Cost/Sq Yd, except Seal Cracks in LF:	\$0.00	\$2.20	\$0.00	\$2.20	\$18.25	\$21.00	\$53.25	\$0.00	\$2.20	\$0.00	\$2.20	\$18.25	\$21.00	\$53.25	\$0.00	\$0.00	\$0.00	\$0.00	\$0.00	\$0.00	\$0.00	\$0.00	\$0.00	\$0.00	\$1.00	\$25.00	\$45.00	\$90.00
Treatment	DO NOTHING	SLURRY SEAL	DO NOTHING	SLURRY SEAL	HMA(2")+DIGOUTS	MILL(1.5")+HMA(2")+DIGOUTS	RECONSTRUCT STRUCTURE (AC)	DO NOTHING	SLURRY SEAL	DO NOTHING	SLURRY SEAL	HMA(2")+DIGOUTS	MILL(1.5")+HMA(2")+DIGOUTS	RECONSTRUCT STRUCTURE (AC)	DO NOTHING	DO NOTHING	DO NOTHING	DO NOTHING	DO NOTHING	DO NOTHING	DO NOTHING	DO NOTHING	DO NOTHING	DO NOTHING	SEAL CRACKS	DEEP PATCH	DEEP PATCH	RECONSTRUCT STRUCTURE (PCC)
Treatment Type	Crack Treatment	Surface Treatment	Restoration Treatment					Crack Treatment	Surface Treatment	Restoration Treatment					Crack Treatment	Surface Treatment	Restoration Treatment					Crack Treatment	Surface Treatment	Restoration Treatment				
Condition Category	I- Good	٠		II - Fair, Non-Load Related	III - Fair, Load Related	IV - Poor	V - Very Poor	I- Good			II - Fair, Non-Load Related	III - Fair, Load Related	IV - Poor	V - Very Poor	1: Good			II - Fair, Non-Load Related	III - Fair, Load Related	IV - Poor	V - Very Poor	I - Good			II - Fair, Non-Load Related	III - Fair, Load Related	IV - Poor	V - Very Poor
Surface	AC							AC/AC							AC/PCC I = Good							PCC						
Functional Class	Residential/Local																											

Functional Class and Surface combination not used

MTC StreetSaver

Critorin

Functional Class

Other

# Decision Tree

Printed: 03/15/2018

# of Surface Seals before	Overlay			66							3							8							100				
	Surrace Seals		8							80							80							66					
	Crack seals	66							4							4							6						
Cost/Sq Yd, except Seal	Cracks in LF:	\$0.00	\$0.00	\$0.00	\$0.00	\$3.25	\$13.75	\$53.25	\$0.00	\$0.00	\$0.00	\$0.00	\$0.00	\$0.00	\$0.00	\$0.00	\$0.00	\$0.00	\$0.00	\$0.00	\$0.00	\$0.00	\$0.00	\$0.00	\$0.00	\$0.00	\$0.00	\$0.00	\$0.00
Treatment		DO NOTHING	DO NOTHING	DO NOTHING	DO NOTHING	CRACK SEAL + DIGOUTS	CRACK SEAL+HMA(1.5") OL	RECONSTRUCT STRUCTURE (AC)	DO NOTHING	DO NOTHING	DO NOTHING	DO NOTHING	DO NOTHING	DO NOTHING	DO NOTHING	DO NOTHING	DO NOTHING	DO NOTHING	DO NOTHING	DO NOTHING	DO NOTHING	DO NOTHING	DO NOTHING	DO NOTHING	DO NOTHING	DO NOTHING	DO NOTHING	DO NOTHING	DO NOTHING
Treatment Type		Crack Treatment	Surface Treatment	Restoration Treatment					Crack Treatment	Surface Treatment	Restoration Treatment					Crack Treatment	Surface Treatment	Restoration Treatment					Crack Treatment	Surface Treatment	Restoration Treatment			₩	
Condition Category		I - Good			II - Fair, Non-Load Related	III - Fair, Load Related	IV - Poor	V - Very Poor	I - Good			II - Fair, Non-Load Related	III - Fair, Load Related	IV - Poor	V - Very Poor	I- Good			II - Fair, Non-Load Related	III - Fair, Load Related	IV - Poor	V - Very Poor	I - Good			II - Fair, Non-Load Related	III - Fair, Load Related	IV - Poor	V - Very Poor
Surface		AC							AC/AC							AC/PCC							PCC						

Functional Class and Surface combination not used

MTC StreetSaver



# **Appendix D**

**Budget Needs** 

**Projected PCI/Cost Summary** 

# Needs - Projected PCI/Cost Summary



Inflation Rate =

3.00 %

Printed: 03/26/2018

Year	PCI Treated	PCI Untreated	PM Cost	Rehab Cost	Cost
2018	79	59	\$530,981	\$18,213,497	\$18,744,478
2019	81	56	\$134,186	\$5,022,286	\$5,156,472
2020	81	53	\$143,929	\$2,908,617	\$3,052,546
2021	85	50	\$42,600	\$8,025,237	\$8,067,837
2022	85	48	\$27,993	\$1,955,323	\$1,983,316
		% PM	PM Total Cost	Rehab Total Cost	Total Cost
		2.38%	\$879,689	\$36,124,960	\$37,004,649



# **Appendix E**

# Scenario 1-4

- I. Cost Summary
- II. Network Condition Summary

# Scenarios - Cost Summary



Interest: 3.00%

Inflation: 3.00%

Printed: 03/26/2018

Scenario: Scenario 1 City's Funding

Year	РМ	Budget	Ref	nabilitation		Preventative Maintenance	Surplus PM	Deferred		Stop Gap
2018	50%	\$282,000	н	\$137,180	Non-	\$144,625	\$0	\$18,462,605	Funded	\$0
2010			Ш	\$0	Project				Unmet	\$207,840
			IV	\$0	Project	\$0				
			V	\$0						
			Total	\$137,180						
		Pr	oject	\$0						
2019	50%	\$282,000	11	\$113,973	Non-	\$149,395	\$0	\$22,982,291	Funded	\$0
			Ш	\$18,383	Project				Unmet	\$52,39
			IV	\$0	Project	\$0				
			V	\$0						
			Total	\$132,356						
		Pr	roject	\$0						
2020	50%	\$282,000	11	\$96,629	Non-	\$142,846	\$0	\$25,885,880	Funded	\$0
			Ш	\$15,717	Project				Unmet	\$32,66
			IV	\$26,779	Project	\$0				
			V	\$0						
			Total	\$139,125						
		Pr	roject	\$0						
1021	50%	\$282,000	11	\$0	Non-	\$147,164	\$0	\$32,776,940	Funded	\$0
			Ш	\$114,221	Project				Unmet	\$82,459
			IV	\$20,500	Project	\$0				
			V	\$0						
			Total	\$134,721						
		Pi	roject	\$0						
2022	50%	\$282,000	Ш	\$22,176	Non-	\$146,676	\$0	\$34,375,153	Funded	\$0
			- 111	\$0	Project				Unmet	\$21,95
			IV	\$111,939	Project	\$0				
			V	\$0						
			Total	\$134,115						
		Р	roject	\$0						
	Summ	201						S 52		
	Summa			the accuse			Funded		Jnmet	
	Functional	Class		Rehabi	3133374354	Prev. Maint.			p Gap	
	Arterial			\$3	347,203	\$131,036			51,827	
	Collector			\$1	121,160	\$297,480			25,897	
	Other			3	\$14,718	\$0	\$0	) \$	\$2,606	

\$302,190

\$730,706

\$0

\$0

\$216,972

\$397,301

Residential/Local

Grand Total:

\$194,416

\$677,497

2022

## Scenarios - Network Condition Summary

Interest: 3%

3.48

Inflation: 3%

6.97

Printed: 03/26/2018

Scenario: Scenario 1 City's Funding

Year	Dudget	DM	V	Б	511		52	
rear	Budget	PM	Year	Bud	get PM	Year	Budget	PM
2018	\$282,000	50%	2020	\$282,	,000 50%	2022	\$282,000	50%
2019	\$282,000	50%	2021	\$282,	.000 50%			
Project	ed Network Av	erage	PCI by year					
Year	Never Trea	1000	With Selected T	rootmont	Treate	77	reated	
	INCVCI II CO		With Selected 1		Centerline Mile	s Lane	Miles	
2018		59		59	6.6	2	14.22	
2019		56		57	5.7	3	12.17	
2020		53		55	4.1	2	8.42	
2021		50		53	3.5	0	7.07	

51

## Percent Network Area by Functional Class and Condition Category

## Condition in base year 2018, prior to applying treatments.

48

Condition	Arterial	Collector	Res/Loc	Other	Total
I	5.7%	12.2%	23.9%	0.6%	42.4%
II / III	7.0%	6.2%	6.0%	0.1%	19.2%
IV	2.8%	5.7%	12.6%	0.2%	21.3%
V	1.2%	4.8%	11.1%	0.0%	17.1%
Total	16.7%	28.8%	53.6%	0.9%	100.0%

## Condition in year 2018 after schedulable treatments applied.

Condition	Arterial	Collector	Res/Loc	Other	Total
1	5.7%	13.0%	27.3%	0.6%	46.7%
II / III	6.9%	5.3%	2.6%	0.1%	14.9%
IV	2.8%	5.7%	12.6%	0.2%	21.3%
V	1.2%	4.8%	11.1%	0.0%	17.1%
Total	16.7%	28.8%	53.6%	0.9%	100.0%

## Condition in year 2022 after schedulable treatments applied.

Condition	Arterial	Collector	Res/Loc	Other	Total
I.	5.6%	11.1%	27.1%	0.7%	44.6%
II / III	3.7%	2.6%	1.3%	0.0%	7.6%
IV	4.8%	5.3%	6.9%	0.0%	17.0%
V	2.6%	9.9%	18.3%	0.2%	30.9%
Total	16.7%	28.8%	53.6%	0.9%	100.0%

## Scenarios - Cost Summary



Interest: 3.00%

Inflation: 3.00%

Printed: 03/26/2018

Scenario: Scenario 2 City's Funding w/SB1

Year	PM	Budget	Re	ehabilitation		Preventative Maintenance	Surplus PM	Deferred		Stop Gap
2018	50%	\$476,000	11	\$203,972	Non-	\$239,269	\$0	\$18,268,512	Funded	\$0
			Ш	\$32,662	Project				Unmet	\$206,160
			IV	\$0	Project	\$0				
			V	\$0						
		1	otal	\$236,634						
		Pro	oject	\$0						
2019	50%	\$532,000	11	\$98,201	Non-	\$268,520	\$0	\$22,532,382	Funded	\$0
			Ш	\$165,041	Project				Unmet	\$52,100
			IV	\$0	Project	\$0				
			٧	\$0						
		1	Total	\$263,242						
		Pro	oject	\$0						
2020	30%	\$682,000	Н	\$42,013	Non-	\$205,701	\$0	\$25,147,433	Funded	\$0
			Ш	\$361,128	Project				Unmet	\$32,776
			IV	\$73,089	Project	\$0				
			V	\$0						
			Total	\$476,230						
		Pro	oject	\$0						
2021	20%	\$732,000	11	\$0	Non-	\$148,959	\$0	\$31,682,527	Funded	\$0
			Ш	\$316,923	Project				Unmet	\$82,459
			IV	\$264,515	Project	\$0				
			V	\$0						
			Total	\$581,438						
		Pro	oject	\$0			1			
2022	5%	\$782,000	II	\$22,176	Non-	\$34,445	\$4,655	\$33,260,813	Funded	\$0
			Ш	\$0	Project				Unmet	\$21,783
			IV	\$719,676	Project	\$0				
			V	\$0						
			Total	\$741,852						
		Pro	oject	\$0						
	Summo	r.,								
	Summa					Down Maint	Funde		Jnmet Con	
	Functional (	Class		Rehabi		Prev. Maint \$129,154			o Gap 50,593	
	Arterial				394,794				24,992	
	Collector				20,700	\$289,045			2,606	
	Other				514,718	\$470.000				
	Residential/I	Local		\$2	269,184	\$478,695	\$		17,087	
	Grand Total	l:		\$2,2	299,396	\$896,894	4 \$	0 \$39	95,277	

## Scenarios - Network Condition Summary

Interest: 3%

Inflation: 3%

Printed: 03/26/2018

Scenario: Scenario 2 City's Funding w/SB1

Year	Budget	РМ	Year	Bud	get PM	Year	Budget	PM
2018	\$476,000	50%	2020	\$682,	000 30%	2022	\$782,000	5%
2019	\$532,000	50%	2021	\$732,	000 20%			
Projecte Year	ed Network Avera Never Treated	-	PCI by year With Selected	Treatment	Treated Centerline Miles		reated Miles	
2018	59			60	9.15	Lane	19.87	
2019	56			58	8.93		18.18	
2020	53			56	6.16		12.38	
2021	50			55	4.08		8.47	
2022	48			53	2.18			

## Percent Network Area by Functional Class and Condition Category

## Condition in base year 2018, prior to applying treatments.

Condition	Arterial	Collector	Res/Loc	Other	Total
1	5.7%	12.2%	23.9%	0.6%	42.4%
II / III	7.0%	6.2%	6.0%	0.1%	19.2%
IV	2.8%	5.7%	12.6%	0.2%	21.3%
V	1.2%	4.8%	11.1%	0.0%	17.1%
Total	16.7%	28.8%	53.6%	0.9%	100.0%

## Condition in year 2018 after schedulable treatments applied.

Condition	Arterial	Collector	Res/Loc	Other	Total
I	6.2%	13.5%	27.3%	0.6%	47.6%
II / III	6.5%	4.8%	2.6%	0.1%	14.0%
IV	2.8%	5.7%	12.6%	0.2%	21.3%
V	1.2%	4.8%	11.1%	0.0%	17.1%
Total	16.7%	28.8%	53.6%	0.9%	100.0%

## Condition in year 2022 after schedulable treatments applied.

Condition	Arterial	Collector	Res/Loc	Other	Total
1	10.0%	11.1%	27.4%	0.7%	49.2%
II / III	1.2%	2.6%	1.3%	0.0%	5.0%
IV	2.9%	5.3%	6.6%	0.0%	14.9%
V	2.6%	9.9%	18.3%	0.2%	30.9%
Total	16.7%	28.8%	53.6%	0.9%	100.0%

## Scenarios - Cost Summary



Interest: 3.00%

Inflation: 3.00%

Printed: 03/26/2018

Scenario: Scenario 3 Maintain PCI at 60

Year	РМ	Budget	Re	ehabilitation		Preventative Maintenance	Surplus PM	Deferred		Stop Gap
2018	\$400,000	\$600,000	11	\$152,492 \$32,662	Non- Project	\$400,323	\$0	\$18,144,750	Funded	\$0 \$206,510
			IV	\$0	Project	\$0				
			V	\$14,200						
			Total	\$199,354						
		Pr	oject	\$0						
2019	\$190,000	\$1,900,000	11	\$151,226	Non-	\$203,176	\$0	\$21,036,749	Funded	\$0
			Ш	\$671,684	Project				Unmet	\$49,430
			IV	\$873,841	Project	\$0				
			V	\$0						
			Total	\$1,696,751						
		Pr	oject	\$0						
2020	\$200,000	\$1,900,000	Ш	\$42,013	Non-	\$205,405	\$0	\$22,531,242	Funded	\$0
			Ш	\$189,888	Project				Unmet	\$26,489
			IV	\$1,456,935	Project	\$0				
			V	\$0						
		e e	Total	\$1,688,836						
		Pr	oject	\$0						
2021	\$42,000	\$2,300,000	11	\$0	Non-	\$48,864	\$0	\$27,975,342	Funded	\$0
			Ш	\$135,284	Project				Unmet	\$76,930
			IV	\$960,306	Project	\$0				
			V	\$1,141,725						
			Total	\$2,237,315						
		Pr	oject	\$0						
2022	\$28,000	\$2,300,000	П	\$22,176	Non-	\$27,993	\$7	\$28,729,093	Funded	\$0
			Ш	\$0	Project				Unmet	\$17,025
			IV	\$763,859	Project	\$0				
			V	\$1,479,024						
			Total	\$2,265,059						
		Pr	oject	\$0						
	Summ	arv							lamet	
				D 1 1	('A - A'	Drew Moint	Fund		Jnmet p Gap	
	Functiona	al Class		Rehabi	VACCOUNTY	Prev. Maint.				
	Arterial			\$3,0	17,951	\$128,535			88,547	

Collector

Residential/Local

Grand Total:

Other

\$1,189,539

\$3,799,846

\$8,087,315

\$79,979

\$285,748

\$471,478

\$885,761

\$0

\$0

\$0

\$0

\$0

\$123,913

\$212,274

\$376,383

\$1,650



## Scenarios - Network Condition Summary

Interest: 3%

Inflation: 3%

Printed: 03/27/2018

Scenario: Scenario 3 Maintain PCI at 60

Year	r Budget	PM	Year	Budget	PM	Year	Budget	PM
2018	3	\$400,000	2020	\$1,900,000	\$200,000	2022	\$2,300,000	\$28,000
2019		\$190,000	2021	\$2,300,000	\$42,000			2-1631
Pro	ojected Network	Average F	CI by year					
Yea			With Selected Tre	atment -	Treated		Treated	
201		59	With Defected Tre	60 Ce	nterline Miles 12.95	Lan	e Miles 27.42	
201		56		60	10.45		21.32	
202		53		60	8.48		17.19	
202		50		60	4.04		8.42	
202		48		60	3.83		7.39	
		-10		00	0.00		7.55	
-								
Pe	rcent Network Ar	ea by Fun	ictional Class	and Condition	on Category			
				01 10 07				
	Condition in base	year 2018,	, prior to applyir	ng treatments				
	Condition	Arterial	Collector	Res/Loc	Other		Total	
	1	5.7%	12.2%	23.9%	0.6%		42.4%	
	11 / 111	7.0%	6.2%	6.0%			19.2%	
	IV	2.8%	5.7%	12.6%			21.3%	
	V	1.2%	4.8%	11.1%	0.0%		17.1%	
	Total	16.7%	28.8%	53.6%			100.0%	
	Condition in year	2018 after	schedulable tre	atments appl	ied.			
	Condition	Arterial	Collector	Res/Loc	Other		Total	
	1	5.9%	13.5%	27.3%			47.4%	
	11 / 111	6.8%	4.8%	2.6%			14.3%	
	IV	2.8%	5.7%	12.6%			21.3%	
	V	1.2%	4.8%	11.0%			17.0%	
	Total	16.7%	28.8%	53.6%			100.0%	
				5,515.00	0.070		100.070	
	Condition in year	2022 after	schedulable tre	atments appl	ied.			
	Condition	Arterial	Collector	Res/Loc	Other		Total	
	1	12.8%	13.7%	33.9%	0.8%		61.3%	
	11 / 111	1.2%	2.2%	1.0%			4.4%	
	IV	0.19/	2 10/	2 40/	0.00/		0.004	

3.4%

15.3%

53.6%

0.0%

0.1%

0.9%

6.6%

27.7%

100.0%

IV

Total

0.1%

2.6%

16.7%

3.1%

9.8%

28.8%

## Target-Driven Scenarios - Cost Summary

Interest: 3%

Inflation: 3%

Printed: 03/27/2018

Scenario: Increa							Senio
Objective: Minin							Target: By Year
Year Year 1 Year 5		Year Year 2	Value 62	Year 3	Value 63	Year Year 4	Value 64
Year	R	ehabilitation	Preventive I	Maintenance	Total Cost		Deferred
2018	H	\$203,972	Non-	\$512,877	\$1,205,928		\$17,538,512
	III	\$489,079	Project	-22			
	IV	\$0	Project	\$0			
	V	\$0					
	Total	\$693,051					
	Project	\$0					
2019	10	\$98,201	Non-	\$144,221	\$2,592,821		\$20,050,461
	III	\$532,606	Project	**			
	IV	\$1,817,793	Project	\$0			
	V	\$0					
	Total	\$2,448,600					
	Project	\$0					
2020	11	\$42,013	Non-	\$152,799	\$2,968,317		\$20,736,202
	Ш	\$321,231	Project	***			
	IV	\$1,977,673	Project	\$0			
	V	\$474,601					
	Total	\$2,815,518					
	Project	\$0					
2021	11	\$0	Non-	\$42,600	\$3,439,926		\$26,116,463
	III	\$0	Project				
	IV	\$870,039	Project	\$0			
	V	\$2,527,287					
	Total	\$3,397,326					
	Project	\$0					
2022	II	\$22,176	Non-	\$27,993	\$3,201,957		\$25,905,540
	Ш	\$0	Project				
	IV	\$763,859	Project	\$0			
	V	\$2,387,929					
	Total	\$3,173,964					
	Project	\$0					

`	,	_	-	

Functional Olass	KOL INCOM	1 b. L. 122 c		Summary
Functional Class		Rehabilitation	Prev. Maint.	Cammary
Arterial		\$3,333,745	\$128,103	
Collector		\$2,355,008	\$284,295	
Other		\$192,654	\$0	
Residential/Local		\$6,647,052	\$468,092	
	Total:	\$12,528,459	\$880,490	Grand Total: \$13,408,949

Preventive Maintenance

**Total Cost** 

Deferred

Rehabilitation



Target-Driven Scenarios Network Condition Summary

Interest: 3%

Inflation: 3%

Printed: 03/27/2018

Target: By Year

Scenario: Ir	ncrease P	CI to 65
--------------	-----------	----------

Objective:	Minimum	Network	Average F	CI
------------	---------	---------	-----------	----

1000		100					1977
Year	Value	Year	Value	Year	Value	Year	Value
Year 1	61	Year 2	62	Year 3	63	Year 4	64
Year 5	65						

## Projected Network Average PCI by year

Year	Never Treated	With Selected Treatment
2018	59	61
2019	56	62
2020	53	63
2021	50	64
2022	48	65

## Percent Network Area by Functional Classification and Condition Class

Condition in base year 2018, prior to applying treatments.

Condition Class	Arterial	Collector	Res/Loc	Other	Total
1	5.7%	12.2%	23.9%	0.6%	42.4%
11 / 111	7.0%	6.2%	6.0%	0.1%	19.2%
IV	2.8%	5.7%	12.6%	0.2%	21.3%
V	1.2%	4.8%	11.1%	0.0%	17.1%
Total	16.7%	28.8%	53.6%	0.9%	100.0%

## Condition in year 2018 after schedulable treatments applied.

Condition Class	Arterial	Collector	Res/Loc	Other	Total
1	7.9%	13.5%	27.3%	0.6%	49.3%
11 / 111	4.8%	4.8%	2.6%	0.1%	12.3%
IV	2.8%	5.7%	12.6%	0.2%	21.3%
V	1.2%	4.8%	11.1%	0.0%	17.1%
Total	16.7%	28.8%	53.6%	0.9%	100.0%

## Condition in year 2022 after schedulable treatments applied.

Condition Class	Arterial	Collector	Res/Loc	Other	Total
1	14.0%	16.9%	37.9%	0.9%	69.7%
11 / 111	0.0%	2.2%	1.0%	0.0%	3.2%
IV	0.1%	0.0%	2.7%	0.0%	2.8%
V	2.6%	9.8%	12.0%	0.0%	24.3%
Total	16.7%	28.8%	53.6%	0.9%	100.0%



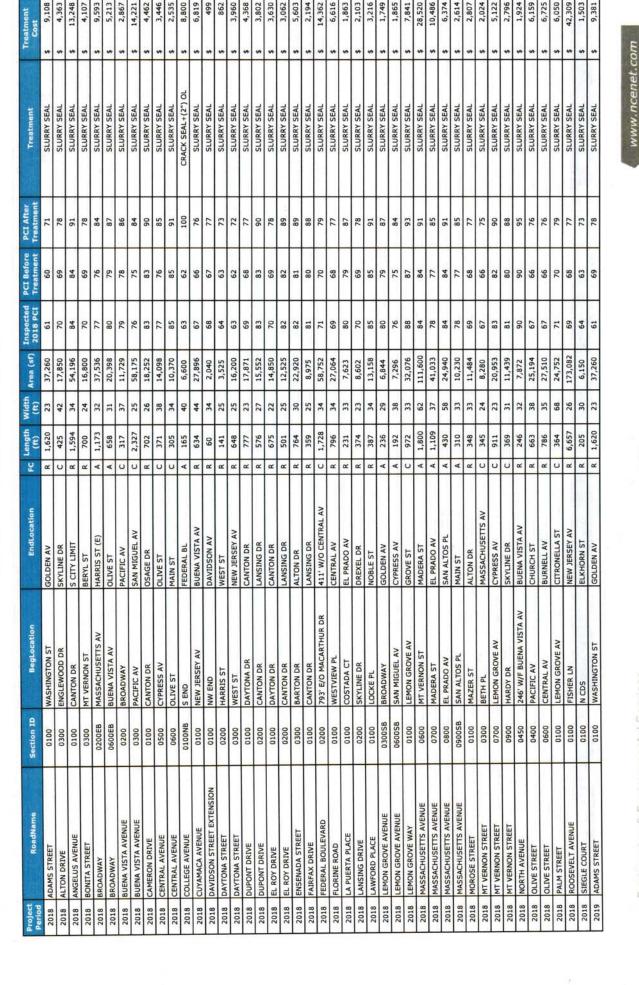
## **Appendix F**

## **Sections Selected for Treatment**

Scenario 1: City's Budget without SB 1 Funds

Scenario 2: City's Budget with SB 1 Funds

## 2018 PMP Update Scenario 1 - Sections Selected for Treatment City of Lemon Grove







Project Period	RoadName	Section ID	BegLocation	EndLocation	5. 2	Length Width	ath Area (sf)	f) Inspected	PCI Before Treatment	PCI After Treatment	Treatment	Treatment
2019	BALDWIN ROAD	0100	ROY ST	SHIGTON ST	œ	742 31	1 23,002		78	98	SLURRY SEAL	\$ 5,791
2019	BONITA STREET	0200	SAN MIGUEL AV	MT VERNON ST	R	1,323 24	4 31,752	7.1	69	78	SLURRY SEAL	\$ 7,994
2019	BROADWAY	0900WB	OLIVE ST	BUENA VISTA AV	A	658 31	1 20,398	85	82	89	SLURRY SEAL	\$ 5,369
2019	CENTRAL AVENUE	0100	FEDERAL AV	CHATEAU WY	C 1	1,540 32	2 49,280	73	69	78	SLURRY SEAL	\$ 12,408
2019	CENTRAL AVENUE	0200	CHATEAU WY	TTS AV	C 2	2,079 31	1 64,449	81	78	98	SLURRY SEAL	\$ 16,227
2019	CENTRAL AVENUE	0300	MASSACHUSETTS AV		C	1,960 27	7 52,920	71	68	78	SLURRY SEAL	\$ 13,324
2019	CITRONELLA STREET	0200	N CDS	CYPRESS AV	w.	435 40	17,400	79	77	85	SLURRY SEAL	\$ 4,381
2019	DENNIS LANE	0100	JEFFERSON ST	PALM AV	œ	650 33	3 21,450	86	84	91	SLURRY SEAL	\$ 5,401
2019	ENSENADA STREET	0100	EL DORA ST	BAKERSFIELD ST	œ	356 28	896'6 8	80	78	98	SLURRY SEAL	\$ 2,510
2019	ENSENADA STREET	0200	BAKERSFIELD ST		R 2	2,507 31	1 77,717	83	82	89	SLURRY SEAL	\$ 19,567
2019	FEDERAL BOULEVARD	0400	CENTRAL AV	422' W/O COLLEGE AV	0	1,648 66	6 108,768		79	87	SLURRY SEAL	\$ 27,385
2019	LINCOLN STREET	0200	CITRONELLA ST	100.00	C	1,155 33	3 38,115	98	83	06	SLURRY SEAL	265'6 \$
2019	LINCOLN STREET	0200	WASHINGTON ST	GOLDEN AV	C	1,326 25	5 33,150	76	73	82	SLURRY SEAL	\$ 8,346
2019	MASSACHUSETTS AVENUE	020058	BROADWAY		A	316 26	8,216	29	64	100	HMA(2")+DIGOUTS	\$ 18,382
2019	NICHALS STREET	0300	DAYTON DR	OD DR	æ	674 31	1 20,894	7.1	89	78	SLURRY SEAL	\$ 5,261
2019	NORTH AVENUE	0200	LEMON GROVE AV	GROVE ST	æ	783 23	18,009	72	70	79	SLURRY SEAL	\$ 4,534
2019	PALM STREET	0200	CITRONELLA ST	SKYLINE DR	C 1	1,080 58	8 62,640	89	64	74	SLURRY SEAL	\$ 15,771
2019	PALM STREET	0400	GOLDEN AV	E CITY LIMIT	0	1,074 75	80,550	7.3	69	78	SLURRY SEAL	\$ 20,281
2019	SAN ALTOS PLACE	0200	RAMON ST	S END	R 2	2,148 38	8 81,624	06	68	95	SLURRY SEAL	\$ 20,551
	SAN MIGUEL AVENUE	0300	MASSACHUSETTS AV	NEW JERSEY AV	0	1,948 37		72	89	77	SLURRY SEAL	\$ 18,147
	SAN MIGUEL AVENUE	0400	NEW JERSEY AV	CYPRESS AV	C 1	1,084 38	8 41,192	86	83	06	SLURRY SEAL	\$ 10,371
П	SAN MIGUEL AVENUE	0450	CYPRESS AV		U	296 38	8 11,248	98	83	06	SLURRY SEAL	\$ 2,832
	WASHINGTON STREET	0300	GOLDEN AV		C 1	1,301 25	32,525	81	78	98	SLURRY SEAL	\$ 8,189
	WASHINGTON STREET	0200	PALM ST	MT VERNON ST	C 1	1,010 27	7 27,270	72	89	77	SLURRY SEAL	\$ 6,866
$\neg$	WASHINGTON STREET	0090	MT VERNON ST	ZERNON ST	U	518 22	2 11,396	83	80	88	SLURRY SEAL	\$ 2,869
$\neg$	69TH STREET	0100	MT VERNON ST	MALLARD ST	C	662 27	7 17,874	75	69	78	SLURRY SEAL	\$ 4,635
Т	ALAN COURT	0100	N CDS		R	168 29	4,872	55	20	100	MILL(1.5")+HMA(2")+DIGOUTS	\$ 12,060
т	ALTON DRIVE	0400	SKYLINE DR		C	313 36	11,268	75	69	78	SLURRY SEAL	\$ 2,922
	BROADWAY	0400EB	WEST ST (W)	NEW JERSEY AV	A	662 32	2 21,184	06	84	91	SLURRY SEAL	\$ 5,743
$\neg$	BROADWAY	0700EB	OLIVE ST	14	Α,	479 29	13,891	89	83	06	SLURRY SEAL	\$ 3,766
$\neg$	BROADWAY	1000WB	BUENA VISTA AV	Y AV	A	660 32	21,120	90	84	16	SLURRY SEAL	\$ 5,726
$\neg$	BRYAN COURT	0100	AV		æ	420 30	12,600	89	87	93	SLURRY SEAL	\$ 3,268
Т	CANTON DRIVE	0300	G DR	FAIRFAX DR	U	423 38	3 16,074	90	85	92	SLURRY SEAL	\$ 4,168
$\neg$	CASA LANE	0100			æ	667 30	20,010	77	73	82	SLURRY SEAL	\$ 5,189
	DAIN DRIVE	0200	ILDICA ST		R 1,	1,417 34	4 48,178	78	74	83	SLURRY SEAL	\$ 12,494
Т	DAYTON DRIVE	0100	æ	NOD DR	œ	303 30	060'6 0	90	88	94	SLURRY SEAL	\$ 2,357
Т	DAYTONA STREET	0200	75		8	141 25	3,525	64	70	79	SLURRY SEAL	\$ 914
т	DAYTONA STREET	0300	WEST ST	Y AV	R	648 25	16,200	63	69	78	SLURRY SEAL	\$ 4,201
$\neg$	DREXEL DRIVE	0100	BLOSSOM LN		R	235 34	1,990	77	73	82	SLURRY SEAL	\$ 2,072
$\neg$	DREXEL DRIVE	0300	CANTON DR	۵	œ	539 23	3 12,397	75	71	80	SLURRY SEAL	\$ 3,215
	EPPICK COURT	0100	W CDS		8	430 28	12,040	75	71	80	SLURRY SEAL	\$ 3,122
$\neg$	FEDERAL BOULEVARD	0300	411' W/O CENTRAL AV	,	U	411 70	28,770		74	83	SLURRY SEAL	\$ 7,461
	FEDERAL BOULEVARD	0600EB	COLLEGE AV		A	693 24	Н	75	69	100	CRACK SEAL+(2") OL	\$ 23,527
	FEDERAL BOULEVARD	0600WB		SE AV	A				59	100	CRACK SEAL+(2") OL	\$ 54,615
2020	FIRE DEPARTMENT LOT	0100	CENTRAL AV	S END C	0	227 40	080'6	54	49	100	CRACK SEAL+HMA(1.5") OL	\$ 14,717



## City of Lemon Grove 2018 PMP Update Scenario 1 - Sections Selected for Treatment

Project	RoadName	Section ID	BegLocation	EndLocation	FC Length	oth Width	Area (sf)	Inspected 2018 PCI	PCI Before Treatment	PCI After Treatment	Treatment	Treatment Cost	nent
2020	GOLDEN AVENUE	0060	MT VERNON ST	S END OF PVMNT	R 223	3 25	5,575	77	73	82	SLURRY SEAL	*	1,446
2020	JAYNIA PLACE	0100	CEDRAL PL	SAN MIGUEL AV	R 478		16,252	73	69	78	SLURRY SEAL	*	4,215
2020	LOMA DRIVE	0100	MT VERNON ST	CIRCLE DR	R 90	34	3,060	85	81	89	SLURRY SEAL	*	794
2020	MAIN STREET	0300	951' S/O BROADWAY	CENTRAL AV	R 342	-	9,576	78	74	83	SLURRY SEAL	*	2,483
2020	MASSACHUSETTS AVENUE	9N0060	LEMON GROVE AV	SAN ALTOS PL	A 310		6,820	70	65	100	HMA(2")+DIGOUTS	*	15,717
2020	MT VERNON STREET	0800	CYPRESS AV	HARDY DR	C 716	6 24	17,184	88	84	91	SLURRY SEAL	*	4,456
2020	NICHALS STREET	0200	611' N/O GLENCOE DR	DAYTON DR	R 855	-	25,650	74	70	79	SLURRY SEAL	*	6,652
2020	OLIVE STREET	0200	CHURCH ST	CENTRAL AV	R 319	-	10,846	81	77	85	SLURRY SEAL	*	2,813
2020	OLIVE STREET	0200	BURNELL AV	MAIN ST	R 610		17,690	77	73	82	SLURRY SEAL		4,588
2020	PACIFIC AVENUE	0300	HARRIS ST	WEST ST	R 148	8 33	4,884	76	72	81	SLURRY SEAL	*	1,267
2020	ROOSEVELT AVENUE	0300	BUENA VISTA AV	CYPRESS AV	R 260	0 25	6,500	76	72	81	SLURRY SEAL	*	1,686
2020	SHERI LANE	0100	SAN MIGUEL AV	s cos	R 328	8 28	9,184	77	73	82	SLURRY SEAL	*	2,382
2020	SIEGLE COURT	0100	N CDS	ELKHORN ST	R 205	5 30	6,150	64	70	79	SLURRY SEAL	*	1,595
2020	SWEETWATER ROAD	0100NB	S CITY LIMIT	918' N/O S CITY LIMIT	C 918	8 31	28,458	88	83	06	SLURRY SEAL	*	7,380
2020	SWEETWATER ROAD	010058	BROADWAY	1354' S/O BROADWAY	C 1,354	54 37	50,098	78	72	81	SLURRY SEAL	\$	12,992
2020	SWEETWATER ROAD	0200NB	918' N/O S CITY LIMIT	BROADWAY	C 1,354	54 37	20,098	80	74	83	SLURRY SEAL	45	12,992
2020	SWEETWATER ROAD	020058	1354' S/O BROADWAY	S CITY LIMIT	C 909	9 30	27,270	90	85	92	SLURRY SEAL	\$	7,072
2020	TRACY STREET	0100	CORONA ST	NEW JERSEY AV	R 492	2 34	16,728	79	75	83	SLURRY SEAL	*	4,338
2020	WASHINGTON STREET	0400	LINCOLN ST	PALM ST	C 1,292	92 26	33,592	81	75	84	SLURRY SEAL	*	8,711
2020	WEST STREET	0300	PACIFIC AV	DAYTONA ST	R 314	4 27	8,478	92	72	81	SLURRY SEAL	\$	2,199
2021	BLOSSOM HILL COURT	0100	SIEGLE DR	SW CDS	R 187	7 30	5,610	82	77	85	SLURRY SEAL	\$	1,498
2021	BLOSSOM HILL DRIVE	0100	GRAIG ST	SIEGLE DR	R 1,083	83 34	36,822	83	78	86	SLURRY SEAL	\$	9,836
2021	BROADWAY	0300EB	HARRIS ST (E)	WEST ST (W)	A 155	5 32	4,960	94	85	92	SLURRY SEAL	*	1,385
2021	BROADWAY	0500EB	NEW JERSEY AV	BUENA VISTA AV	A 660	0 32	21,120	94	85	92	SLURRY SEAL	*	5,898
2021	BROADWAY	0800WB	LEMON GROVE AV	OLIVE ST	A 479	9 32	15,328	96	86	92	SLURRY SEAL	\$	4,280
2021	BROADWAY	1100WB	NEW JERSEY AV	WEST ST (W)	A 662	2 31	20,522	94	85	92	SLURRY SEAL	\$	5,731
2021	BROADWAY	1200WB	WEST ST (W)	VISTA AV	A 993	3 32	31,776	94	85	92	SLURRY SEAL	\$	8,874
2021	BROADWAY	1300WB	VISTA AV (W)	MASSACHUSETTS AV	A 335	5 39	13,065	95	86	65	SLURRY SEAL	\$	3,648
2021	BROADWAY	1400EB	1222' E/O SWEETWATER RD	E CITY LIMIT	A 952	2 30	28,560	70	62	100	HMA(2")+DIGOUTS	*	67,791
2021	CANTON DRIVE	0400	FAIRFAX DR	SKYLINE DR	C 1,376	76 38	52,288	94	87	93	SLURRY SEAL	*	13,967
2021	CIRCLE DRIVE	0100	w cds	E CDS	R 799	9 28	22,372	80	74	83	SLURRY SEAL	\$	5,976
2021	COLFAX DRIVE	0200	CANTON DR	LANSING DR	R 584	4 25	14,600	80	75	83	SLURRY SEAL	*	3,900
2021	DAIN COURT	0100	N CDS	ELKHORN ST	R 268	-	8,040	53	45	100	MILL(1.5")+HMA(2")+DIGOUTS	\$	20,500
2021	DENSTONE PLACE	0100	DAVENTREE	DARTMOOR DR	R 741		24,453	81	92	84	SLURRY SEAL	*	6,532
2021	EDGERTON DRIVE	0100	MT VERNON ST	s CDS	R 71	715 26	18,590	80	74	83	SLURRY SEAL	\$	4,966
2021	EL VERDE COURT	0100	ILDICA ST	s cos	R 144	4 30	4,320	82	77	85	SLURRY SEAL	\$	1,154
2021	GOLDEN AVENUE	0100	LEMON GROVE AV	SCHOOL LN	R 337	7 44	14,828	81	92	84	SLURRY SEAL	\$	3,961
2021	GOLDEN AVENUE	0200	SCHOOL LN	ACACIA ST	R 450	0 34	15,300	83	78	86	SLURRY SEAL	\$	4,087
2021	GOLDEN AVENUE	0400	KEMPF ST	WASHINGTON ST	R 98	985 37	36,445	81	92	84	SLURRY SEAL	*	9,735
2021		0100	END OF PUBLIC	LEMON GROVE WY	R 80		15,295	80	75	83	SLURRY SEAL	*	4,085
2021	LEMON GROVE AVENUE	0100SBOLD	N CITY LIMIT	LEMON GROVE WY	A 66	660 39	25,740	96	98	95	SLURRY SEAL	*	7,188
2021		1100NBOLD	LEMON GROVE WY	N CITY LIMIT	A 66	660 38	25,080	96	98	92	SLURRY SEAL	*	7,004
2021	LEMON GROVE WAY	0300	HILLTOP DR	COLUMBUS PL	0 17	125 36	4,500	93	98	93	SLURRY SEAL	*	1,202
2021	LONG LAKE ROAD	0100	GOLD LAKE RD	E CDS	R 2		6,844	83	78	86	SLURRY SEAL	*	1,828
2021	LYNDINE	0100	ALTON DR	MAZER ST	R 36	365 33	12,045	82	77	82	SLURRY SEAL	•	3,217

## City of Lemon Grove 2018 PMP Update Scenario 1 - Sections Selected for Treatment



Project Period	RoadName	Section ID	BegLocation	EndLocation	FC Len	Length Width (ft)	h Area (sf)	Inspected	PCI Before Treatment	PCI After Treatment	Treatment	Treatment Cost	t
2021	MT VERNON STREET	1000	SKYLINE DR	WASHINGTON ST	C 1,0	1,046 32	33,472	06	83	06	SLURRY SEAL	*	8,941
2021	PACIFIC AVENUE	0400	WEST AV	NEW JERSEY AV	A 65	652 30	19,560	7.1	99	100	HMA(2")+DIGOUTS	*	46,429
2021	ROSEMARY LANE	0100	W CDS	MASSACHUSETTS AV	R 1,227	33	40,491	83	78	86	SLURRY SEAL	\$	10,816
2021	WESTVIEW PLACE	0100	W CDS	MASSACHUSETTS AV	R 82	820 34	27,880	81	9/	84	SLURRY SEAL	\$	7,447
	BUENA VISTA AVENUE	0020	HIGH ST	NORTH AV	C 87	877 39	34,203	95	84	91	SLURRY SEAL	\$	9,410
2022	BUENA VISTA AVENUE	0400	SAN MIGUEL AV	DAVIDSON AV	R 66	663 29	19,227	89	82	68	SLURRY SEAL	*	5,290
2022	CAMINO DE LAS PALMAS	0100	PALM ST (ART)	PALM ST (RES)	R 46	460 37	17,020	85	78	98	SLURRY SEAL	*	4,683
2022	CANTON DRIVE	0100	LEMON GROVE AV	WOODROW AV	C 1,380	180 38	52,440	94	84	91	SLURRY SEAL		14,428
2022	CANTON DRIVE	0200	WOODROW AV	LANSING DR	06 0	907 39			98	93	SLURRY SEAL		9,732
2022	CENTRAL AVENUE	0020	MAIN ST	LEMON GROVE AV	C 10	106 34	3,604	94	84	91	SLURRY SEAL		992
2022	CHURCH STREET	0200	BUENA VISTA AV	OLIVE ST	R 627	25 73	15,675	85	78	86	SLURRY SEAL	*	4,313
2022	CRAIG COURT	0100	N CDS	BLOSSOM HILL DR	R 20	209 31	6,479	87	80	88	SLURRY SEAL	\$	1,783
2022	CUYAMACA AVENUE	0100	NEW JERSEY AV	BUENA VISTA AV	R 63	634 44	27,896	67	69	78	SLURRY SEAL	*	7,675
$\neg$	EL PRADO AVENUE	0300	SAN PASQUAL ST	MASSACHUSETTS AV	R 84	845 34	28,730	93	68	95	SLURRY SEAL	s	7,904
2022	GLEBE ROAD	0200	SAN MIGUEL AV	MT VERNON ST	R 1,292	92 34	43,928	92	88	94	SLURRY SEAL	\$ 1	12,086
Т	GROVE STREET	0100	N. CITY LIMIT	LEMON GROVE WY	C 502	12 42	21,084	94	84	91	SLURRY SEAL	*	5,801
2022	HARDY DRIVE	0100	PALM AV	MT VERNON ST	R 1,002	02 34	34,068	83	92	84	SLURRY SEAL		9,373
	LEMON GROVE AVENUE	0400SB	GOLDEN AV	CENTRAL AV	A 1,0	1,083 29	31,407	54	41	100	MILL(2")+HMA(2") OL+DIGOUTS		111,938
	LEMON GROVE WAY	0200	GROVE ST	HILLTOP DR	C 1,168	68 48	56,064	92	83	06	SLURRY SEAL	0.000	15,425
$\neg$	MT VERNON STREET	0400	MASSACHUSETTS AV	MCKNIGHT DR	C 290	10 42	12,180	92	83	06	SLURRY SEAL	*	3,351
	MT VERNON STREET	0200	MCKNIGHT DR	BONITA ST	C 685	15 29	19,865	92	83	06	SLURRY SEAL		5,465
	MT VERNON STREET	0090	BONITA ST	MAIN ST	C 1,643	43 30	49,290	93	84	91	SLURRY SEAL	\$ 1	13,561
	NEW JERSEY AVENUE	0200	TRACY ST	TWEED ST	R 256	92 98	7,168	88	81	88	SLURRY SEAL	*	1,972
	OLIVE STREET	0400	PACIFIC AV	CHURCH ST	R 663	38	25,194	29	69	78	SLURRY SEAL	*	6,931
	OLIVE STREET	0600	CENTRAL AV	BURNELL AV	R 786	35	27,510	29	69	78	SLURRY SEAL	v	7,569
2022	ROY STREET	0200	WASHINGTON ST	446' E/O WASHINGTON ST	R 446	34	15,164	93	89	94	SLURRY SEAL	*	4,172
	ROY STREET	0300	446' E/O WASHINGTON ST	MEADOW LN	R 767	7 34	26,078	85	78	86	SLURRY SEAL	*	7,175
	SIEGLE DRIVE	0300	ILDICA ST	SE CDS	R 538	30	16,140	88	81	88	SLURRY SEAL	\$	4,441
2022	WASHINGTON STREET	0060	BLOSSOM LN	CANTON DR	C 568	34	19,312	95	98	93	SLURRY SEAL	\$	5,313
					8							\$ 1,408,127	1,127

Year		Budget	Preventive Maintenand
2018/19	55	282,000	20%
2019/20	44	282,000	20%
2020/21	\$	282,000	20%
2021/22	•	282,000	20%
2022/23	•	282,000	20%

5,623 4,107 9,593 5,213 5,213 14,221 4,462 15,754 2,535 8,800 6,819 862 3,960 3,802 3,630 3,062 2,437 5,603 2,943 2,194 14,362 26,588 6,616 1,863 2,103 3,216 1,865 7,841 8,103

SLURRY SEAL SLURRY SEAL SLURRY SEAL SLURRY SEAL SLURRY SEAL SLURRY SEAL

78 87 91 86 84 90 88 85 91 86 92 73 72 17 96 78 89 87 8 89 83 88 29 88 11 87 78 91 87 84 93 91

69

HARRIS ST (E)

MASSACHUSETTS AV

MT VERNON ST

0300 0200EB

0100

**BUENA VISTA AV** 

0600EB

OLIVE ST

9000WB

0200

**BUENA VISTA AVENUE** 

2018

**BUENA VISTA AVENUE** 

2018 2018 2018 2018 2018 2018 2018 2018

CENTRAL AVENUE CENTRAL AVENUE CENTRAL AVENUE

2018

CAMERON DRIVE

0300

BERYL ST OLIVE ST PACIFIC AV

OSAGE DR

CITY LIMIT

SKYLINE DR

WASHINGTON ST

0100

ADAMS STREET

2018 2018 2018 2018 2018 2018 2018

ALTON DRIVE

Section ID

ENGLEWOOD DR

CANTON DR

ANGELUS AVENUE

BALDWIN ROAD

BONITA STREET

BROADWAY BROADWAY BROADWAY

29

84

85

75

26

83 80

83

94 85 62 99 63 62 83 69 79 83

85 79 67 68 63 69 83 82 83 82

79

SLURRY SEAL SLURRY SEAL SLURRY SEAL

78

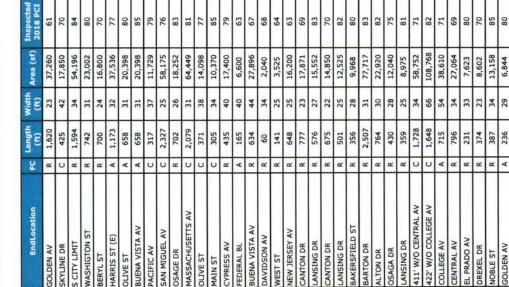
69

20 80 20 80

61

PCI After

PCI Before 9



DAVIDSON AV

**NEW JERSEY AV** 

WEST ST

HARRIS ST

NW END

DAVIDSON STREET EXTENSION

DAYTONA STREET

2018 2018 2018 2018

DAYTONA STREET

DUPONT DRIVE

2018

DUPONT DRIVE

CUYAMACA AVENUE

COLLEGE AVENUE

WEST ST

0200

CYPRESS AV FEDERAL BL

OLIVE ST

CHATEAU WY

CANTON DR BROADWAY PACIFIC AV

> 0100 0200 0200

CYPRESS AV

OLIVE ST

N CDS S END

0020

CITRONELLA STREET

0100NB 0100

MAIN ST

LANSING DR LANSING DR

CANTON DR

DAYTONA DR

CANTON DR DAYTON DR CANTON DR EL DORA ST

0200 0100 0200 0100

CANTON DR

499

SLURRY SEAL SLURRY SEAL

67

64

SLURRY SEAL

SLURRY SEAL SLURRY SEAL SLURRY SEAL SLURRY SEAL SLURRY SEAL SLURRY SEAL SLURRY SEAL SLURRY SEAL

89

82

70 80

CRACK SEAL+(2") OL

100

63

78

SLURRY SEAL

SLURRY SEAL SLURRY SEAL

SLURRY SEAL

SLURRY SEAL SLURRY SEAL 51,480

CRACK SEAL+(2") OL

100

20

82 69 80

SLURRY SEAL SLURRY SEAL

SLURRY SEAL

SLURRY SEAL SLURRY SEAL SLURRY SEAL SLURRY SEAL SLURRY SEAL SLURRY SEAL

75

20

EL PRADO AV

DREXEL DR

NOBLE ST

COLLEGE AV

CENTRAL AV

WESTVIEW PL

0100

BROADWAY

0600WB

COSTADA CT

0100

LA PUERTA PLACE

FLORINE ROAD

LANSING DRIVE

2018

SKYLINE DR

0200

LANSING DR

793' E/O MACARTHUR DR

CANTON DR

0100

FEDERAL BOULEVARD FEDERAL BOULEVARD

2018

2018 2018 2018 2018

FAIRFAX DRIVE

**EPPICK COURT** 

2018 2018 2018

2018

FEDERAL BOULEVARD

W CDS

CENTRAL AV

0400

BARTON DR

BAKERSFIELD ST

2018 ENSENADA STREET **ENSENADA STREET** ENSENADA STREET

EL ROY DRIVE EL ROY DRIVE

2018

BARTON DR

ALTON DR OSAGA DR 85 80 26 88 SLURRY SEAL

SLURRY SEAL

18,997

SLURRY SEAL

SLURRY SEAL

80

75

81 74 20 81 89 29 69 85 29 87 75 84 77

## 2018 PMP Update Scenario 2 - Sections Selected for Treatment City of Lemon Grove

SLURRY SEAL

91

84

84

24,940

28

430

٩

SAN ALTOS PL

EL PRADO AV

MADERA ST

MASSACHUSETTS AVENUE MASSACHUSETTS AVENUE MASSACHUSETTS AVENUE

2018 2018

2018

EL PRADO AV

82

3,060

26

1,326 1,800 1,109

32,076 33,150

7,296

38 33 25 34 62

192

CYPRESS AV

GROVE ST

LEMON GROVE AV WASHINGTON ST

0100 0100 0000

SAN MIGUEL AV

BROADWAY

0300SB 0600SB

> LEMON GROVE AVENUE LEMON GROVE AVENUE

2018 2018

LAWFORD PLACE

2018

LEMON GROVE WAY

2018

LINCOLN STREET

2018

LOMA DRIVE

GOLDEN AV MADERA ST

CIRCLE DR

MT VERNON ST MT VERNON ST

GOLDEN AV

972 90

U

84 78

111,600

28,520

## City of Lemon Grove 2018 PMP Update Scenario 2 - Sections Selected for Treatment



<b>Project</b> <b>Period</b>	RoadName	Section ID	BegLocation	EndLocation	FC Le	Length Width	th Area (sf)	(sf) Inspected	PCI Before	PCI After	Treatment	Treatment Cost
	MASSACHUSETTS AVENUE	0200SB	BROADWAY	PACIFIC AV	4	-	8,216		-	100	HMA(2")+DIGOUTS	\$ 17,847
	MASSACHUSETTS AVENUE	0900NB	LEMON GROVE AV	SAN ALTOS PL	L	310 22	6,820	20 70	69	100	HMA(2")+DIGOUTS	
$\neg$	MASSACHUSETTS AVENUE	0900SB	SAN ALTOS PL	MAIN ST	4	310 33	10,230	30 78	77	85	SLURRY SEAL	\$ 2,614
	MOROSE STREET	0100	MAZER ST	ALTON DR	ď	348 33	11,484	84 69	89	77	SLURRY SEAL	\$ 2,807
$\neg$	MT VERNON STREET	0300	ВЕТН Р.	MASSACHUSETTS AV	υ	345 24	8,280	67	99	75	SLURRY SEAL	\$ 2,024
$\neg$	MT VERNON STREET	0020	LEMON GROVE AV	CYPRESS AV	υ	911 23	20,953	53 83	82	06	SLURRY SEAL	\$ 5,122
$\neg$	MT VERNON STREET	0060	HARDY DR	SKYLINE DR	υ	369 31	11,439	39 81	80	88	SLURRY SEAL	\$ 2,796
$\neg$	NORTH AVENUE	0450	246' W/F BUENA VISTA AV	BUENA VISTA AV	ď	246 32	7,872	72 90	06	- 65	SLURRY SEAL	\$ 1,924
	OLIVE STREET	0400	PACIFIC AV	CHURCH ST	×	663 38	25,194	94 67	99	9/	SLURRY SEAL	\$ 6,159
	OLIVE STREET	0090	CENTRAL AV	BURNELL AV	œ	786 35	27,510	10 67	99	76	SLURRY SEAL	\$ 6,725
	PACIFIC AVENUE	0300	HARRIS ST	WEST ST	L	H	4,884		75	84	SLURRY SEAL	
$\neg$	PALM STREET	0100	LEMON GROVE AV	CITRONELLA ST	υ	364 68	24,752	52 71	70	79	SLURRY SEAL	
	PALM STREET	0200	CITRONELLA ST	SKYLINE DR	0	1,080 58	62,640	40 68	29	76	SLURRY SEAL	\$ 15,312
	ROOSEVELT AVENUE	0100	FISHER LN	NEW JERSEY AV	8	6,657 26	173,082	082 69	89	77	SLURRY SEAL	\$ 42,309
	SIEGLE COURT	0100	N CDS	ELKHORN ST	~	205 30	Н		63	73	SLURRY SEAL	\$ 1,503
$\neg$	WASHINGTON STREET	0600	MT VERNON ST	518' S/O MT VERNON ST	U	518 22	11,396	96 83	82	68	SLURRY SEAL	\$ 2,786
$\neg$	ADAMS STREET	0100	WASHINGTON ST	GOLDEN AV	R 1	1,620 23	37,260	60 61	69	78	SLURRY SEAL	\$ 9,381
	BLOSSOM HILL COURT	0100	SIEGLE DR	SW CDS	×	187 30	5,610	10 82	80	87	SLURRY SEAL	\$ 1,412
	BLOSSOM HILL DRIVE	0100	GRAIG ST	SIEGLE DR	R 1	1,083 34	36,822	22 83	81	88	SLURRY SEAL	\$ 9,271
	BLUE LAKE ROAD	0100		E CDS	_	178 29	5,162	52 89	98	93	SLURRY SEAL	\$ 1,300
$\neg$	BONITA STREET	0200	SAN MIGUEL AV	MT VERNON ST	R 1	1,323 24	31,752	52 71	69	78	SLURRY SEAL	\$ 7,994
$\neg$	BROADWAY	0400EB	WEST ST (W)	NEW JERSEY AV	٧	662 32	21,184	84 90	86	63	SLURRY SEAL	\$ 5,576
$\neg$	BROADWAY	0700EB	OLIVE ST	LEMON GROVE AV	4	479 29	13,891	91 89	98	92	SLURRY SEAL	\$ 3,656
	BROADWAY	Servis	GROVE ST	LEMON GROVE AV	A	958 24	25,992	92 65	61	100	HMA(2")+DIGOUTS	\$ 51,442
$\neg$	BROADWAY	1000WB	BUENA VISTA AV	NEW JERSEY AV		660 32	21,120	20 90	98	93	SLURRY SEAL	\$ 5,559
$\neg$	BRYAN COURT	0100	CITRONELLA AV	ORANGE PL	×	420 30	12,600	68 00	88	94	SLURRY SEAL	\$ 3,172
$\neg$	CANTON DRIVE	0300	LANSING DR	FAIRFAX DR	U	423 38	16,074	74 90	87	93	SLURRY SEAL	\$ 4,047
	CASA LANE		W CDS	FLORINE RD	R	667 30	20,010	10 77	75	83	SLURRY SEAL	\$ 5,038
$\neg$	CENTRAL AVENUE			CHATEAU WY	C 1,	1,540 32	49,280	80 73	69	78	SLURRY SEAL	\$ 12,408
$\neg$	CENTRAL AVENUE		MASSACHUSETTS AV	NEW JERSEY AV	C 1,	1,960 27	52,920	20 71	68	78	SLURRY SEAL	\$ 13,324
	CIRCLE DRIVE			E CDS	R		22,372		78	98	SLURRY SEAL	\$ 5,633
$\neg$	COLFAX DRIVE		R	LANSING DR	æ	584 25	14,600	00 80	78	86	SLURRY SEAL	\$ 3,676
$\neg$	DAIN DRIVE			S CDS	R 1,	1,417 34	48,178	78 78	76	84	SLURRY SEAL	\$ 12,130
П	DAYTON DRIVE		SKYLINE DR	ENGLEWOOD DR	æ	303 30	060'6	06 06	89	94	SLURRY SEAL	\$ 2,289
$\neg$	DENNIS LANE		JEFFERSON ST	PALM AV	R	650 33	21,450		84	91	SLURRY SEAL	\$ 5,401
$\neg$	DENSTONE PLACE			DARTMOOR DR	æ	741 33	24,453	53 81	79	87	SLURRY SEAL	\$ 6,157
	DREXEL DRIVE		7	DREXEL CT	R	235 34	Н	77 06	75	83	SLURRY SEAL	\$ 2,012
$\neg$	DREXEL DRIVE		CANTON DR	LANSING RD	R	539 23	12,397	22 26	73	81	SLURRY SEAL	\$ 3,121
$\neg$	EDGERTON DRIVE		IN ST	S CDS	R	715 26	18,590	90 80	78	98	SLURRY SEAL	\$ 4,681
$\neg$	EL VERDE COURT			S CDS	R	144 30	4,320		80	87	SLURRY SEAL	\$ 1,088
	FEDERAL BOULEVARD		LAV	CENTRAL AV	C	411 70	28,770	70 80	77	85	SLURRY SEAL	\$ 7,244
$\neg$	GOLDEN AVENUE	$\neg$	VE AV	SCHOOL LN	R	337 44		28 81	79	87	SLURRY SEAL	\$ 3,733
$\neg$	GOLDEN AVENUE		N	ACACIA ST	R		15,300	00 83	81	88	SLURRY SEAL	\$ 3,852
2019 G	GOLDEN AVENUE	0400	KEMPF ST	WASHINGTON ST	R	985 37	36,445	45 81	79	87	SLURRY SEAL	\$ 9,176





	0900 0100 0100 0100 0100 0100 0300 0700 07	MIT VERNON ST PALM AV END OF PUBLIC CITRONELLA ST GOLD LAKE RD ALTON DR 951' S/O BROADWAY N CITY LIMIT 611' N/O GLENCOE DR DAYTON DR LEMON GROVE AV CHURCH ST BURNELL AV WEST AV GOLDEN AV RIEMA VISTA AV		~ ~ ~ .	-	25 5,575 34 34,068	75 77	75 81 78	88 83	SLURRY SEAL SLURRY SEAL	* *	1,404
	0100 0100 0100 0100 0100 0300 0300 0400 04	OWAY COE DR AV	E WY	$\vdash$	Н			81	88	SLURRY SEAL		8,578
	0100 0200 0100 0100 0300 0300 0300 0300	OWAY COE DR AV	E WY	-	H			78	-			
	0200 0100 0100 0300 0100SB 0200 0300 0300 0400 0400 0400 0400 0400	α	4	L	805	19 15,295	95 80		86	SLURRY SEAL	\$	3,851
	0100 0300 0300 0300 0300 0300 0700 0700	<u>«</u>	4		1,155 3	33 38,115	15 86	83	06	SLURRY SEAL	\$	6,597
	0100 0300 0100SB 0200 0300 0700 0700 0400 0400 0400 0400 04	Ψ.		~	236 2	29 6,844	44 83	81	88	SLURRY SEAL	\$	1,723
	0300 0100SB 0200 0300 0700 0700 0400 0400 0400 0400 04	ά.		~	365 3	33 12,045	45 82	80	87	SLURRY SEAL	\$	3,033
	010058 0200 0300 0700 0500 0700 0400 0400 0400 0400 04	FE AV		~	342 2	28 9,576	76 78	92	84	SLURRY SEAL	\$	2,411
	0200 0300 0700 0500 0700 0400 0400 0400 0400 04	INCOE DR FE AV		A	867 3	36 31,212	12 66	62	100	HMA(2")+DIGOUTS	9 \$	69,833
	0300 0700 0500 0700 0400 0400 0300 0300 0300 0400 04		4	~	855 3	30 25,650	50 74	72	81	SLURRY SEAL	\$	6,458
	0700 0500 0700 0400 0400 0300 0300 0300 0400 04	VE AV	ENGLEWOOD DR	~	674 3	31 20,894	94 71	89	78	SLURRY SEAL	\$	5,261
	0500 0700 0400 0400 0400 0300 0300 0300 0400 0400 0450 0400 0450	VA d		~	783 2	23 18,009	109 72	70	79	SLURRY SEAL	\$	4,534
	0700 0400 0400 0300 0300 0200 0300 0400 04		CENTRAL AV	R	319 3	34 10,846	46 81	79	87	SLURRY SEAL	\$	2,731
	0400 0400 0300 0300 0200 0300 0400 0450 0450 0100NB		MAIN ST	R			22 06	75	83	SLURRY SEAL	\$	4,454
	0400 0300 0100 0200 0300 0400 0450 0100 0100		NEW JERSEY AV	A	652 3	30 19,560	12 29	68	100	HMA(2")+DIGOUTS	\$ 4	43,763
	0300 0100 0200 0300 0400 0450 0100		E CITY LIMIT	C 1	1,074 7	75 80,550	50 73	69	78	SLURRY SEAL	\$ 2	20,281
	0100 0200 0300 0400 0450 0100 0100NB			R	260 2	25 6,500	92 00	74	82	SLURRY SEAL	*	1,637
	0200 0300 0400 0450 0100 0100NB	w cds	MASSACHUSETTS AV	R 1	1,227 3	33 40,491	191 83	81	88	SLURRY SEAL	\$ 1	10,195
	0300 0400 0450 0100 0100	RAMON ST		R Z				89	95	SLURRY SEAL	\$ 2	20,551
	0400 0450 0100 0100NB	MASSACHUSETTS AV	NEW JERSEY AV	C	1,948 3	37 72,076		68	77	SLURRY SEAL	\$ 1	18,147
	0450 0100 0100NB	NEW JERSEY AV	CYPRESS AV	C 1	1,084 3	38 41,192	92 86	83	90	SLURRY SEAL	\$ 1	10,371
	0100 0100NB	CYPRESS AV	MAIN ST	O	362	38 11,248		83	06	SLURRY SEAL	\$	2,832
	0100NB	SAN MIGUEL AV	S CDS	œ	328 2	28 9,184		75	83	SLURRY SEAL	\$	2,312
		S CITY LIMIT		U				85	92	SLURRY SEAL	\$	7,165
	0100SB	BROADWAY	1354' S/O BROADWAY	C	1,354 3	37 50,098	98 78	74	83	SLURRY SEAL	\$ 1	12,614
	0200NB	918' N/O S CITY LIMIT	BROADWAY	C	1,354 3	37 50,098		77	85	SLURRY SEAL	\$ 1	12,614
	020058	1354' S/O BROADWAY		υ		30 27,270		87	93	SLURRY SEAL	\$	998'9
	0100	CORONA ST	AV	œ	492 3	34 16,728	728 79	77	85	SLURRY SEAL	\$	4,212
	0300	GOLDEN AV	LINCOLN ST	U			525 81	78	98	SLURRY SEAL	*	8,189
	0400	LINCOLN ST	PALM ST	C	1,292 2	26 33,592	92 81	78	86	SLURRY SEAL	\$	8,458
	0200	PALM ST		C	1,010 2	27 27,270	72 72	89	77	SLURRY SEAL	*	998'9
	0100	W CDS	TTS AV	œ		34 27,880		79	87	SLURRY SEAL	*	7,020
	0100	MT VERNON ST	MALLARD ST	U		$\dashv$		69	78	SLURRY SEAL	*	4,635
	0400	SKYLINE DR				36 11,268	22 29	69	78	SLURRY SEAL	*	2,922
	0200	N END	15	œ		24 7,368		88	94	SLURRY SEAL	*	1,911
	0300EB	HARRIS ST (E)	WEST ST (W)	4	155 3	32 4,960		87	93	SLURRY SEAL	*	1,345
	0500EB	NEW JERSEY AV	BUENA VISTA AV	A				87	93	SLURRY SEAL	*	5,726
	0600WB	KEMPF ST		ď	350 3	30 10,500	000 51	43	100	MILL(2")+HMA(2") OL+DIGOUTS	\$	35,275
	0800EB	LEMON GROVE AV		A		24 22,992		62	100	HMA(2")+DIGOUTS	\$ 5	52,985
Т	0800WB	LEMON GROVE AV	OLIVE ST	4	479 3	32 15,328	96 829	88	94	SLURRY SEAL	*	4,156
2020 BROADWAY	1100WB	NEW JERSEY AV	(w)	A				87	93	SLURRY SEAL	\$	5,564
2020 BROADWAY	1200WB	WEST ST (W)	VISTA AV	٧	201			87	93	SLURRY SEAL	\$	8,615
	1300WB	VISTA AV (W)	ETTS AV	A	335 3			88	94	SLURRY SEAL	\$	3,542
2020 BROADWAY	1400EB	1222' E/O SWEETWATER RD	E CITY LIMIT			30 28,560	02 099	64	100	HMA(2")+DIGOUTS	\$	65,817
2020 BUENA VISTA AVENUE	0020	HIGH ST		U	877 3	39 34,2		88	96	SLURRY SEAL	*	8,870



## City of Lemon Grove 2018 PMP Update Scenario 2 - Sections Selected for Treatment

	LMAS  LMAS  LOT	0400 0100 0100 0400 0700	SAN MIGUEL AV PALM ST (ART)	DAVIDSON AV PALM ST (RES)	∝ ∝ ∪	663 2	H	89 0	85	91	SLURRY SEAL SLURRY SEAL	4, 4	4,986
	LMAS		PALM ST (ART)	PALM ST (RES)			t		81	89			Ī
							37 17,020						4,414
			LEMON GROVE AV	WOODROW AV		1,380 3			87	63			669
			FAIRFAX DR	SKYLINE DR	υ	1,376 3	38 52,288	94	89	95	SLURRY SEAL	\$ 13,	13,560
	S S D C T T	I	MAIN ST	LEMON GROVE AV	U	106 3	34 3,604	4 94	87	93	SLURRY SEAL	\$	935
	rot.		BUENA VISTA AV	OLIVE ST	œ	627 2	25 15,675	5 85	81	68	SLURRY SEAL	\$ 4,	4,065
	LOT		IDA ST	SAN MIGUEL AV	œ	311 3	30 9,330	0 47	41	100	MILL(1.5")+HMA(2")+DIGOUTS	\$ 23,096	960
	AD LOT		N CDS	BLOSSOM HILL DR	ď	209 3	31 6,479	87	83	06	SLURRY SEAL	\$ 1,	1,680
	701 SD		57	WEST ST	ď	141 2	25 3,525	5 64	70	79	SLURRY SEAL	\$	914
	101 101		WEST ST	NEW JERSEY AV	æ	648 2	25 16,200	0 63	69	78	SLURRY SEAL	\$ 4,	4,201
	ΩD.		DREXEL CT	CANTON DR	×	243 3	30 7,290	91	86	93			1,891
	TOT.		LANSING RD	OSAGE DR	×	634 2	29 18,386	92	88	94	SLURRY SEAL	\$ 4,	4,768
	ТОТ	0600EB	COLLEGE AV	BROADWAY	A	693 2	24 16,632	2 75	69	100	CRACK SEAL+(2") OL	\$ 23,527	527
			CENTRAL AV	S END	0	227 4	40 9,080	54	49	100	CRACK SEAL+HMA(1.5") OL	\$ 14,717	117
				MT VERNON ST	×	1,041 3	35,394	4 92	87	93		\$ 9,	9,179
			GOLDEN LAKE RD	E CDS	œ	224 2	29 6,496	5 93	88	94	SLURRY SEAL		1,685
		0100	N. CITY LIMIT	LEMON GROVE WY	υ	502 4	42 21,084	4 94	87	93			5,468
			CEDRAL PL	SAN MIGUEL AV	œ	478 3	34 16,252	2 73	69	78	SLURRY SEAL	\$	4,215
				LAWFORD PL	×	106 6	62 6,572	2 91	87	93	SLURRY SEAL	\$ 1,	1,704
		Q		LEMON GROVE WY	A	999	39 25,740	96 0	88	94	SLURRY SEAL		6,979
	NUE		1649' S/O MT VERNON ST	CANTON DR		1,649 3	31 51,119	69 6	63	100	HMA(2")+DIGOUTS	\$ 117,804	408
				S CITY LIMIT	A	1,743 3	31 54,033	3 69	63	100	HMA(2")+DIGOUTS	\$ 124,520	200
	NUE	1100NBOLD L	LEMON GROVE WY	N CITY LIMIT	A	999	38 25,080	96 0	88	94	SLURRY SEAL	\$ 6,	6,800
	2			HILLTOP DR	U	1,168 48	8 56,064	4 92	86	93	SLURRY SEAL	\$ 14,539	623
			HILLTOP DR	COLUMBUS PL	_	125 3	36 4,500	93	88	94	SLURRY SEAL	\$ 1,	1,167
			N CDS	FAIRHAVE ST	R	246 3	33 8,118	3 93	88	94			2,105
			ITS AV	MCKNIGHT DR	U				87	93	SLURRY SEAL	\$ 3,	3,159
			DR	BONITA ST	U	685 2	29 19,865	5 92	87	93	SLURRY SEAL	\$ 5,	5,152
				MAIN ST	C	1,643 3		0 93	87	93	SLURRY SEAL	\$ 12,782	182
			1	HARDY DR	υ	716 24	4 17,184	4 88	84	91	SLURRY SEAL	\$ 4,	4,456
				WASHINGTON ST	U	1,046 32	2 33,472		85	92	SLURRY SEAL	* 8	8,680
Г	<u> </u>		SAN MIGUEL AV	TRACY ST	_		24 5,712		88	94		\$ 1,	1,481
Т	ш		TRACY ST	TWEED ST	œ		8 7,168		84	91	SLURRY SEAL	\$ 1,	1,859
				BRYAN CT	œ	307 29	8,903	89	85	91	SLURRY SEAL	\$ 2,	2,309
Т			LA CORTA ST	SAN ALTOS PL	R	763 3	38 28,994	4 93	88	94	SLURRY SEAL	* 1'	7,519
				MEADOW LN	В	767 34	4 26,078	8 85	81	68	SLURRY SEAL	\$ 6.	6,763
$\neg$			N CDS	ELKHORN ST	œ	205 30	0 6,150	99	70	79	SLURRY SEAL	\$ 1,	1,595
$\neg$			BLOSSOM HILL DR	ILDICA ST	œ	148 34		66 3	88	94	SLURRY SEAL	\$ 1,	1,305
T			ILDICA ST	SECDS	R	538 30	0 16,140	0 88	84	91	SLURRY SEAL	S	4,186
$\neg$			NEW JERSEY AV	E CDS	ж	275 34	4 9,350	66 0	88	94	SLURRY SEAL	\$ 2,	2,425
$\neg$			BROADWAY	PACIFIC AV	R	297 28	8 8,316	5 93	88	94	SLURRY SEAL	\$ 2,	2,157
			AV	DAYTONA ST	α		Н	Ц	72	81	SLURRY SEAL	1 2,	2,199
	-RONTAGE			E END	æ	720 28	8 20,160		87	93		\$ 5,	5,385
2021 BRUNEI COURT		0100 W	W CDS	NEW JERSEY AV	œ	221 3		94	87	93	SLURRY SEAL	1,	1,771

City of Lemon Grove 2018 PMP Update 20,500

MILL(1.5")+HMA(2")+DIGOUTS

SLURRY SEAL SLURRY SEAL SLURRY SEAL SLURRY SEAL SLURRY SEAL SLURRY SEAL SLURRY SEAL

WASHINGTON ST

E CDS

SAN PASQUAL ST

EL PRADO AVENUE

HARRIS STREET

2021 2021

GLEBE ROAD

ILDICA STREET

DARRYL STREET

2021 2021 2021 2021

DREXEL COURT

DREXEL DR

**CEMPF ST** 

SAN MIGUEL AV

BROADWAY

**ELKHORN ST** 

MT VERNON ST

PACIFIC AV

CAMINO DE LAS PALMAS

**DENNIS LN** 

WASHINGTON ST

LANSING DR

CANTON DR LESTER AV

0200NB 1000NB

LEMON GROVE AVENUE LEMON GROVE AVENUE LEMON GROVE AVENUE

2021

2021 2021

JEFFERSON STREET

KOE STREET

JADAM WAY

2021 2021

S CDS

END OF PUBLIC

WEED ST

CORONA STREET

2021

DAIN COURT

2021

CHATEAU WAY

CANTON DRIVE

2021 2021

N CDS

N CDS

LANSING DR

BegLocation

WOODROW AV

0200 0100 0400 0100 0100 0300 0200 0200 0200 0100 0200 0100

SLURRY SEAL

94 93 100 63 95 63 92 94 94 100

93

PCI After

PCI Before 88 87 45 87 90 87 86 88 88 64 43 68 86 88 87 87 90 88 87 88 45 86 4

7,674 2,697

1,217

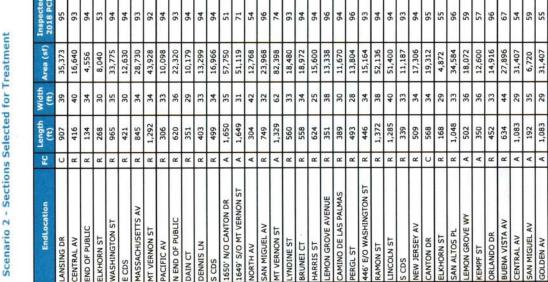
5,962 3,552 4,532 121,338

SLURRY SEAL

93

94

89



SAN MIGUEL AV

NORTH AV

MT VERNON ST

0800SB

MT VERNON ST

LYNDINE ST

CHATSWOOD DR SAN MIGUEL AV

0100

0500

MASSACHUSETTS AVENUE

MAIN STREET

2021 2021 2021 2021 2021 2021

WEED ST

0090

**NEW JERSEY AVENUE** 

MAZER STREET

2021

NORTH AVENUE NORTH AVENUE

PALM STREET

VISTA AV OLIVE ST

0200 0090 0200 0200 0200

BURNELL AV

0200

BRUNEI CT HARRIS ST

195,584

HMA(2")+DIGOUTS

SLURRY SEAL SLURRY SEAL

SLURRY SEAL SLURRY SEAL SLURRY SEAL SLURRY SEAL SLURRY SEAL SLURRY SEAL SLURRY SEAL SLURRY SEAL SLURRY SEAL SLURRY SEAL

87

44,181

MILL(2")+HMA(2") OL+DIGOUTS

SLURRY SEAL

100

87

100 93 94 63 6 95 94 63 94 100

HMA(2")+DIGOUTS

199,832

MILL(2")+HMA(2") OL+DIGOUTS

4

SLURRY SEAL

5,068 3,563 3,117 4,050 13,926 2,988 4,623 12,795

3,687

93

87

93

87

4,936

## www.ncenet.com

222,080

MILL(2")+HMA(2") OL+DIGOUTS
MILL(2")+HMA(2") OL+DIGOUTS

100 78

45 69

25,194

663

ď

36 38

CENTRAL AV BROADWAY

BROADWAY

CHURCH ST

PACIFIC AV

0400

OLIVE STREET

2022

0200NB

SLURRY SEAL

SLURRY SEAL

9,515

4,104

111,938 23,951

MILL(2")+HMA(2") OL+DIGOUTS MILL(2")+HMA(2") OL+DIGOUTS MILL(2")+HMA(2") OL+DIGOUTS

100 100 100

> 48 46

> > 10,148

43

236 670

**BUENA VISTA AV** 

NEW JERSEY AV

CYPRESS AV CENTRAL AV GOLDEN AV

> 0500NB 0700NB

0400SB

LEMON GROVE AVENUE LEMON GROVE AVENUE LEMON GROVE AVENUE

LEMON GROVE AVENUE

2022

GOLDEN AV

NORTH AV

0100

PACIFIC AV PACIFIC AV

MASSACHUSETTS AVENUE MASSACHUSETTS AVENUE

2022

MAIN STREET

2022

2022

TANGELOS PL

0100 0100

BROADWAY AVENUE CUYAMACA AVENUE

GROVE ST

0900EB

ORLANDO DR CENTRAL AV

KEMPF ST

SWEETWATER RD

0300WB

TANGELOS PL BLOSSOM LN

N CDS

0100

0060 0100

WASHINGTON STREET

2021

ALAN COURT AVALON WAY

2022

BROADWAY

2022 2022 2022 2022

BROADWAY

TWEED STREET SCHOOL LANE

SVEA COURT

2021

2021

SAN MIGUEL AV

GOLDEN AV BROADWAY

23,450

MILL(2")+HMA(2") OL+DIGOUTS

44,908

MILL(2")+HMA(2") OL+DIGOUTS

SLURRY SEAL

92

MILL(2")+HMA(2") OL+DIGOUTS

8 8

46 86 69 41 42 86

92

88

**NEW JERSEY AV** 

CORONA ST (W)

0100

LARWOOD RD

0100

GOLDEN AV

0100 0100

SAN ALTOS PLACE ROSEMARY LANE

ROY STREET

2021 2021 S CDS

LINCOLN ST

RAMON ST

PERGL ST

MASSACHUSETTS AV MASSACHUSETTS AV WASHINGTON ST

W CDS

SAN ALTOS PL

**ELKHORN ST** 

CANTON DR

MILL(1.5")+HMA(2")+DIGOUTS

SLURRY SEAL

## City of Lemon Grove 2018 PMP Update Scenario 2 - Sections Selected for Treatment

ojec eriod	RoadName	Section ID	BegLocation	EndLocation	FC Len	ngth Widtl	dth Area (si	f) Inspected	PCI Before Treatment	PCI After Treatment	Treatment	Treatn	ent Cost
220	OLIVE STREET	0090	CENTRAL AV	BURNELL AV	R 78		35 27,510	L	69	78	SLURRY SEAL	*	7,569
022	SAN PASQUAL STREET	0200	SAN PASQUAL CT	MAIN ST	R 7.	746 26	26 19,396	51	40	100	MILL(1.5")+HMA(2")+DIGOUTS	*	50,938
022	TANGELOS PLACE	0100	EVELYN ST	BROADWAY AV	R 1,2	1,215 33	3 40,095	96	86	92	SLURRY SEAL	\$	11,031
022	VALENCIA COURT	0100	N CDS	ORLANDO DR	R 36	368 3:	33 12,144	96	86	92	SLURRY SEAL	45	3,341
												\$ 3,	3,196,186

Year		Budget	Preventive Maintenance
2018/19	\$	476,000	20%
2019/20	*	532,000	20%
2020/21	\$	682,000	30%
2021/22	*	732,000	20%
2022/23	*	782,000	2%

6 of 6



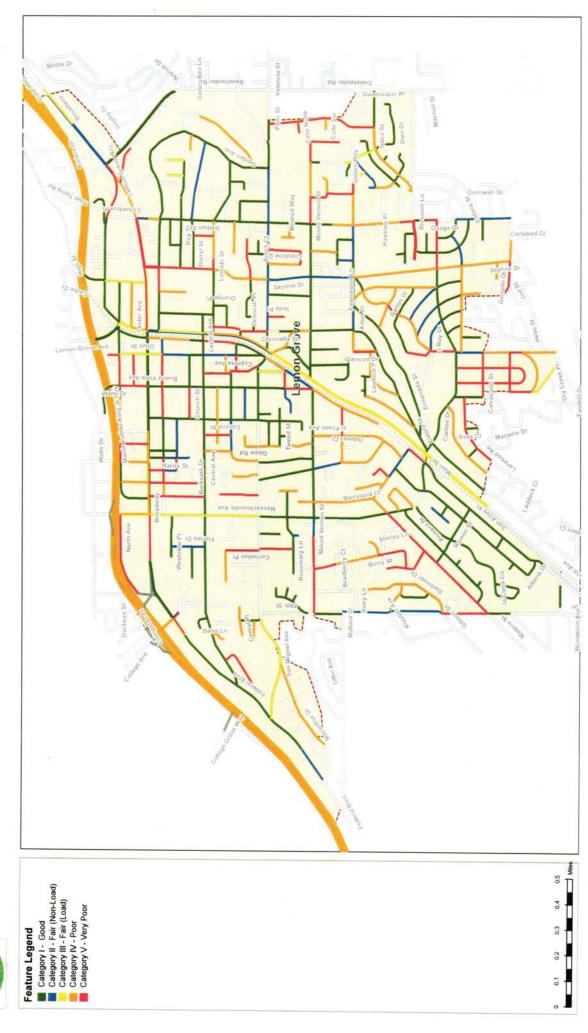
## **Appendix G**

## **GIS Maps**

- I. Current Network Condition (2018)
- II. Projected Network Condition (2022/23)
  Scenario 1-4



# **Current PCI Condition**



# Scenario 1 City's Funding - 2022/23 Project Period Category I - Good Category II - Fair (Non-Load) Category III - Fair (Load) Category IV - Poor Category V - Very Poor Feature Legend

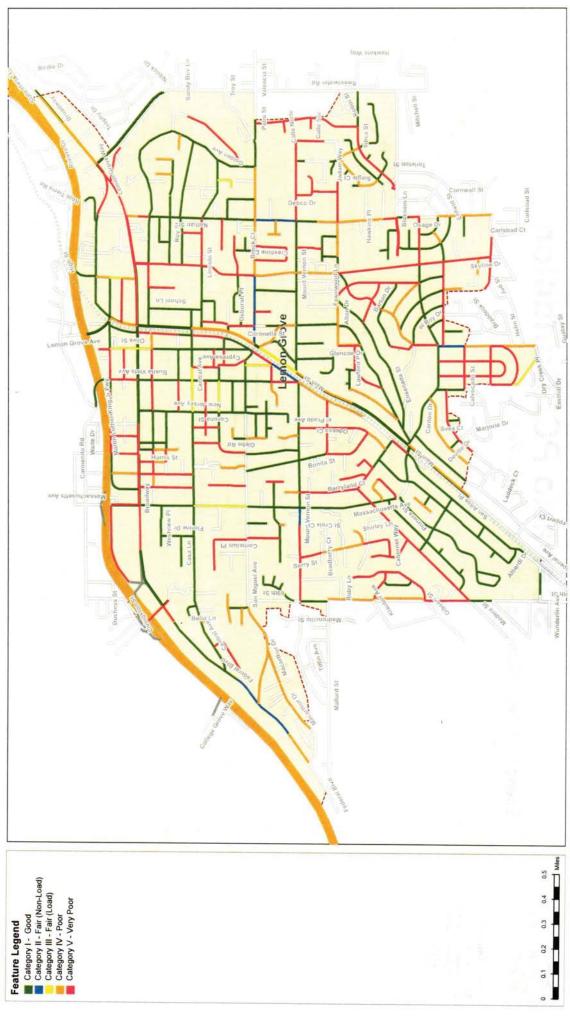


**Scenario PCI Condition** 



# **Scenario PCI Condition**

Scenario 2 City's Funding w/SB1 - 2022/23 Project Period



# Scenario 3 Maintain PCI at 60 - 2022/23 Project Period Category I - Good Category II - Fair (Non-Load) Category III - Fair (Load) Category V - Poor Category V - Very Poor Feature Legend

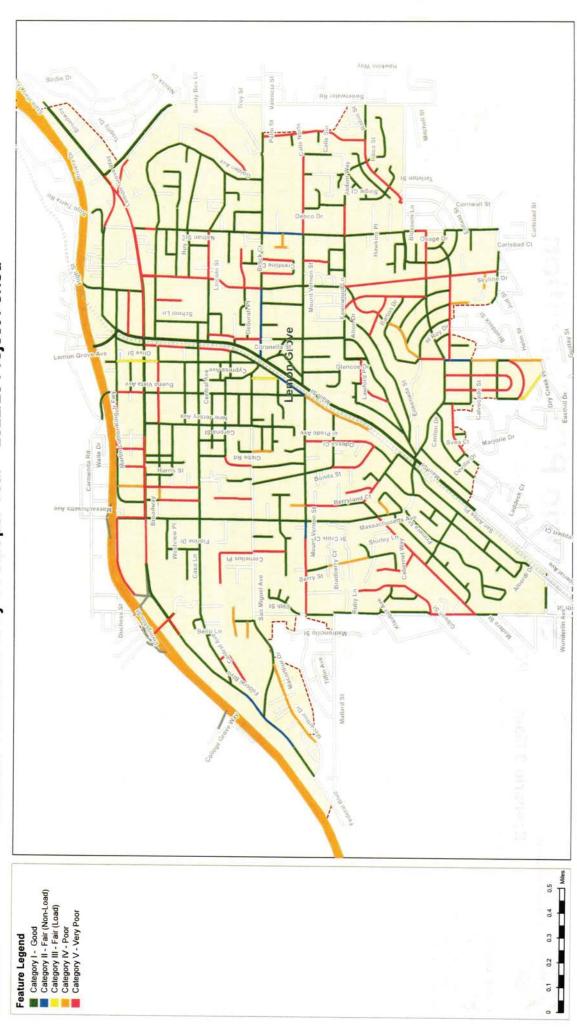


**Scenario PCI Condition** 



# **Target-Driven Scenario PCI Condition**

Scenario 4 Increase PCI by 1 Point per Year - 2022/23 Project Period







Ernest J. Dronenburg Jr. San Diego County Assessor/Recorder/County Clerk





## Ernest "Ernie" Dronenburg, Jr.

San Diego County Assessor - Recorder - Clerk

- Crawford High School & San Diego State University Alum
- ▶ Veteran United State Coast Guard
- » Former State Board of Equalization Chairman (5 Years)
- ▶ Implemented Proposition 13 Regulations
- Authored "California Taxpayer Bill of Rights" legislation





## Assessor, Recorder, County Clerk

## 1. ASSESSOR

1. ASSCS3UM.
Appraise of all real & personal property in San Diego Count\
\$512.3 billion assessed value
993.821 Parcels
includes planes, boats, computers and penguins

- 2. RECORDER
  Verify, records, indexes, vital documents, and makes available to the public
  639,346 documents recorded a year
  300,000 certified vital records issued annually includes: Birth & Death Certificates, Deeds, and Liens
  75% of eligible documents E-Recorded

## 3. COUNTY CLERK / COMMISSIONER OF CIVIL MARRIAGES

Issues and maintains a record of Fictitious Business Names, marriage licenses, and perform civil marriages 26,451 licenses issued in 2017 13,747 ceremonies preformed Deputizes "Commissioner for the Day"



## Assessor, Recorder, County Clerk

- 5 Offices: San Diego, Chula Vista, El Cajon, Kearny Mesa, and San Marcos
- 400 + staff members
- \$70 million budget
- Department leads with diversity (one of most diverse departments at the County)



## ARCC TOP ACHIEVEMENTS Returned \$3,000,000+ annually to County general budget

- 98.2% Positive Customer Service Rating & 4 1/2 Stars on YELP
- Reopened two offices to the public with no additional staff
- 4. Extended office hours to 8 am 5 pm & opened a few Saturdays
- Implemented programs moving taxpayers from inline to online:
- Only California Assessor offering electronic signatures (homeowners exemption and change of address forms- 42,000 transactions annually)
- 7. Reduced copy fees from \$2 per page to \$2 first page & 5 cents
- 8. Cross-trained employees with Treasurer Office we all serve you!



## City of Lemon Grove Property Tax Update

- 2017-2018 Gross Assessed Value: \$2,121,942,193
- 2018-2019 Gross Assessed Value: \$2,232,209,000 (current projected)
- Assessed Value Growth:
- +5.20%
- Single Family Detached Home prices increased by 8.47% (December 2016 - December 2017)
- March 2018 Median Home Price was \$459,000 (Increase of \$8,000 from December 2017)



2



## Tax Tips for Wealth Building

- Proposition 13
  - Taxpayers' Constitutional guarantee with the government to lock in your property taxes at 1% of the market price and increase up to 2% of that amount annually.
- Proposition: 60 / 90
  - 55+ and on-time can move your primary residence to upgrade your lifestyle without your property taxes.
- **Proposition: 58** 
  - You can transfer your primary residence to your children at the same Proposition 13 agreed upon amount up to \$1 million in assessed

Questions? Call my office we have great customer service and experts to help you : 619-531-5507



## HOW CAN I SAVE MONEY TODAY?

- · Homeowners Exemption
- · Disabled Veterans' Exemption

## Questions?

Call my office we have great customer service and experts to help you : 619-531-5507



## Homeowners Exemption


HOMEOWNERS:

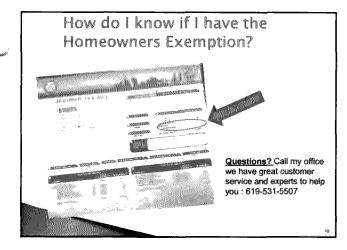
What could you do with \$70 dollars? O


How the Assessor's Homeownera' Exemption can save you movey

Questions? Call my office we have great customer service and experts to help 9-531-5507

- File Online www.SDARCC.com
- Fine one-time no annual requirement.
- California Constitution provides for the exemption
- \$7,000 (maximum) in assessed value reduction
- = \$70 tax savings
- Any property owned and occupied as the owner's principle residence. (so only one property)







San Diego County Assessor's Office is the lead County in California for Disabled Veterans' Exemptions.

7,178 100% Disabled Veterans More than 57 Counties Combined

CALSVET

## Who is eligible for the Disabled Veterans' exemption?

- > Veteran of the United States Military
- Must be rated 100% disabled as result of a service connected disability
- · Or compensated at 100% due to employability
- Jumarried surviving spouse of the disabled veteran



## Total Exemption Savings - 2018 Rates

- Property tax is 1% of assessed value
- Two levels of the exemption

## 1. Basic Exemption:

Assessed Value Reduction \$137,706

= Property tax reduction of \$1,377.06

## 2. Low-Income Exemption

(household income less than \$60,490)
Assessed Value Reduction \$202,060

= Property tax reduction of \$2,020.60



- File form BOE-261-G, Claim for Disabled Veterans' Property
  Tax Exemption Available on WWW-504RCC.com
- · Copy of the Veteran's DD214 stating honorable discharge
- Veterans Administration rating letter indicating 100% serviceconnected disability and effective date rating
- . Must be your principle place of residence
- \* Low-Income applicants must fill our a *gross income sheet sheuing income*



## San Diego County Leads the Way: We Changed the CA State Forms To Better Serve Qualified Veterans and Spouses

- San Diego led the way for the State of California to Change its Preliminary Change of Ownership Report (PCOR).
- Now it asks "Are you a disabled veteran or unmarried spouse of a disabled veteran who was compensated 100% by the Department of Veterans Affairs?"
- If you check yes we now reach out to help you file the Disabled Veterans' Exemption




## Thank You

- Please visit us at www. sdarcc. com. or any of our 5 locations:
  - · Downtown San Diego

  - · El Cajon San Marcos
  - · Chula Vista
  - · Kearny Mesa


Ernest J. Dronenburg, Jr. Assessor/Recorder/County Clerk 1600 Pacific Highway, Room 110 San Diego, CA 92101 (619) 531-5507 Ernest.Dronenburg@sdcounty.ca.gov






alfrEDU is the guide for navigating special needs education helping you navigate to Access and Leverage Families Rights' to EDUcation under IDEA and FAPE. alfrEDU helps you keep up to date with special education reminders, view maps and phone numbers for your local school district, and stay informed with a glossary of acronyms and terms!





oscER San Diego is your guide to navigating psychiatric crisis situations in San Diego, providing you clear content on what to do before, during and after a crisis for yourself or a loved one. Full of helpful resources such as clinic phone numbers and hours. With information on housing, food security and local legal resources.





oscER Jr is a companion app that brings the best in mental health technology and helps strengthen your community. It is the youth focused app of oscER, and it is built specifically to connect and understand the unique needs of adolescent mental health.



## **DOWNLOAD TODAY!**





ADDRESSES & HOURS



CRISIS NUMBERS & HOTLINES



SOOTHING SOUNDSCAPES



**Parents Empowering** Parents support group

## Parents Empowering Parents (PEP)

NAMI PEP is a new, open, FREE, monthly support group and educational coaching meeting for parents, caregivers and loved ones of children, youth, and TAY from age 18 up to 25 years of age. This peer-led meeting is based on standard support group guidelines and principles. One-hour of sharing is followed by an educational presentation by a subject matter expert with Lived Experience.

This support group is **FREE** to attend.

Limited Spaces. RSVP at: http://bit.lu/2017PEP



Find resources, learning tools, share, give feedback and develop support systems!

Every 3rd Wednesday of the month from 6-8 PM. Parents ONLY until further notice.

For questions please contact the Children, Youth & Family Liaison Team by phone/text at (858) 987-2980 or email at cyfliaison@namisd.org

## cyfliaison.namisandiego.org





Funded by the County of San Diego Health and Human Services Agency through the Mental Health Services Act.



## FAMILY SUPPORT PARTNER COACHING MEETING

Monthly Family Support Partner Coaching Meeting Facilitated by the CYF Liaison Hosted by NAMI San Diego

The Family Support Partner Coaching Meeting is a FREE monthly gathering which combines peer support and professional development for Family Support Partners (Peer Staff in the Children's System of Care), and parents who wish to become a Family Support Partner. The regular format of this meeting is an hour of a special topic for professional development followed by an hour of peer support and sharing. This meeting is FREE to attend.

## Every 4th Friday of the month

1:00 PM - 3:00 PM

5095 Murphy Canyon Road, Suite 320 San Diego, CA 92123

(858) 634-6580 / (858) 987-2980 CYFLIAISON@NAMISD.ORG

## Join us on these dates!

Jan 26, 2018

Feb 23, 2018

Mar 23, 2018

Apr 27, 2018

May 25, 2018

Jun 22, 2018





# San Diego

CHIDDEN, YOUTH & FAMILY LAISON

# D L S O L

Semiew long such density of system of the semiestration of the semiestra

© NAMI San Diego, 2018




# Children, Youth & Family Liaison

cyfliaison.namisandiego.org

CYFLiaison@namisd.org (858) 987-2980









Tolid until Trecognized Te why I made the life choices Lan Linda, I effert know 



at ne show you what it means to be a Family Support Partner

suddenly in a horrible car accident. My mom When I was 8 years old, my father died was left to raise 7 children on her own.

weed, and eventually At the age of 13, I began to use drugs to self medicate. I used alcohol, Crystal Meth.



At the age of 22, I had my first child. I was addicted



At the age of 30, I was arrested.

I went to jail. CWS became involved. My childrens were 6, 7 & 8 years old. Losing them was my lowest point.







to Crystal Meth.



I couldn't find a way

Within the next 2 years, I had two more children.

out of my addiction.









During my time in jail, I received the opportunity to change and the chance to keep my children, I knew I had to do something drastic. I grasped on to every meeting, every resource, and every program I could get my hands on.

Through this I learned how people can get county provided assistance. I began to help others the way I had been helped. During this time, I continued to help myself. It is my lived experience that makes me into the woman I am today; strong, confident and resilient.

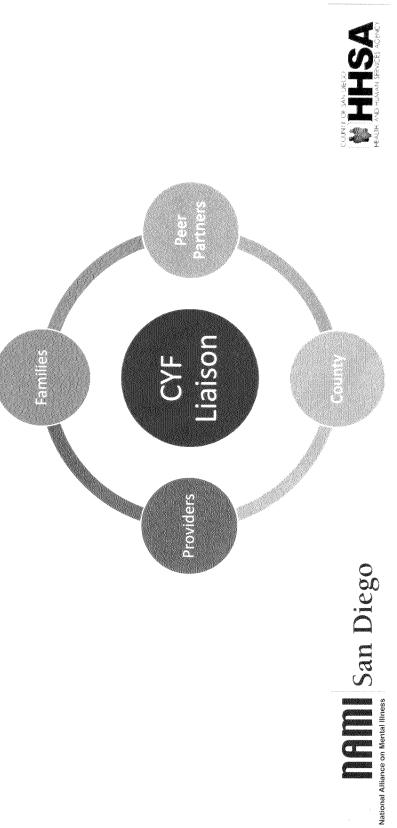




My name is Linda Ketterer and I am a Family Support Partner (FSP) with NAMI SD in the Children, Youth and Family Liaison program. For 24 years, I've been clean and sober and have been a magnet for resources and people who need them. I believe a FSP has a Master's Degree in life, learning how to navigate through the System of Care (SOC) and in turn, sharing with families in need.

What is a Family Support Partner? We are community resource specialists, strength seekers, hope finders and resiliency reminders!

# CYF Liaison: Engagement of Four Sectors Within the CSOC









### NAMI San Diego History www.namisd.org

- 1970 Parent support group
- 1979 National Organization
- 1-800-523-5933 • 1984 NAMI San Diego Helpline

£466964866966696888

 Largest of 950 + National NAMI Affiliates

### NAMI San Diego Mission

families by helping them find coping mechanisms for their daily struggle with brain disorders. Support people with mental illnesses and their


families, and the general public about mental illness with the goal of dispelling ignorance and stigma. Educate people who have mental illness, their


system of mental health services across the nation. **Advocate** for more research and an improved





### NAMI San Diego Programs **NAMI San Diego**

- ✓ oscER Organized Support Companion in an Emergency Situation
- Technology- alfrEDU, oscER Jr., Ask NAMI San Diego
- Friends in the Lobby
- NAMI Basics, Family To Family, Peer To Peer
- ✓ Peer Links
- ✓ In Our Own Voice
- Ending the SilenceNobel Works
- ✓ Side By Side
  - Next Steps
    - ✓ Helpline
- ✓ Children, Youth & Family Liaison









Your guide to navigating the behavioral health scene for youth in San Diego County

man San Diego

( OSCER)

Organized Support Companion in e Eriergency Silvation for Children. Youth and Lamilles.





Google Play

© NAMI San Diego, 2018







12:02 PM & T @ \$ 95% ...

Accessing & Leveraging Familia Rights to Education

MMI San Diego

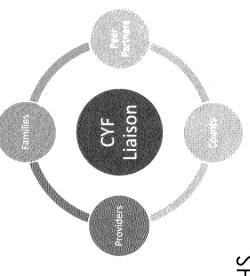


app.alfredu.org app.oscer.org app.oscerjr.org



## Children, Youth & Family Liaison

- MHSA Point of Contact for Issue Resolution
- Children, Youth, TAY, Parents/Caregivers Support
- Family Voice Town Hall Meetings
- Family Support Partner Coaching
- Provider Support/Trainings
- Working Together
   Principles of Family Youth Professional Partnerships
- Representing Community Voice & Values



#### CYF Liaison

### Parent Support and Education:

- Family Voice Town Hall Meetings
- Family & Youth Focus Group Facebook Live
- PEP- Parents Empowering Parents #OurVoicesMatter, Monthly Parent Support group
- NAMI Basics, 6 week class
- CYFL Newsletter
- Website, Blog Posts & Community Resources

- 1 in 5 children ages 13 18 have, or will have a serious mental <del>C</del> CSS
- 20% of youth ages 13 18 year olds live with a mental health
- drop out of school the highest dropout rate of any disability 37% of students with a mental health condition aged 14 +

70% of Youth in the Juvenile Justice System have a mental illness.

suicide had an underlying mental health 90% + of Youth who have died by condition.

with a mental health condition DO NOT RECEIVE TREATMENT. HALF of individuals aged 8 to 15

The average delay between intervention is 8 to 10 years. onset of symptoms and

### Resources

- NAMI SD Helpline 1-800-523-5933 or 1-619-543-1434
- http://www.sandiegocounty.gov/hhsa/programs/bhs/mental\_healt Children, Youth & Family System of Care h services children/index.html
- Call/Text: (858) 987-2980 CYFLiaison@namisd.org Children's System of Care Issue Resolution
- Provider Resource Manual (CYFBHS)
   http://bit.ly/ProviderResourceManual

